

ve utility mechanized within 10 feet of 11 even if you plan ng where underground e digging will help nd/or expense.

ssion-

Protection Center before free of charge. Call at least 48 ore than 10 working days, excludand legal olidays, before starting alling 811 starts the proerground utility lines marked. eatest cause of accidents real gas pipelines is digging by third vators. Third Party refers to those oththe pipeline operator. Please report any cted signs of damage pipeline. If you ke a natural gas p ease immediately notify us even if t e seems to be minor, such as a scr

> ervone. Please watch for where natural gas pipelines

> > YOUR DIC

7411 or

d Hazardous Ma Safety Administration sion's pr Com is rated one of the top five in the nation and serves as a ns to excavate derground utilities model for other states to folare located to call 8-1-1 below in reducing damages to fore they dig. The process is underground utilities. imple and can prevent major Using these progra

by calling

April is Nati The Georgia Pub

damage that can endanger

and inconvenience our com-

munities and cause economic

disruption. Damage from ex-

cavation activities to gas and

water pipelines, along with

sewer systems and buried distribution power lines, re-

mains a leading cause of util-

ity incidents resulting in

Stan Wise said, "Calling 8-1-

1 is the best way to prevent

damage to our underground

utilities. Everyone loses when underground utilities

are damaged. We are pleased

to work together with Geor-

gia 811, our federal partners,

of Regulatory Utility Com-missioners (NARUC) to pre-

vent damages from occurring

to the state's underground

utility facilities. Our common goals are to prevent the dis-

ruption of utility services and personal injuries that result

from accidents which dam-

age underground facilities. The Georgia Public Serv ice Commission is char with the enforcement state's undergro lamage prev

nd the National Association

Chairman

death or injury. Commission

Governor Nath mind all Ge

> Commission provides train ing and education for exca tors and utilities in a avoid accidents cause expe closely with orks Georgia 811, Inc. which accepts calls from the national federally mandated "Call before You Dig" Number 8-1-1. This "one call" system is free to contractors and excavator as well as homeowners a helps all excavators with the law.

Commissi "Bubba" McDonald said, "I want to remind anyone who excavates to call before you dig by placing a call to 8-1-1. It's free and it's the law. A simple phone call can prevent the disruptions and econ losses that can occu underground utili damaged." Com

Everett

MEDIA SCRAPBOOK

table of

contents

DIRECTORIES 6 7 Georgia EMC Georgia Rural Water Association 8 Georgia Utility Coordinating Council 9 Georgia Utility Contractors Association 10 Greater Atlanta Home Builders Association 11 12 Plumbing Heating– Cooling Contractors Assoc. MAGAZINES 13 American Locator 14 Construction Monthly– Atlanta 15 Damage Prevention Professional 16-22 Estadio Sports.com 23 24-27 Georgia Cities 28-29 Georgia Contractor Georgia Farm Bureau 30-32 Georgia Forestry 33 34-35 Georgia Gardening Georgia Magazine 36 The Georgia Operator 37-39 40 **GUCA Underground Connection** 41 GUCA-Contractor of Georgia 42-43 Water Stewards **NEWSPAPERS** 44 Augusta Chronicle 45-46 **Banks County News** 47 Cherokee Tribune 48 49 Cordele Dispatch Daily Citizen- Dalton 50-51 Daily Tribune- Cartersville 52 The Eatonton Messenger 53 54-55 Franklin County Citizen Leader



table of contents



Lincoln Journal	57
The Tifton Gazette	58
EVENTS	59
811 Day Events	60
Augusta Green Jackets/GA811 Fireworks Night- 4/20, 2019	61
Braves Game Sponsorship– 4/4/2019	62
Digger Dog– Postcard Distribution	63
Digger Dog- School Shows	64
Digger Dog- Community Events	65
Georgia 811 5k– September 14, 2019	66
Mark Stowe– The Direction TV	67-69
Merrick McClure– Small Water Angler	70-71
Rose Parade– Jan. 1, 2018	72
St. Patricks Day– Savannah– March 17	73
RADIO & TELEVISION	74
John Clark's 'Georgia Focus' Public Affairs Program—Cliff	
Meidl media tour– April 2019– 175 affiliates	75-76
Regional Mexican Station 'La Raza' - April 1-30, 2019	77-78
Radio & TV Programming 4 Quarters – Georgia Association	
of Broadcasters-Breakdown monthly	79-96
Radio & TV Programming– WSB-95.5 FM/AM 750–March	
25-30, 2019	97
Radio & TV Programming– The River 97.1 March 25-30,	
2019	98
11 Alive (NBC Affiliate) - August 9, 2019	99
WALB10– Albany, GA—April 25, 2019	100-101
WFXG– Augusta, GA– August 11, 2019	102
WTVM– Columbus, GA– August 2, 2019	103
Cliff Meidl Media Tour– April 2019	104
Southern Company News Briefing—August 12, 2019	105

table of

contents



TRAINING & MEETING PARTICIPATION	106
DOT Quarterly Meetings	107
EDEN Training Classes	108
GUFPA Training	109
Member Visits and Pipeline Safety Meetings	110
Tradeshow/Association Participation	111
Utility Coordinating Committee Participation	112
SOCIAL MEDIA	113
Build Expo Website	114
Cherokee County Fire & Emergency Services	115
City of Winder Social Media Posts Aug 11-13, 2019	116
Colonial Pipeline Facebook Tag to GA811	117
Year of Giveaways– Facebook and Instagram Statistics	118
OTHER	119
811 Material Distribution	120
Billboard Distribution	121-122
City of Sugar Hill Newsletter and Inserts	123-125
Georgia 811 Geofencing (Home Depot & Lowes)	126
Governor Brian Kemp Proclaims April as Safe Digging	
Month	127
ENewsletter– Build Expo	128
ENewsletter– GHCA (Ga. Hispanic Construction Assoc.)	129-131
ENewsletter-Georgia Utilities Contractors Association	132
ENewsletter– HB Next	133
ENewsletter– P4	134
ENewsletter– State by State Gardening Magazine-July	135
GABCON Sponsorship	136
P4 Golf Tournament– August	137
Tennis Sponsorship— Valdosta— 2019 USTA Georgia	
Mixed Doubles State Championships—August 2019	138

table of

contents



OTHER CONTINUED

Atlanta Gas Light—Mass Mailing to Excavators (2 pg.	
letter)	139-140
Georgia Power Media Release August 9, 2019	141
Metro Atlanta CEO	142-144
Mass Mailing for PHMSA Requirement/Sent by Georgia	
811 to Members	145-146
Proclamations	147





by callin April is Nati

The Georgia Pub

ce Cor

ssionve utility mechanized within 10 feet of 11 even if you plan g where underground e digging will help d/or expense.

Protection Center before free of charge, Call at least 48 ore than 10 working days, excludand legal olidays, before starting 811 starts the proGovernor Nat nd all G Nati ines ar ns to excavate where underground utilities are located to call 8-1-1 before they dig. The process is simple and can prevent major damage that can endanger and inconvenience our comnunities and cause economic disruption. Damage from excavation activities to gas and water pipelines, along with ewer systems and buried ribution pow er lin

with the nd Hazardous Ma Safety Administration he Commission's program is rated one of the top five in the nation and serves as a model for other states to follow in reducing damages to underground utilities. tered

Using these program Commission provides train ing and education for exc tors and utilities in a avoid accidents ic ext

vators. Third Party refers to those oththe pipeline operator. Please report any cted signs of damag pipeline. If you ke a natural gas pi ease immediately notify us even if t e seems to be minor, such as a scr

> ervone. Please watch for where natural gas pipelines

> > 7411 or

YOUR DI age underground facilities.

damage preve

is the best way to prevent damage to our underground utilities. Everyone loses when underground utilities are damaged. We are pleased to work together with Geor-gia 811, our federal partners, and the National Association of Regulatory Utility Com-missioners (NARUC) to prevent damages from occurring to the state's underground utility facilities. Our common goals are to prevent the disruption of utility services and personal injuries that result Everett from accidents which dam-

The Georgia Public Serv ice Commission is char with the enforcement state's undergro


as well as home helps all excavator

with the law Commis "Bubba" McDonald said, want to remind anyone who excavates to call before you dig by placing a call to 8-1-1 It's free and it's the law. A simple phone call can preven the disruptions and econ losses that can occur underground utili damaged." Comm

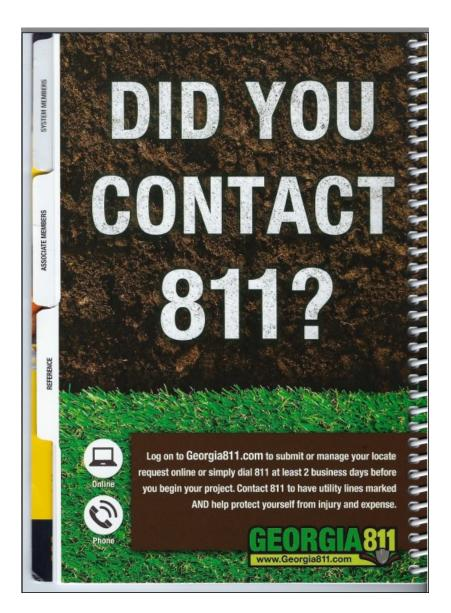
Georgia EMC –2019



2019 Directory of Georgia's Electric Membership Cooperatives Pg. 144 Circulation: 3000




Georgia Rural Water Association –2019



2019 Georgia's Rural Water Association Directory Pg. 68



Georgia Utility Coordinating Council –2019



Circulation: 1700 PG: 22,62,63,64,65

Georgia Utility Contractors Association 2019-2020



INDUSTRY REFERENCE

 UTILITIES PROTECTION CENTER DBA GEORGIA 811

 Megan Wade

 President/CED

 3400 Summit Ridge Parkway

 Duluth, GA 30096-5390

 Metro Atlanta:

 (770) 623-4332

 Toll Free:
 (800) 282-7411 or 811

 Website:
 www.ga811.com

 Email:
 mwade@ma811.com

GEORG

Holly Files, Liason Director, Phone: (404) 538-6648 Email: hfiles@ga811.com

Region 1 & 2 Becky Kinsey, Liaison Manager Phone: (404) 375-6209 Email: bkinsey@ga811.com

Region 3 & 4 O' Tania Jenkins, Liaison Manager Phone: (678) 218-8522 Email: ojenkins@ga811.com

Region 2 & 5 Rick Routh, Liaison Manager Phonie: (770) 476-6039 Email: rrouth@ga811.com

Region 3 & 6 Terry McLaurin, Liaison Manager Phone: (770) 476-6023 Email: tmclaurin@ga811.com

Region 7 Michael Bell, Liaison Manager Phone: (404) 286-1886 Email: mbell@ga811.com



Georgia Utility Contractors Association 2019-2020 Membership Directory Circulation: 800 Pgs: 65,101,112



Greater Atlanta Home Builders Association 2019



Buidlers Association 2019 Membership Directory Circulation: 2100 Pg.: Inside Back Cover

Plumbing-Heating-Cooling Contractors (PHCC) of Georgia 2019



Ferguson Enterprises Joe Anderson 11600 Wills Road Alpharetta, GA 30009 770-442-1800 jonny@gohrp.com ioe.anderson@ferguson.com

FieldEdge

Wendi Hiller 44 Barkley Circle Fort Myers, FL 33907 888-907-2553 whiller@fieldedge.com www.fieldedge.com

Floodmasters Mitch Turner 450 S. Cemetery Street Norcross, GA 30071 678-682-9750 mitch@floodmasters-ga.com www.floodmastersllc.com

Georgia 811 Fiona Bowen 3400 Summit Ridge Parkway Duluth, GA 30096 404-444-3606 fbowen@ga811.com www.georgia811.com

Georgia Power Mary Alice Caldwell 426 Spring St. SE Gainsville, GA 30501 404-506-3228 mcaldwell@southernco.com www.southerncompany.com

Harry Warren of Georgia Atlanta, GA 30360 404-425-3593 mikemcleod@harrywarren.com garybryant@mckeenix.com www.harrywarren.com

Hodes Co

Steven Flamm PO Box 410107 Kansas City, MO 64141 770-441-7288 steveflamm@hodesco.com www.hodesco.com

HR Partners Jonny Rockwell 3105 Medlock Bridge Bd Norcross, GA 30071 770-248-0401

James M. Pleasants Co. Craig Carroll 3560 Engineering Drive Norcross, GA 30092 404-353-8636 craigc@impco.com www.jmpco.com

www.gohrp.com

Leasing Associates Mark Conroy 150 Pullman Trail Roswell, GA 30075 470-219-5625 markc@laifleet.com www.laifleet.com

Loganville Ford Ken Yeager 3460 Highway 78 Loganville, GA 30052 678-898-5654 kyeager@loganvilleford.com www.loganvilleford.com

Lubrizol Paul C. Winstead 37 Weather View Trail SE Cartersville, GA 30121 404-894-0136 paul.winstead@lubrizol.com www.lubrizol.com

McKee-Nix and Associates Mike McLeod Gary Bryant 2861-B Bankers Industrial Dr. 1844 Tucker Industrial Road Tucker, GA 30084 770-934-8061 www.mckeenix.com

> Michael Willis 2799 Piedmont Road NE Atlanta, GA 30305 404-846-3500 mwillis@ mercedesofbuckhead.com

buckhead.mercedesdealer.com

51

Milwaukee Electric Tool Corp

Hunter Gauntlett 2230 Rosemoore Walk Marietta, GA 30062 262-395-0861 hunter.gauntlett@ milwaukeetool.com www.milwaukeetool.com

Mingledorff's Curtis Norton

1060 Triad Court Marietta, GA 30062 678-458-1434 c.norton@mingledorffs.com www.mingledorffs.com

Mobile Fleet Solutions, Inc. Tommy Edge 225 -B Forrest Ave Gainesville, GA 30501 770-536-5555 tommy@mobilefleetsolutions. com mobilefleetsolutions.com

North Fulton Metals Mike Sateika 11460 N Fulton Industrial Blvd Alpharetta,, GA 30009 678-200-8645 sateikam@northfultonmetals. com www.northfultonmetals.com

Odum Sales Sharon Boggess P.O. Box 1125 Americus, GA 31709 404-606-6520 sharonboggess@gmail.com www.odumsales.biz

PDI Coley Herrin P.O. Box 1167 Lawrenceville, GA 30046 770-963-9231 Mercedes Benz of Buckhead cherrin@plumbingdistributors. com www.relyonpdi.com

2019 PHCC of Georgia **Members Industry Directory** Page 51 Circulation: 1000



PLUMBING-HEATING-COOLING CONTRACTORS ASSOCIATION **OF GEORGIA** Best People. Best Practices™



201

by calling April is Natio

The Georgia Public

ssion-

ve utility mechanized within 10 feet of 11 even if you plan where underground e digging will help d/or expense. Protection Center before free of charge, Call at least 48 ore than 10 working days, excludand legal olidays, before starting 811 starts the ina pro

vators. Third Party refers to those the pipeline operator. Please report any cted signs of damage pipeline. If you ke a natural gas p ease immediately notify us even if t e seems to be minor, such as a scr

gas

eryone. Please watch for where natural gas pipelines

YOUR DI

7411 or

Go mind all Ge spine one who plans to excavate where underground utilities are located to call 8-1-1 before they dig. The process is simple and can prevent major damage that can endanger and inconvenience our communities and cause economic disruption. Damage from excavation activities to gas and water pipelines, along with wer systems and b

l is the best way to prevent

damage to our underground Everyone

when underground utilities are damaged. We are pleased

to work together with Geor-

gia 811, our federal partners,

and the National Association

of Regulatory Utility Com-missioners (NARUC) to pre-

vent damages from occurring

to the state's underground utility facilities. Our common

goals are to prevent the dis-

ruption of utility services and

personal injuries that result

from accidents which dam-

age underground facilities." The Georgia Public Serv ice Commission is char with the enforcement state's undergrou age prev

utilities.

Commis cause exp

loses

nt with the d Hazardous Ma-Safety Administration. The Commission's program is rated one of the top five in the nation and serves as a model for other states to follow in reducing damages to underground utilities.

Using these program sion provides train ing and education for exca tors and utilities in avoid accidents

as well as hon helps all excavators

with the law. Com "Bubba" McDor Id said, "I want to remind anyone who excavates to call before yo dig by placing a call to 8-1-1. It's free and it's the law. A simple phone call can prevent the disruptions and eco losses that can occur underground utili damaged. Comn

Everett

PIEAS

AMERICAN LOCATOR MAGAZINE

"Few people actually

know what Ms. Campbell

did to protect utility infra-

structure while advocating

that excavators have to

produce to survive."

A Safe Digging Tribute by C. Allen Scott

A Letter to the Editor

n 1992, the highway contractors of the State of Georgia and the telecommunications industry were not getting along. That's a mild description of a major conflict. Highway contractors were accusing the telecommunications industry of flippantly impeding critical highway construction projects. The telecommunications industry was retorting that highway contractors were showing blatant disregard for the heavy copper cables that connected Georgians to Georgians, and Georgians to the rest of the world. Optical fiber cables, present but in their infancy, were falling prey to bull-

dozers and backhoes as well. The conflict reached a fever pitch, and the Georgia Department of Transportation Intervened. A meeting was called in Macon, the geographic center of Georgia, where representatives from the warring factions were forced to sit down, look each other in the eye, and say the same things face to face that were being said behind the back. My employer, C. W. Matthews Contracting Company, Inc., appointed me to represent our industry.

By 10:00 am, Ms. Campbell had taken the floor at the meeting and spoken enough to instill confidence in me in her wisdom and experience. She represented neither industry. She represented the voice of reason. She argued that neither the highway contracting industry nor the telecommunications industry could survive without access to the public rights-of-way. If we wanted to thrive financially, we had to try and coordinate our operations. The masculine pride that filled the room was reluctant to concede it, but eventually we had to. The lone woman in the room was right.

She was the first person that I ever heard put the two words damage and prevention together. She was passionate about it, and I found her passion to be contagious. She was Claudette Campbell—the young woman that left a lucrative career with Southern Bell (now AT&T-Distribution) to start the Georgia One Call Center. She left Southern Bell in 1980 and never looked back.

Thanks to Claudette:

 The State of Georgia now has one of the better laws in the nation to define, encourage, and enforce damage prevention-the Georgia Utility Facilities Protection Act (GUFPA).

2. Georgia 811 is now truly a one call center. When I first started in utility coordination, the first challenge of a new project was discovering all of the peculiar rules and regulations for the marking of facilities. "To each his own" was the mantra of facility marking in Georgia until Claudette Campbell led the charge to rewrite the faulty legislation that preceded GUFPA. Now, with few exceptions, Georgia is truly a one-call state.

Claudette Ca

3. Diverse industries now work together towards damage prevention and daily production. Ms. Campbell knew that building roads while maintaining utility infrastructures is hard enough when differing industries work together; it is even more so when the differing industries are spitting at each other. She did more to bring us together than anyone I have known in my 42 year career.

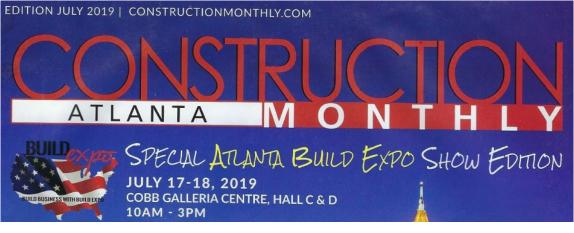
If you do the math, 1980 is as good as forty years ago. Forty years is basically the span of a career, and technically, Ms. Campbell's career ended this past April 1 when she stepped down as CEO of Georgia 811 and turned her underappreciated work of damage prevention over to the next generation. I say underappreciated, because Ms. Campbell was not one to 'toot her own horn." She was always one to work behind the scenes and deflect the accolades that came her way to her colleagues. Few people attually know what Ms. Campbell did to protect the utility infrastructure while advocating that excavators have to produce to survive.

I happen to be one of the privileged few excavators, and I would be remiss if I did not call attention to the fact that in 2019, Georgia is a safe place to build highways because of Claudette Campbell. Ms. Campbell might not report for work on April 2, 2019, but for anyone who ever worked a day of utility coordination in Georgia, she will always be remembered as The Champion of Damage Prevention. Allens@cwmatthews.com.



American Locator Magazine May 2019 Circulation: 10,000

Construction Monthly–Atlanta



All Seminars at the Build Expo are FREE to attend!



TERRY MCLAURIN

Room 107



ALIDEL MARKA

Damage Prevention- Digging Requirements in Georgia WEDNESDAY & THURSDAY :: 9:30AM - 10:30AM Target Audience: anyone Digging below grade in Georgia

The Georgia Dig law requires you contact 811 before Digging. This presentation discusses the 811 dig ticket process, types of dig tickets. Positive Response, the tolerance zone, what to do when a damage occurs and basic dig law information for anyone digging below grade required by the Georgia Dig Law.

Atlanta Build Expo Show Edition– July 2019 Circulation: 5000 Digital: 30,000





"This was my first time attending the CGA 811 Excavation Safety Conference & Expo, and I was extremely impressed by the variety of speakers and perspectives in the sessions. It was great to hear from operators, vendors, industry experts, and regulators. They shared so much valuable content and I heard a lot of new ideas that I could take back and put to use at my company right away. I was also happy to make so many great connections with others in the industry. **Building these relationships is so** important to sharing best practices and helping my company and the industry as a whole continue to make progress in damage prevention."

Content was "Excellent" or "Vary Good". " We were privileged to work with industry experts at the Utility Engineering and Surveying Institute (UESI) and Geospatial Infor-mation and Technology Association (UESI) and Geospatial Infor-national reacks focused on innovative technology and engineering. Delegates had the opportunity to same Professional Development doors (PDH5s) and GISCI CORE's. The efficial opening of the Conference was commentated with a recemonial ribbon cutting sponsored by Bhano Making and Prote-tion Systems, and featured industry colds: Cliff Meidl and JJ Har-rison, followed/by a night of networking at the Tuesday evening Wel-cume Reception.

come Reception

With over 115 exhibitors showcasing their products and services With over 115 exhibitors showcasing their products and services, the Tampa Convention Center was jumping with activity this yeard Efforts to build and sustain continuous exhibit hall traffic and cre-ate a central hub for the damage prevention community successfully paid off. The USIC Damage Prevention Thearer archored the exhibit hall, and two Learning Lats were added to each corner of the expo floor for eductionian and presonancito purposes. The new Locare & Damage Prevention Technology Forums, presented by exhibitors, affored attendees a snapshot of new dam-ge prevention products released within the last year. The forums were designed to halp delegates understand the newest cutting-

Rick Routh Georgia 811 Liaison 2nd picture manning the CGA booth

Locate Special Issues 2019 pg. 22 Circulation: 30,000 / 40,000 + digital





Claudette Campbell

The "Godmother" of Damage

• STAFF REPORT

The name Claudette Campbell is as synonymous with Southern Belle as it is Damage Prevention. Dubbed the "Godmother of Damage Prevention" by Don Heyer, PR Manager with USA North. Claudette lives and breathes damage prevention. Claudette is a woman who walks the walk. Kathy Fournier, Emeritus CEO, Miss Dig, said, "She lives with one philosophy and everyone around her knows her beliefs."

Ask anyone in the industry and it seems they've known Claudette for as long as they have been involved. Most people met her through groups that have evolved over the years but continue today. Have you heard of the SOCS (Southeastern One Call Systems) Group? How about UPC before it became Georgia 811? Or, National Dig Safely Team before it was Common Ground Alliance? Maybe NJUNS, the National Joint Utilities Notification Sysgen, a project for overhead utilities which



is still operating today? Claudette, at one time or another, has been involved with all of them, earning her recognition as an "early national damage prevention innovator."

If you've met her, you've learned to never underestimate her. Described as irrepressible by Stephen Rieben, Senior Vice President One Call Operations with PelicanCorp, "... she has never been one to keep her opinions to herself and once she's got it in her mind that something needed to be done or, more often, done differently, look out! All you could do is stand back and get out of her way. She might have employed the mannerisms of a Southern Belle to persuade and promote her objectives but her focus and determination ensured that, one way or another, she would win out!"

With a passion to educate, Claudette realized early she needed to promote damage prevention and safe excavation through any format she could find."

10 SPRING 2019 1 dp-pro.com

her, she would win out?" Described as a "One Call Pioneer" by Bill Boswell, General Counsel, Claudette is a traiblazer and one of the longest-serving icoos in the industry. This brief list of accomplishments is a testament to her drive and determination: - Creating Southeastern One Call Systems

• Dig Safely Campaign

Best Practices

Attaining a 3-digit number for Calling Before You Dig
 Creator of the International Locate Rodeo

- Member of the task team that created Common Ground Alliance
- Helping Georgia grow from a working board to a governing board
- Influencing Georgia dig law

 Linking team member of the original USDOT Common Ground Study

811

 Georgia Utility Contractors tion (GUCA) Life-Assoc time Achievement Award · Establishing the Utilities Protection Center (UPC) as a separate entity from Southern Central Bell Company Changing Georgia Damage Prevention Law requiring all utilities to beo member of UPC · Mentoring the next gene tion, not only in Georgia, but nationally · First recipient of the CGA Hall of Fame Award

Claudette recognizes the mission of damage prevention has no boundaries. With a passion ro educate, Claudette realized early she needed to promote damage prevention and safe excavation through any format she could find – media, handours, legilation, education, etc. Parti Lama, CGA Board and Education Committee Member, compliments Claudette as being her strongest mentor. A nonstop promoter, safery is always at the top of her priorities list.

Khrysanne Kerr, CGA Vice President of Communications and Program Development said, "Clauderte has been a visionary and a leader in education. A progressive board of directors and dedicated staff have undoubtedly prevented utility damages and saved countless lives. Her willingness to lend her staff to her peers and to national organizations to serve in various volunteer leadership capacities has helped to better the industry."

While Claudette's triamphs within the industry can't be denied, Rieben pointed out that her achievements extend to all aspects of her life. As a mother and a grandmother, "...balancing her professional career, the travel, the meetings, etc. and still being there for those who are most deat to her is a wonderful achievement."

Visit the DIGITAL Edition of Damage Prevention Professional (dp-pro.com/current issue) to see what those who know her best have to say about Claudette Cambell, a true Damage Prevention Hero!

Spring 2019 pg. 10 Circulation: 30,000 / 40,000 + digital





Far Left Georgia 811 employee Maxine Recio, 3rd from Right, Chekeya Diggs and CEO Claudette Campbell (2nd from right) participated in the Rose Parade Float build. January 1, 2019

Spring 2019 pg. 8 Circulation: 30,000 / 40,000 + digital





Cliff Meidl as guest on Atlanta & Company (NBC Affiliate). .

Georgia 811 partnered with two-time Olympian and utility accident survivor Cliff Meidl to earn media on WRBL Columbus, WTVM Columbus and 11 Alive Atlanta about the importance of 811 this NSDM, and is launching a lottery for a \$5,000 Home Depot gift card. Georgia 811 also earned a proclamation of Safe Digging Month from Gov. Brian Kemp. The One Call center also launched an excavator app this month which allows users to submit locate requests and check utility responses, among other functions.

Summer 2019 pg. 36 Circulation: 30,000 / 40,000 + digital





Megan Estes, Corporate Communications Manager Speaking at CGA National Conference pictured – top left

Below-Rick Routh, Georgia 811 Liaison Manager mans the CGA Booth



Locate Issue pg. 22 & 25 Circulation: 30,000 / 40,000+ digital





Ann Rushing

Serving the Public with Dignity and Respect

STAFF REPORT

Howard Clay,

Education Liaison

with NC 811, appre-

ciates her "passion

to educate anyone

and everyone about

safety and damage prevention" along

with her "vision and

leadership."

SEVEN YEARS AGO, ANN RUSHING BEGAN HER CAREER WITH NC 811 AS AN EDUCATION LIAISON AND ESTABLISHED A REPUTATION FOR HARD WORK AND DEDICATION.

Now, as the Education Manager, Ann should be acknowledged as the individual who spearheaded the partnership with Lowes Home Imnent to share Call 811 Before You Dig on tree wraps in their Garden Centers. Through her efforts, customers were educated about the importance of calling 811 before digging with every tree sold; the safe digging message was shared on the wrap which also contained planting instructions for their specific type of tree.

nacity. Estes said, "I think sharing the damage prevention message at such a consumer level is imperative and Ann really paved the way for mass consu exposure to the 811 message throughout the country. Her current work with Pike's Nurseries serves to further show Ann's dedication to this industry." Ann is described by Brian Morehouse, Education Liaison with NC 811, as the "hardest working woman I know." Ann didn't stop with tree tags. Ann c ued the partnership with Lowes to have the 811 logo added to all of the longhandled Kobalt Tools in their stores throughout the United States. "She's an inspiration to so many of us thriving to follow in her footsteps," added Estes. Howard Clay, Education Liaison with NC 811, appreciates her "passion

sion and leadership."

to educate anyone and everyone about safety and damage prevention" along with her "vi-

Tami Stout, Education Liaison with NC 811,

said. "Ann is completely committed to damage

prevention. There is no idea too big, or too small,

to take to her. She never misses an opportunity to

educate people about excavation safety and why

it is so imperative. At the end of the day, we all want to

return home safely and she takes that message to heart."

Ann continuously fosters teamwork and collaboration,

so it is no surprise she is willing to share the results of

her efforts with other centers. According to Louis Panzer,

Executive Director of NC 811, he believes her willingness

811




to help any stakeholder is a nod to her deserving a Damage Prevention Hero nomination. "Ann has shared the toolboxes for multiple programs so that other states may 'tag on'. Her efforts include driving an initiative for cost-effective ads that were branded by other states."

A hero to her peers, Estes said, "Congratulations, Ann! Thank you for being a guiding light in this industry and continuing to inspire me personally and professionally."

A hero to her team, Morehouse said, "NC 811 cann Ann was nominated as a Damage Prevention Hero by Megan Estes, Corporate Comtell you enough how much we all appreciate the hard ork you give to our organizatio and commu



Nearly 6 in 10 homeowners who plan to dig this year can do one thing to make it safer



Your work over the years has helped make the organi zation the best in the business.

A hero to her organization, Panzer said, "Ann, you are MY hero for sure! NC 811 and the citizens are blessed to have you at the helm of our education programs."

WINTER 2019 | dp-pro.com 11

Winter 2019 Issue pg. 11 Circulation: 30,000 / 40,000+ digital



Megan Estes, Corporate Communications Manager mentioned.

Georgia 811 Sponsorship mentioned



Locate Issue pg. 23 & 30 Circulation: 30,000 / 40,000+ digital



ESTADIO SPORTS.com

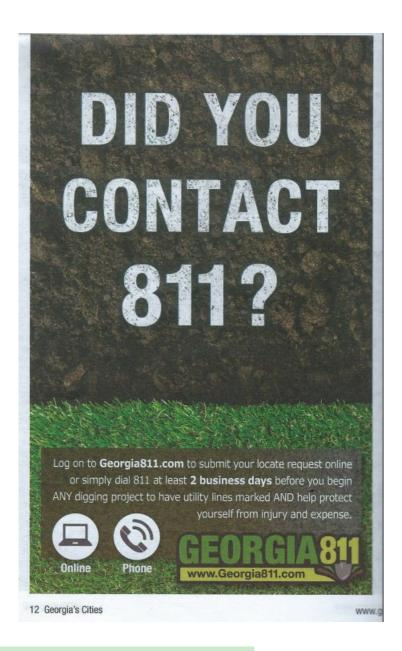


- March 8, 2019
- March 15, 2019
- March 22, 2019
- March 29, 2019

April 5, 2019 April 12, 2019 April 19, 2019 April 26, 2019



Circulation: 32,000



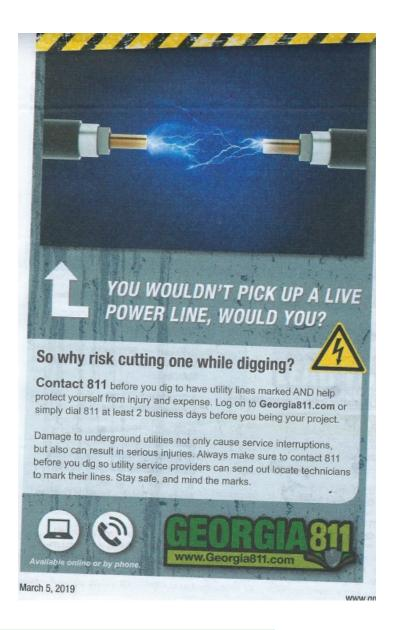
January 5, 2019 Vol 30. No. l pg. l 2 Circulation: 6700





February 5, 2019 Vol 30. No.2 pg.12 Circulation: 6700





April 5, 2019 Vol 30 No. 4, pg. 16 May 5, 2019 Vol 30 No. 5, pg. 12 June 5, 2019 Vol 30 No. 6, pg. 20 Circulation: 6700





Magazine changed mid-year from a newspaper type format to more of a magazine and from 12 to 6 copies per year July/August 2019, pg. 20 Sept./Oct. 2019 pg. 31 Nov./Dec. 2019 pg. 29 Circulation: 7000




Georgia Contractor



Jan/Feb 2019 back cover Circulation: 7000/15,000 during CEFGA

CONTRACTOR

Georgia Contractor



March/April 2019 back cover pg Circulation: 7000/15,000 during CEFGA

CONTRACTOR

Georgia Farm Bureau



16 / FEBRUARY-MARCH 2019

should call the Georgia Pines Comm nity Service Board at 229-977-6134 access GRP support.

Georgians experiencing emotion distress related to a natural disaster with live in counties outside of the GRP coerage area can seek crisis counseling through the Disaster Distress Helpling provided by the U.S. Department of Health & Human Services at 1-800-985 5990. The hotline is operational 2 hours, seven days a week.

"If someone has breath in thei lungs, then there's hope. We don't wan people to be without hope," Dunn said

All Georgians dealing with emc tional issues may seek help through the Georgia Crisis & Access Line at 1-800 715-4225 24 hours, seven days a week. This hotline offers crisis service: for those considering suicide and con nects Georgians with services to help with emotional health or substance abuse issues.

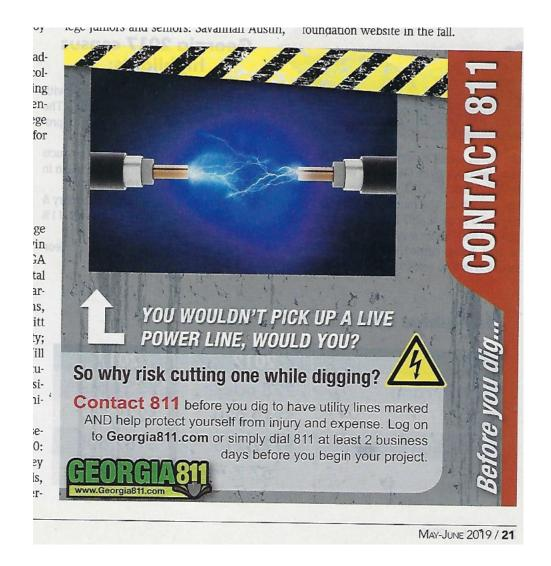
Special thanks to GFB staff members Katie Duvall & John Holcomb & UGA CAES Public Relations Coordinator Sharon Dowdy for contributing information to this article.

GEORGIA FARM BUREAU NEWS

Georgia Farm Bureau February/March 2019 pg 16 Circulation 5000



Georgia Farm Bureau



Georgia Farm Bureau May/June 2019 pg 21 Circulation 5000



Georgia Farm Bureau

GEORGIA FARM BUREAU NEWS - 2019-08-01 Circulation: 5000



Georgia Farm Bureau June 2019 August/Sept. 2019 pg. 21 Nov/Dec. 2019 vol. 81 No. 4pg. 25

Circulation 5000



Georgia Forestry Magazine



28 | GEORGLA FORESTRY

Georgia Forestry Magazine Spring 2019 pg 28 Summer 2019 pg 27 Fall 2019 pg 28

Circulation: 15,000+



GEORGIA protecting and conserving Georgia's forests **FORESTRY**

COMMISSION

Georgia Gardening



Feb. 2019 pg. 3 Circulation: 4, 967



Georgia Gardening



March 2019, pg 7 April 2019, Pg 7 May 2019 pg. 9



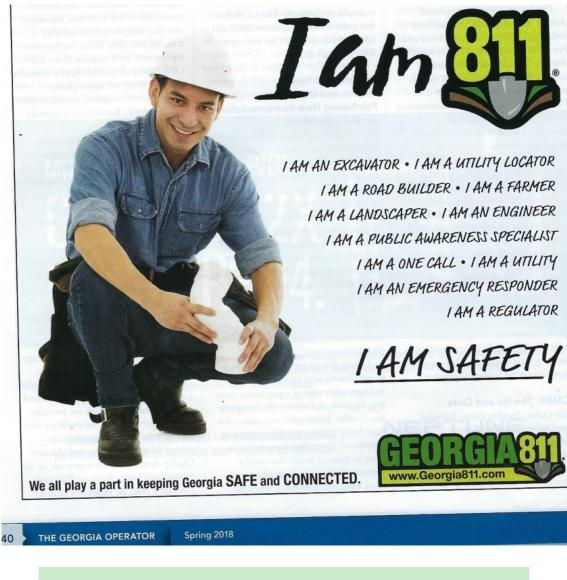
Georgia Magazine



April 2019, pg. 29 May 2019, pg. 40 July 2019, pg. 9 September 2019, pg. 57 Circulation: 516,000



The Georgia Operator



Volume 56, No. I, pg. 65 Winter 2019 Circulation: 4,200

Pass-Along Readership: 12,600



The Georgia Operator



Volume 56 No. 2, pg 42 Spring 2019 Circulation: 4,200

Pass-Along Readership: 12,600



The Georgia Operator



Vol. 56, No 3, pg. 61 Summer 2019

Vol. 56 No. 4, pg. 42 Fall 2019 Circulation: 4,200

Pass-Along Readership: 12,600



GUCA Underground Connection

ta

N**DY** DRE





March 2019 pg. 4/pg. 13 April 2019 pg. 13/pg. 19 May 2019, pg. 13/pg.20 July 2019, pg 13/pg. 21 August 2019, pg. 13/pg.19 Sept. 2019 pg. 13/ pg. 20 Oct 2019, pg. 13/pg. 20 Nov. 2019 pg 13/ pg. 19 Dec. 2019 pg. 13/pg. 21



GUCA Publication– The Utility Contractor of Georgia \ 2019 edition

IF IT IS MEANT TO BE, IT'S UP TO ME IHROUGH EVENIS GUCA Members Find Value in Participating at Industry Events

Georgia 811 golf team:

Allen Bell- Georgia Power

Brian Crews, Brad Marshall, Terry McLaurin Representing Georgia 811 at the Sept. 17, 2018 Larry S. McReynolds Memorial Golf Tournament



Beverage carts were sponsored by Anderson Grading & Pipeline, LLC, Strack, Inc. and United Rentals Trench Safety. The breakfast was sponsored by Callaway Grading, Inc. and lunch was sponsored by The Corbett Group, LLC. Tournament trophies were sponsored by Civil Site Services, Inc. and course tournament flacs were sponsored by Flint Equipstandards.

The GUCA Golf Tournament was planned and organized by the 2018-2019 GUCA Golf Committee Chairmen Cal Garretson, Waites & Foshee Insurance, Inc., and Blake Jones, Yancey Bros. Co.; and committee members Rod Allmond, Flint Equipment Company; President Jeff Rowan, Callaway Grading, Inc. welcomed everyone to the event.

GUCA Assistant Executive Director Scott Brumbelow and Director of Education, Safety and Work Force Development Vicki Temple presented scholarships to students. Eliot Maddux, a senior at Kennesaw



Annual Magazine Published June 2019 Circulation: 1500 Pg. 14 and 31



Water Stewards



Winter/Spring 2019 pg 16 Circulation: 2100



Water Stewards



16 WATERstowards O Winter/Spring 2019

A bi-annual publication of the Georgia Rural Water Association



201

. by calling April is Natio The Georgia Public

ve utility mechanized within 10 feet of 11 even if you plan ere underground e digging will help d/or expense. Protection Center before free of charge, Call at least 48 nore than 10 working days, excluds and legal olidays, before starting 81

start th ssion-

ce Cor Governor Nat nd all G Nati ns to excavate where underground utilities are located to call 8-1-1 before they dig. The process is simple and can prevent major damage that can endanger and inconvenience our communities and cause economic disruption. Damage from excavation activities to gas and water pipelines, along with sewer systems and buried

nt with the and Hazardous Ma Safety Administration The Commi ssion's program is rated one of the top five in the nation and serves as a model for other states to follow in reducing damages to underground utilities.

Using these programs, the Commission provides train ing and education for ex tors and utilities in a avoid accider exp

tered (

Third Party vators. refers to those oth the pipeline operator. Please report any cted signs of damage pipeline. If you ke a natural gas p ease immediately notify us even if t e seems to be minor, such as a sci

> eryone. Please watch for where natural gas pipelines

OUR DI 7411 or

1 is the best way to prevent damage to our underground utilities. Everyone loses when underground utilities are damaged. We are pleased to work together with Georgia 811, our federal partners, and the National Association of Regulatory Utility Comoners (NARUC) to prevent damages from occurring to the state's underground utility facilities. Our common goals are to prevent the dis-ruption of utility services and personal injuries that result from accidents which damage underground facilities.

The Georgia Public Ser ice Commission is char with the enforcement state's undergro damage preve

as well as hon helps all excavators with the law

Commis "Bubba" McDo nald said, "I want to remind anyone who excavates to call before you dig by placing a call to 8-1-1. It's free and it's the law. A simple phone call can preven the disruptions and ecor losses that can occur underground uti damaged." Comn Everett

AUGUSTA CHRONICAL NEWSPAPER



Publication	Date	Circulation
August Chronicle Newspaper	April 14, 2019	23,000

The Augusta Chronicle

AUGUSTA CHRONICAL NEWSPAPER

Know what's below " Call 811 before digging for landscaping and home improvement projects this spring





Posted Mar 31, 2019 at 8:00 PM Updated Apr 2, 2019 at 8:00 PM

() () ()

(BPT) - With spring having officially begun, many eager homeowners and landscape professionals across the country will roll up their sleeves and reach for their shovels to start projects that require digging this season.



During the transition into "digging season," <u>Common Ground</u> Alliance (CGA), the organization dedicated to protecting

underground utility lines, people who dig near them and their communities, reminds homeowners and professional diggers that calling \$11 is the first step toward protecting you and your community from the risk of unintentionally damaging an underground line.

Every digging project, no matter how large or small, warrants a free call to 811. Installing a mailbox or fence, building a deck and landscaping are all examples of digging projects that should only begin a few days after making a call to 811. Calling this number connects you to your local one call utility notification center.

According to data collected by CGA in a survey in March, millions of American homeowners will likely do DIY projects involving digging this year, but 42 percent of them do not plan to make a free call to 811 before digging.

"Tens of millions of Americans plan to do DIY digging projects this year, but according to our survey, 42 percent of them admit that they will not call 811 beforehand, which puts homeowners and their communities at risk," said CGA President and CEO Sarah Magruder Lyle. "Calling 811 a few days before any planned home improvement projects that require digging — including common landscaping projects like planting trees and shrubs — is critical to preventing incidents like service outages and serious injuries."

CGA's partnership with leading home improvement retailer Lowe's will provide a helpful reminder to the millions of Americans who shop at their stores for projects involving digging.

"During National Safe Digging Month in April and all year round, Lowe's supports 811 by including safe digging information on certain products we sell nationwide — like trees and Kobalt shovels and spades, among others — to help ensure the safety of our Pro and DIY customers who will be outside digging," said Bill Boltz, Lowe's executive vice president of merchandising. "Our customers rely on Lowe's for help completing home and yard improvement projects, and we're committed to providing the critical safety information to help them do it the right way."

A utility line is damaged every few minutes in America because someone decided to dig without making a call to 811 to learn the approximate location of buried utilities in their area. Unintentionally striking one of these lines can result in inconvenient outages for entire neighborhoods, serious harm to yourself or your neighbors, and significant repair costs.

Publication	Date	Circulation
August Chronicle Newspaper	April 14, 2019	23,000

The Augusta Chronicle

BANKS COUNTY NEWS



The Alto Town Council, on March 12, approved a resolution proclaiming April as National Safe Digging Month. Shown (L-R) with the sign are: police chief Josh Ivey, council member P.J. Huggins, mayor Audrey Turner, council members Carolyn Cabe and Eddie Palmer.

Alto promotes 'Safe Digging Month'

By SHARON HOGAN

The Alto Town Council, on March 12, approved a resolution proclaiming April as National Safe Digging Month.

In 2005, the Federal Communications Commission effort to reduce these damdesignated 811 to provide ages. contractors and homeowners a simple number to contact utility operators to request the location of un- to the issuance of a town derground lines at the in- license or permit, providing tended dig site.

stakeholder-driven organization dedicated to the prevention of damage to underground utilities in Georgia, promotes the National 811 Notification System in an

The council also approved the adoption of a fingerprinting ordinance as for fingerprinting proce-

The Georgia 811 Utility dures; to provide when ac- made about the town's An-Coordinating Committee, a cess is authorized and usage nual Clean-Up Day set for regulations; to provide for 9 a.m. on Saturday, April administration of finger- 27. printing including fees and other procedures.

> The council discussed customers.

The council agreed to hall building. seek additional information from water customers before taking any action on bers Family and Joe Oldes this issue.

An announcement was tainment.

The event will take place at the old city hall building.

The town's Annual Spring the proposed ServLine in- Fling will be held from surance proposal for water 9 a.m. to 4 p.m. on Saturday, June 1, at the old city

> The parade will start at 10 a.m. The Keith Chamwill provide the day's enter-

Publication	Date	Circulation
Banks County News	March 14, 2019	1325



CHEROKEE TRIBUNE

Board of commissioners receives plan updates

By Donald Campbell

As part of Tuesday's regular meeting of the Cherokee County Board of Commis-sioners, the board was presented with the latest updates on development plans in various parts of the county, including the Southwest Cherokee Area Plan and concepts for a recreation center at Veterans Park.

A representative from the develor firm Lyman Davidson Dooley explained to the commissioners that, after receiving a great deal of community input, con-cept plans had been drawn up for the pro-posed rec center. These plans suggested constructing the facility in three stages, but the designs did not leave the earlier por-tions of the center looking like an unfinwere under construction. The first portion of the center would focus

on a gymnasium, a fitness area, an aerobics studio, a community room, office space and locker rooms. The second phase would add a second

gymnasium and additional space in the fitness area, while the final stage would include an indoor lap pool and a leisure pool. The entire structure would have a modernized barn-like appearance, help-ing it more effectively fit in with the countryside. The developer said there was not a lot of site work needed, and estimated it ould take just over a year to complete the

first phase of construction once it began. Now that a handful of community input meetings have been held on the matter, the county has been working to develop est portion an effective plan for the south of the county. According to the presenta-tion given at the meeting, the southwest corner of Cherokee County is running out of land, and one of the biggest risks in the area is using up all of the land zoned for lower density residential.

issioners were told that the The comm Southwest Cherokee Area Plan was no

being worked on and should be ready in the near future. The immediate issues fac-ing the area plan were dealing with the Ga. Highway 92 overlay, as well as revising the future development map, while refining other plans and formulating a marketing plan were concerns to be tackled in the car future

near future. "Tm very happy with it," Commissioner Corey Ragsdale said. Cherokee County Fire and Emergency Services Chief Tm Prather gave his annual report to the board. In 2018, the depart-ter to the board. In 2018, the depart-ter to the board is a service of checking the service of t ment received an ISO rating of 2/2, which

SEE BoC. A3

BoC From A1

puts them in the top 3% of all fire departments in the United States, while also receiving the Region 1 EMS Service of the Year award and being recognized as the first fire department in Georgia to heavily support the 811 Call Before You Dig service. Reviewing the statistics for 2018, Prather said there had been a 7% reduction in fire calls, yet 3% increase in EMS calls. He was happy to say the department had been com-ing in under budget the past few years, and informed the commissioners he would have the department's latest strategic plan ready soon. After his report, the com-missioners had nothing but good things to say about the department.

"We love to brag on our fire department," board Chairman Harry Johnston said. "Thank you for being a braggable fire department." At the meeting, a pub-lic hearing was conducted regarding proposed changes to the recently approved farm winery ordinance. The changes slightly modified some of the language in the law, clarifying provisions on permitting and uses for a farm winery operation. Nobody spoke out against the changes, while one resi-

dent spoke in favor, showing support for the commission-ers narrowing the definitions in the law. Follow ing the public hearing, the board approved a motion to make the changes. The board of commission-

ers took a few moments during both the work session and the regular business meeting to recognize some outstanding achievement among county employees and local citizens. During the work session, Cherokee Marshal's Office Chief Marshal Ron Hunton presented three of his officers with the rank of Deputy Marshal First Class, while eight young men from Boy Scout Troop 316 were recognized by the commissioners for attaining the rank of Eagle Scout

The Cherokee County Board of Commissioners also handled the following items:

 Minutes from the May 7 meeting were approved • The commission ers approved the sale of excess right-of-way land along Wade Green Road to 92 Wade Green LLC for \$24,400, along with sur-plus property off of the Hunt Road Connector to Wintergreen Development LLC for \$26,200.

· The board approved the purchase of 100 servers for the county's computerized data storage system from Dell Marketing, L.P. for the

initial price of \$558,854.81, with renewal options of up to five years at an annual cost of \$67,486.92. It was announced that this total was a 64-percent discount from the standard price of the equipment.

• A purchase of self-con-tained breathing apparatus units and air cylinders for the Cherokee County Fire and Emergency Services Department from Fisher Scientific, not to exceed \$133,424.20, was approved.

 Commissioner Benny Carter appointed Lisa Tressler to the county plan-ning commission for the remainder of a term expir-ing on Dec. 31, 2020, effective immediately

 The consent agenda. hich included scheduling a public hearing on the South west Cherokee Area Plan. accepting a pair of supplemental grant awards for the DUI/drug court and approv ing a budget amendment to reflect these items and approving a proposal from ARCADIS to add curbs and storm drainage to the east side of the Trickum Road; Sycamore Lane to Belles Lane Improvement Proj-

ect, was approved. The next meeting of the Cherokee County Board of Commissioners will be held on Tuesday, June 4. The meeting will begin with a work session at 3 p.m., fol-lowed by the regular business meeting at 6 p.m.

Puk	olication	Date	Circulation
Che	erokee Tribune	23-May-2019	6136

CHEROKEE TRIBUNE & LEDGER-NEWS

CORDELE DISPATCH



Publication	Date	Circulation
Cordele Dispatch	October 16, 2019	2080
	CORDE	LE DISPATC

Daily Citizen-Dalton

DAILY CITIZEN - DALTON - 2019-04-25 Circulation: 14900

STAYING SAFE AROUND NATURAL GAS

If you smell something at your home or business that smells like rotten eggs, it could be a Natural Gas leak!



DALTON UTILITIES 1200 V.D. PARROTT JR. PKWY DALTON, GA 30720

BEFORE DIGGING OR EXCAVATING CALL THE UPC AT: (800) 282-7411

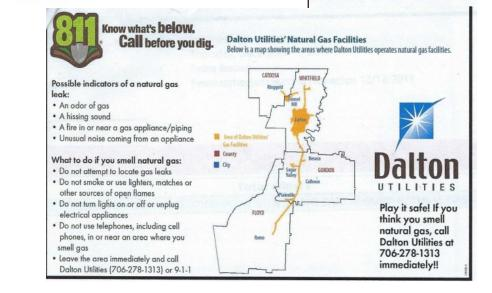
> IN EMERGENCY CALL: TOLL FREE: (888) 337-1313 LOCAL: (706) 278-1313

Natural gas is a safe and efficient form of energy. In its natural state, natural gas has no smell and is not visible to the naked eye. A chemical called mercaptin is added to natural gas to make customers aware if there is a leak. Most accidents occur because of lack of knowledge that leads to unsafe equipment or appliance use, not because natural gas itself is unsafe. Some of the potential hazards of an unintended release of natural gas include fire, explosion, property damage and asphyxiation.

Dalton Utilities protects the natural gas system through active participation in the One Call System or Dig Safely Program, strategically placed pipeline markers and signage, pipeline integrity management program, Emergency Response Plan, patrolling of the pipeline, and routine inspections of the pipeline.

Please be aware that natural gas lines may be located on or near your property. Always call 8-1-1 before you dig!

One free easy call to 8-1-1 gets your utility lines marked AND helps protect you from injury and expense. Safe Digging Is No Accident: Always Call 8-1-1 Before You Dig! Visit call811.com for more information.







Daily Citizen-Dalton


Below are examples of a natural gas meter and regulator stations. Please do not congregate next to these structures as they contain pressurized gas.



Publication	Date	Circulation
Daily Citizen News– Dalton	April, 25, 2019	14,900



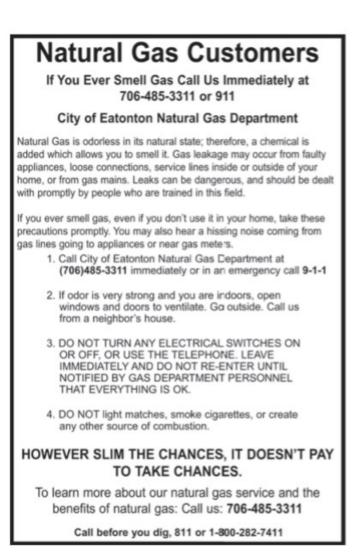
Daily Tribune News Cartersville, GA



Publication	Date	Circulation
Daily Tribune News– Cartersville	July 14, 2019	10,500

The Daily Tribune News

The Eatonton Messenger



Publication	Date	Circulation
The Eatonton Messenger	28-Mar-2019	7900



All the news from the Briar Patch | Eatonton and Putnam County, Georgia

Franklin County Citizen Leader

FRANKLIN COUNTY CITIZEN - 2018-02-22 Circulation: 6000

Smell Gas? Act Quickly

ROYSTON NATURAL GAS bringing Safe, Reliable and Environmentally Friendly Natural Gas to Franklin, Hart, & Elbert Counties!



Some of the signs of a possible gas leak are:

- · Seeing bubbling water
- · Hearing a hissing or blowing sound from a pipeline or appliance
- Dead or discolored vegetation in an otherwise green area
- Dirt or dust blowing from the ground
- Smell of rotten eggs

Publication	Date	Circulation
Franklin County Citizen	07-Feb-2019	6000



Franklin County News



City of Canon and City of Franklin Springs.

Publication	Date	Circulation
Franklin County Citizen	18-April-2019	6,000
Franklin County Citizen	25-April-2019	6,000
Franklin County Citizen	9-Sept2019	6,000
Franklin County Citizen	26-Sept2019	6,000
Citizen Leader		

Franklin County Citizen



Publication	Date	Circulation
Franklin County Citizen	9-26-2019	6,000



Lincoln Journal

Know what's below - Call 811before you begin digging projects this spring

With spring having officially begun, many eager homeowners and landscape professionals across the country will roll up their sleeves and reach for their shovels to start projects that require digging this season.

During the transition into "digging season," Common Ground Alliance (CGA), the organization dedicated to protecting underground utility lines, people who dig near them and their communities, reminds homeowners and professional diggers that calling 811 is the first step toward protecting you and your community from the risk of unintentionally damaging an underground line.

Every digging project, no matter how large or small, warrants a free call to 811. Installing a mailbox or fence, building a deck and landscaping are all examples of digging projects that should only begin a few days after making a call to 811. Calling this number connects you to your local one call utility notification center.

According to data collected by CGA in a survey in March, millions of American homeowners will likely do DIY projects involving digging this year, but 42 percent of them do not plan to make a free call to 811 before digging.

"Tens of millions of Americans plan to do DIY digging projects this year, but according to our survey, 42 percent of them admit that they will not call 811 beforehand, which puts homeowners and their communities at risk," said CGA President and CEO Sarah Magruder Lyle. "Calling 811 a few days before any planned home improvement projects that require digging - including common landscaping projects like planting trees and shrubs - is critical to prevent-

ing incidents like service outage and serious injuries."

CGA's partnership with leading home improvement retailer Lowe's will provide a helpful reminder to the millions of Americans who shop at their stores for projects involving digging.

"During National Safe Digging Month in April and all year round, Lowe's supports 811 by including safe digging information on certain products we sell nationwide - like trees and Kobalt shovels and spades, among others - to help ensure the safety of our Pro and DIY customers who will be outside digging," said Bill Boltz, Lowe's executive vice president of merchandising. "Our customers rely on Lowe's for help completing home and yard improvement projects, and we're committed to providing the critical safety information to help them do it the right way

À utility line is damaged every few minutes in America because someone decided to digremiour making a call to 811 to learn the approximate location of buried utilities in their area. Unintentionally striking one of these lines can result in inconvenient outages for entire neighborhoods, serious harm to yourself or your neighbors, and significant repair costs.

As a result, CGA offers the following tips to make sure you complete your project safely and without any utility service interruptions, so you don't become a statistic

Here's how the 811 process works:

 One free, simple phone call to 811 makes it easy for your local one call center to notify appropriate utility companies of your index to dig. Call a few days prior to digging to ensure enough time for the approximate location of utility lines to be marked with flags or paint.

 When you call 811, a representative from your local one call center will ask for the location and description of your digging project.

 Your local one call center will notify affected utility companies, which will then send professional locators to the proposed dig site to mark the approximate location of your lines.

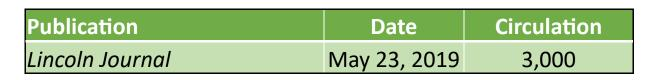
 Only once all lines have been accurately marked, carefully dig around the marked areas.

There are nearly 20 million miles of underground utility lines in the United States, which equates to more than a football field's length of utilities for every person in the U.S. Your family depends on this buried infrastructure for your everyday needs, including elevice, natural gas, water and server, cable TV, high-speed Internet and landline telephone. With that much critical infrastructure underground, it's important to know what's below and call \$11 before digging.

To find out more information about 811 or the one call utility notification center in your area, visit www.call811.com. (BPT)

Infantry reunion

The Second (Indianhead) Division Association is searching for anyone who served in the Army's 2nd Infantry Division at any time. For information about the association and our 98th annual reunion in Tueson, Arizona from September 18-22, 2019; contact Bob Haynes at 2idabq@comcast.net or call 224-225-1202



The Lincoln Journal



"To thine own self be true, and it must follow, as the night the day, thou canst not then be false to any man." www.lincolnjournalonline.com

The Tifton Gazette



Publication	Date	Circulation
The Tifton Gazette	3/29/2019	9144

The Tifton Gazette

Tifton, Georgia

201



ssionve utility mechanized within 10 feet of 11 even if you plan where underground e digging will help d/or expense.

Protection Center before free of charge, Call at least 48 nore than 10 working days, exclud-and legal holidays, before starting and legal lling 811 starts the pro

erground utility eatest cause of al gas pipelines is d vators. Third Party refers to those oththe pipeline operator. Please report any cted signs of damag pipeline. If you ke a natural gas p ease immediately notify us even if the e seems to be minor, such as a scr

> eryone. Please watch for where natural gas pipelines

> > YOURD

7411 or

The Georgia Public nd Hazardous Ma-Safety Administration. he Commission's program is rated one of the top five in res anythe nation and serves as a model for other states to folis to excavate where underground utilities are located to call 8-1-1 below in reducing damages to fore they dig. The process is underground utilities. simple and can prevent major damage that can endanger Using these programs, the Comn ssion provides train ing and education for exc and inconvenience our communities and cause economic tors and utilities in o

st with the

by calling

April is Nati

ice Commi

mind all Ge

Nati

Governor Nat

sewer systems and

Everyone

to work together with Geor-

gia 811, our federal partners,

and the National Association

of Regulatory Utility Com-

missioners (NARUC) to pre-

vent damages from occurring to the state's underground

utility facilities. Our common

goals are to prevent the dis-

ruption of utility services and

personal injuries that result

from accidents which dam-

age underground facilities." The Georgia Public Serv ice Commission is char with the enforceme state's undergrout damage preve

tribut

utilities.

disruption. Damage from exavoid accide cavation activities to gas and water pipelines, along with to buried closely with nc. which ace national -1 "Call benber 8-1-1. om is free is the best way to prevent rs and excavator to cost damage to our underground as well as homeowners a helps all excavate loses when underground utilities are damaged. We are pleased with the law.

Comm Id said, "I "Bubba" McDor want to remind anyone who excavates to call before you dig by placing a call to 8-1-1. It's free and it's the law. A simple phone call can prevent the disruptions and ee losses that can occur underground

damaged."

Com

Everett

**PLEAS tered o


811 Day Events





Megan Estes attended an event at AGL (Atlanta Gas Light) with former GA811 Board Member Don Carter and current GA811 Board Member Rick Slagle. Digger Dog made an appearance and 811 Cakes were provided for company personnel to enjoy.

Below– Georgia 811 employees celebrated with 811 cookies and cupcakes and an employee cookout. Meghan Wade, Georgia 811 President and CEO kicked off the event.



AUGUSTA GREEN JACKET-GA 811 FIREWORKS NIGHT- April 20, 2019



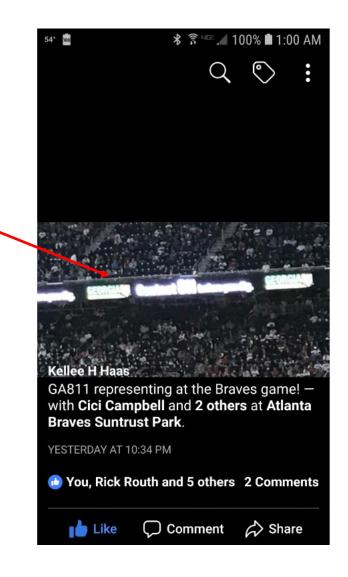






BRAVES GAME SPONSORSHIP

April 4, 2019



Kellee Haas captured this screen image of our logo up during the game and posted on her Facebook feed

Digger Dog Email Distribution 2019-2020 school year



Dear Educator,



It's that time of year again! Georgia 811's mascot, Digger Dog, our Education Administrator Maria Copeland are traveling to Elementary Schools throughout the state of Georgia promoting the message of safe digging and utility safety. We want to give you the first opportunity to book this fun, FREE and interactive in-school assembly.

If you are interested in having Digger and Ms. Maria visit your school, please fill out a "Visit Request Form" at http://biggerdoag11.com/. Digger Dog's presentation is geared at 2nd and 3rd grades, and can be extended to 1st, 4th and 5th grades upon request. Reservations are

made on a first-come, first-serve basis. Digger Dog's 35-minute energetic, informative, and life-saving utility safety presentation:

- Teaches gas and energy properties
- Improves safety-consciousness
 Increases awareness about safe digging
 and underground utilities

We will be int the Augusta, GA and surrounding areas September 17th to the 20th, September 17th is booked, September 19th in the pm is booked and September 20th is booked.

We will be in the Monticello, Milledgeville, Eatonton and Gray area the week of Nov 12th.

We will be in the Leesburg, Tifton, Valdosta and surrounding areas afternoon of Feb 12th to 14th.

We will be in the Savannah, Ga and surrounding areas March 16th to 20th, 2020, March 17th and March 20th are booked.

We will be in the Thomasville, Valdosta, Ga areas April 21st to 24th, 2019, April 21st in the morning is booked

We will be in the Macon, Ga and surrounding areas May 5th to 8th.

We look forward to bringing this educational and entertaining program to your schooll For questions, please contact Maria Copeland at 770-757-6467 or mcopeland@georgia811.com

Look For Digger Dog on Facebook and Twitter.



www.DiggerDog811.com

Email distribution to 152 Georgia K-5 schools



Digger Dog: School Shows

Twin Oaks Elementary Community Christian Academy J.T. Reddick Tate Elementary Loganville Christian Academy Cogburn Woods Elementary Youth Elementary School Toney Elementary **Rock Chapel Elementary** Walnut Grove Elementary - Walton **County Schools** St. James Catholic School **Todd-Grant Elementary** Waldo Pafford Elementary **Diamond Elementary** Hoboken Elementary School Waynesville Primary **Reidsville Elementary** Savannah Christian Preparatory Hampton First Baptist Academy Johnston Elementary Jolly Elementary School Myers Elementary Dowell Elementary School Pleasant Grove Elementary Brookwood School Cross Creek Elementary Pelham Elementary Scott Elementary Westside Elementary Christ School Twiggs Academy Byron Elementary **Bascomb** Elementary Freeman's Mill Elementary **Bill Arp Elementary** Harmony Elementary Westside Burwell Unity Grove Elementary County Line Elementary Shadow Rock Center

North Columbia Elementary **Baker Place Elementary** Barton Chapel Elementary Augusta Christian School River Ridge Elementary McBean Elementary School West Haralson Elementary Jones Elementary Buchanan Elementary Simonton Elementary School Collins Hill Christian Buford Academy Social Circle Primary School Social Circle Elementary School Rock Springs Elementary Eagles Landing Christian Academy Gray Elementary Dames Ferry Elementary Jasper County Primary St. Jude the Apostle Catholic School Walnut Grove Elementary - Walton County Schools



Digger Dog: Community Events 2019

Community Events

195th Annual St. Patrick's Day Parade Augusta Green Jackets Game 98th Annual Children's Rose Bud Parade Lineman's Rodeo Dairy Festival Parade with City of Eatonton Family Fun Day Walton EMC Annual Meeting Family Fun Day Snapping Shoals EMC Annual Meeting North GA EMC Annual Meeting 811 Day Photo opt w/AGL 811 Day at AGL 811 Day at GPC 811 5K Gwinnett Co. Fair with City of Lawrenceville Amicalola Electric Membership Corp Halloween at City of Gainesville with Liberty Utilities 66th Annual City of Monroe Christmas Parade March of the Toys Parade for Tots

Total Appearances 2019 Schools + Community Events 2019= 115; Total Schools= 61; Students Attended=8,276; Teachers Attended=1399; Total Reached= 1,035,060



Georgia 811 5k



Georgia 811 gave \$5000 to the P4 Foundation as a result of our Sponsors and 200 participants .

Location: Tribble Mill Park, Lawrenceville, GA September. 14, 2019





Picture of Check and Award giving







The DIRECTION TV with Mark Stowe



Mark Stowe-HOST, The 811 Boat

Meghan Wade, CEO and President of Georgia 811 and husband Mark Wade.






The Direction TV on the Pursuit Channel- (on Dish, Direct TV and AT&T Universe)

Mark Stowe with Georgia 811 family and an appearance with the Gwinnett Stripers

Estimated Viewership/Impressions on Pursuit TV for The Direction TV in Georgia: 3.82 million

Facebook followers: 7500

The DIRECTION TV with Mark Stowe



The Website: Thedirectiontv.com

The Direction TV on the Pursuit Channel– (on Dish, Direct TV and AT&T Universe)

Mark Stowe with Georgia 811 family In Season 2–The First Pitch– shown several times in 2019 Estimated Viewership/Impressions on Pursuit TV for The Direction TV in Georgia: 3.82 million Facebook followers: 7500

The DIRECTION TV with Mark Stowe



Thedirectiontv.com/season-2.php

The Direction TV on the Pursuit Channel- (on Dish, Direct TV and AT&T Universe)

Mark Stowe with Georgia 811 family In Season 2–The First Pitch– shown several times in 2019

-Viewership on Pursuit TV for The Direction TV in Georgia: 1.567 million

-667,000 GH impressions in Georgia through Pursuit Channel

-827 commercials aired with 811 message reaching 21.535 million households in US

Merrick McClure– Small Water Angler



Merrick McClure and Jeremy Vaught (aka JV). (Picture on left and below Left)

Finished 11th Place out of 25 best Anglers in Georgia.

Club SWAT came in 2nd place overall ranking in Georgia at the TEC 2019 Event (Total Electric Championship)



(RIGHT: Mark Stowe and Merrick McClure and the 811 Boat



Georgia 811 Sponsored Merrick McClure– President of the Small Water Angler Teams. Finished the season 6th Place overall in points of 25 anglers Merrick finished 3rd place in the SWAT Classic. Merrick participated in 10 events.

Merrick McClure– Small Water Angler YOU TUBE VIDEO



#POWERStick53inch #POWERLight YOLOtek powerstick

84 views

1 6 ● 0 SHARE =+ SAVE ...

Georgia 811 Sponsored Merrick McClure– President of the Small Water Angler Teams. You Tube video with Georgia 811 banner in the video. Published February 5, 2019 with 194 views

Rose Parade Participation Pasadena, California Jan. 1, 2019







ABOVE: Georgia 811 employees (L-R) Chekeya Diggs and Maxine Recio with 811 Spokesperson Cliff Meidl

LEFT: Georgia 811 employees Maxine Recio, Liaison Manager, Rick Routh and Chekeya Diggs .

Georgia 811 sent 3 employees to help with the float build and ride in the parade. m

St. Patricks Day Parade– Savannah March 16, 2019







2nd Largest St. Patrick's parade in the United States. Approximately 500,000 people attend each year



2019

by calling April is Nati

ssionice Commive utility Governor Natl mind all Ge mechanized Nati within 10 feet of 11 even if you plan where underground digging will help d/or expense. Protection Center before unities and cause economic

free of charge, Call at least 48 ore than 10 worki oliday and lega

illing 81 erground util

eatest cause of accidents re-

The Georgia Public ires anyans to excavate where underground utilities are located to call 8-1-1 before they dig. The process is simple and can prevent major damage that can endanger and inconvenience our com-

t with the and Hazardous Ma-Safety Administration. he Commission's program is rated one of the top five in the nation and serves as a model for other states to follow in reducing damages to underground utilities.

Using these programs, the Commission provides train ing and education for exca tors and utilities in a

"Call b

al gas p vators. Third the pipeline o cted signs of dar ke a natural gas p notify us even if t

such as a scr

ease immediately e seems to be minor,

eryone. Please watch for where natural gas pipelines



are damaged. We are pleased to work together with Georgia 811, our federal partners, and the National Association of Regulatory Utility Commissioners (NARUC) to prevent damages from occurring to the state's underground utility facilities. Our common goals are to prevent the disruption of utility services and personal injuries that result from accidents which damage underground facilities."

L D

The Georgia Public Serv ice Commission is chary with the enforceme state's undergrout damage preve

"Bubba" McDor d said, "I want to remind anyone who excavates to call before you dig by placing a call to 8-1-1. It's free and it's the law. A simple phone call can preven the disruptions and eco losses that can occur underground utili damaged." Com Everett

*PIFASI tered o hich

John Clark's 'Georgia Focus' Public Affairs Program– Cliff Meidl media Tour April 2019 - 175 Radio Affiliates

GI	IN Georgia	News Network	
·			
"Georgia F	ocus" Public	Affairs Program Aff	iliates
Call Letters	Frequency	Market	Local Air Time
WGEX-FM	97.3	Albany	7:00am/Sun
WOBB-FM WJIZ-FM	100.3 96.3	Albany Albany	7:00am//Sun 6:00am/Sun
WJYZ-AM	960	Albany	7:00am/Sun
WJAD-FM	103.5	Albany	6:00am/Sun
WKAK-FM WNUQ-FM	104.5 101.7	Albany Albany	6:00am/Sun 6:00am/Sun
WQVE-FM	105.5	Albany	6:00am/Sun
WEGC-FM WALG-AM	107.7 1590	Albany Albany	6:00am/Sun 6:00am/Sat
WGPC-AM	1450	Albany	6:00am/Sun
WAJQ-FM WISK-FM	104.3 98.7	Alma Americus	6:00am/Sun 5:30am/Sat
WDEC-FM	94.7	Americus	5:30am/Sat
WGAU-AM	1340	Athens	6a,10a/Sun
WGAU-FM WNGC-FM	98.7 106.1	Athens Athens	6a,10a/Sun 6:30am/Sun
WXKT-FM	103.7	Athens	6:30am/Sun 6:30am/Sun
WRFC-AM WGST-AM	960 640	Athens Atlanta	6:30am/Sun 6:30am/Sun
WWLG-FM	96.7	Atlanta	7:00am/Sun
WWPW-FM WUBL-FM	96.1 94.9	Atlanta Atlanta	6:00am/Sun 5:00am/Sun
WRDA-FM	105.7	Atlanta	7:00am/Sun
WBYZ-FM	94.5	Baxley	6:00am/Sun
WUFE-AM WUFE-FM	1260 96.7	Baxley Baxley	7:00am/Sun 7:00am/Sun
WYNF-AM	1340	Augusta	7:00am/Sun
WEKL-FM WBBQ-FM	102.3 104.3	Augusta Augusta	8:00am/Sun 7:00am/Sun
WLUB-FM	105.7	Augusta	7:00am/Sun
WBAF-AM	1090	Barnesville Barnesville	5:00pm/Sun
WBAF-FM WFNS-AM	104.9 1350	Blackshear	5:00pm/Sun 6:00am/Sun
WKUB-FM	105.1	Blackshear	8:30am/Sun
WSFN-AM WSFN-FM	790 103.7	Brunswick Brunswick	6:00am/Sun 6:00am/Sun
WQGA-FM	103.3	Brunswick	6:00am/Sun
WYNR-FM WGIG-AM	102.5 1440	Brunswick Brunswick	6:00pm/Sun 6:00am/Sun
Call Letters	Frequency		<u>Affiliates Page 3</u> Local Air Time
WKLY-FM	104.1	Hartwell	5:30pm/Sun
WHJD-AM WHJD-FM	920 105.9	Hazlehurst Hazlehurst	6:00am/Sun 6:00am/Sun
WBTY-FM	98.7	Homerville	12:05pm/Sat
WIFO-FM	105.5	Jesup	5:30am/Sun
WLOP-AM	1370	Jesup	5:30am/Sun
WQCH-AM WMGP-FM	1590 98.1	LaEavette LaGrange	6:00am/Sun 6:00am/Sat
WVCC-AM	720	LaGrange	8:00am/Sat
WTRP-AM	620	LaGrange	5:30am/Sun
WDEC-AM	900	Lawrenceville	5:30am/Sun
WPEH-AM WPEH-FM	1420 92.1	Louisville Louisville	7:30pm/Sun 7:30pm/Sun
WQBZ-FM	106.3	Macon	7:00am/Sun
WIHB-FM	96.5	Macon	7:00am/Sun
WIHB-AM	1280	Macon	7:00am/Sun
WMGE-AM	1670	Macon	7:00am/Sun
WMGE-FM WBML-AM	98.1 107.1	Macon Macon	6:00am/Sat 6:00am/Sun
WBML-AM	900	Macon	6:00am/Sun
WFDR-AM	1370	Manchester	7:30am/Sun
WFDR-FM2	97.3 1360	Manchester	7:30am/Sun 6:00am/Sun
WHCG-AM WBMZ-FM	104.9	Metter Metter	6:00am/Sun
WMVG-AM	1450	Milledgeville	7:00am/Sun
WMCG-FM	104.9	Milan	7:00am/Sun
WHKN-FM	94.9	Millen	10am/Sun x
WFAL-FM WMNZ-AM	105.9 1050	Milner Montezuma	6:00am/Sun 8:00am/Sun
WGTJ-AM	1330	Murrayville	6:05am/Sun
WGTJ-FM	97.9	Murrayville	6:05am/Sun
WCOH-AM	1400	Newnan	7:00am/Sat
WSGT-FM WCEH-FM	107.1 98.3	Patterson Pinehurst	7:30am/Sun 6:00am/Sun
WSFB-AM	1490	Quitman	7:00am/Sun
WSFB-FM	99.1	Quitman	7:00am/Sun
WTKS-AM	1290	Savannah	8:00am/Sun
WTKS-FM	97.7	Savannah	8:00am/Sun 7:00am/Sun
WLVH-FM WAEV-FM	101.1 97.3	Savannah Savannah	7:00am/Sun 7:30am/Sun
WYKZ-FM	98.7	Savannah	7:00am/Sun
WSEG-AM	1400	Savannah	6:00am/Sun
WSEG-FM	104.3	Savannah	6:00am/Sun
WSEG-FM2 WSOK-AM	92.7 1230	Hilton Head, SC Savannah	6:00am/Sun 6:30pm/Sun
WSOK-FM	103.5	Savannah	6:30pm/Sun
WPMX-FM	102.9	Statesboro	10:00am/Sun
WPTB-AM	850	Statesboro	10:00am/Sun

C-111 - 11		Affairs Program Af	
Call Letters	Frequency	<u>Market</u>	Local Air Time
WMOG-AM	1490	Brunswick	6:00am/Sun
WBGA-FM	96.3	Brunswick	6:00am/Sun
WGAA-AM WGAA-FM	1340 106.1	Cedartown Cedartown	6:00am/Sat 6:00am/Sat
WCLA-AM	1470	Claxton	8:30am/Sun
WCLA-FM	93.7	Claxton	8:30am/Sun
WGHC-FM	100.3	Clayton	7:00am/Sun
WRWH-AM	1350	Cleveland	5:30pm/Sat 5:30pm/Sat
WRWH-FM WDXQ-FM	93.9 96.7	Cleveland Cochran	8:00am/Sat
WGSY-FM	100.1	Columbus	6:05am/Sun
WSTH-FM	106.1	Columbus	6:05am/Sun
WAGH-FM	101.3	Columbus	6:05am/Sun
WHTY-FM	98.3	Columbus	6:05am/Sun
WVRK-FM WDAK-AM	102.9 540	Columbus Columbus	6:05am/Sun 6:05am/Sun
WJJC-AM	1270	Commerce	6:40am/Sun
WCON-AM	1450	Cornelia	8:00am/Mon
WCON-FM	107.7	Cornelia	8:00am/Mon
WULK-FM	94.7	Crawfordville	5:30am/Sun 7:20am/Sun
WBLJ-AM WYYU-FM	1230 104.5	Dalton Dalton	7:30am/Sun 7:30am/Sun
WDAL-AM	1430	Dalton	7:30am/Sun
WDAL-FM	98.3	Dalton	7:30am/Sun
WMRZ-FM	98.1	Dawson	7:00am/Sun
WDMG-FM	97.9	Douglas	6:00am/Sun
WXJO-AM WXJO-FM	1120 104.5	Douglasville Douglasville	6:00am/Sun 6:00am/Sun
WQZY-FM	95.9	Dublin	5:30am/Sun
WMLT-AM	1330	Dublin	6:00am/Sun
WMLT-FM	96.9	Dublin	6:00am/Sun
WQIL-AM	101.3	Dublin	7:30pm/Sun 7:00pm/Sun
WSGC-FM WSGC-AM	105.3 1400	Elberton Elberton	7:00am/Sun 7:00am/Sun
WLJA-FM	101.1	Ellijay	6:00am/Sun
WPGY-AM	1560	Ellijay	6:00am/Sun
WPGY-FM	105.1	Ellijay	6:00am/Sun
WRDO-FM	96.9	Fitzgerald	6:00am/Sun
WBHB-AM WFVS-FM	1240 104.3	Fitzgerald Ft. Valley	6:00am/Sun 3:00pm/Wed
WDUN-AM	550	Gainesville	7:05am/Sun
WDUN-FM	102.9	Gainesville	7:05am/Sun
WGGA-AM	1240	Gainesville	10:35am/Sun
WGGA-FM	94.5	Gainesville	10.35am/Sun
WFXM-FM WDDK-FM	107.1 103.9	Gordon Greensboro	6:00AM/Sun 5:30am/Sun
WKLY-AM	980	Hartwell	5:30pm/Sun
	cue" Dublic	Affaire Drogram A	ffiliatoe Dago A
'Georgia Fo		Affairs Program A	
	cus" Public Frequency		ffiliates Page 4 Local Air Tim
'Georgia Fo			
<u>'Georgia Fo</u> Call Letters WMCD-FM WWNS-AM	Frequency 107.3 1240	<u>Market</u> Statesboro Statesboro	Local Air Tim 10:00am/Sun 10:00am/Sun
<u>"Georgia Fo</u> Call Letters WMCD-FM WWNS-AM WZBX-FM	Frequency 107.3 1240 106.5	Market Statesboro Statesboro Statesboro	<u>Local Air Tim</u> 10:00am/Sun 10:00am/Sun 10:00am/Sun
<u>'Georgia Fo</u> Call Letters WMCD-FM WWNS-AM WZBX-FM WZQZ-AM	Frequency 107.3 1240 106.5 1180	Market Statesboro Statesboro Statesboro Summerville	Local Air Tim 10:00am/Sun 10:00am/Sun 10:00am/Sun 5:30am/Sat
<u>Georgia Fo</u> Call Letters WMCD-FM WWNS-AM WZBX-FM WZQZ-AM WZQZ-FM	Frequency 107.3 1240 106.5 1180 99.1	Market Statesboro Statesboro Statesboro Summerville Summerville	Local Air Tim 10:00am/Sun 10:00am/Sun 10:00am/Sun 5:30am/Sat 5:30am/Sat
<u>Georgia Fo</u> Call Letters WMCD-FM WWNS-AM WZBX-FM WZQZ-AM WZQZ-FM WXRS-FM	Frequency 107.3 1240 106.5 1180 99.1 100.5	Market Statesboro Statesboro Statesboro Summerville Summerville Swainsboro	Local Air Tim 10:00am/Sun 10:00am/Sun 5:30am/Sat 5:30am/Sat 8:05am/Sun
"Georgia Fo Call Letters WMCD-FM WWNS-AM WZN-FM WZQZ-AM WZQZ-FM WXRS-FM WJAT-AM	Frequency 107.3 1240 106.5 1180 99.1	Market Statesboro Statesboro Statesboro Summerville Summerville	Local Air Tim 10:00am/Sun 10:00am/Sun 10:00am/Sun 5:30am/Sat 5:30am/Sat
<u>Georgia Fo</u> <u>Call Letters</u> WMCD-FM WVNS-AM WZBX-FM WZQZ-AM WZQZ-FM WXRS-FM WJAT-AM WJAT-FM WXRS-AM	Frequency 107.3 1240 106.5 1180 99.1 100.5 800 99.1 1590	Market Statesboro Statesboro Summerville Summerville Swainsboro Swainsboro Swainsboro Swainsboro	Local Air Tim 10:00am/Sun 10:00am/Sun 5:30am/Sat 5:30am/Sat 8:05am/Sun 7:05am/Sun 7:05am/Sun 6:20am/Sun
<u>Georgia Fo</u> <u>Call Letters</u> WMCD-FM WVNS-AM WZBX-FM WZQZ-AM WZQZ-FM WXRS-FM WJAT-AM WJAT-FM WXRS-AM WXRS-FM	Frequency 107.3 1240 106.5 1180 99.1 100.5 800 99.1 1590 1590 100.5	Market Statesboro Statesboro Summerville Swainsboro Swainsboro Swainsboro Swainsboro Swainsboro	Local Air Tim 10:00am/Sun 10:00am/Sun 5:30am/Sat 5:30am/Sat 8:05am/Sun 7:05am/Sun 7:05am/Sun 6:20am/Sun
Georgia Fo Call Letters WMCD-FM WWNS-AM WZBX-FM WZQZ-AM WZQZ-FM WZQZ-FM WJAT-AM WJAT-FM WXRS-AM WXRS-AM WXRS-FM WPAX-AM	Frequency 107.3 1240 106.5 1180 99.1 100.5 800 99.1 1590 100.5 1240	Market Statesboro Statesboro Summerville Swainsboro Swainsboro Swainsboro Swainsboro Swainsboro Thomasville	Local Air Tim 10:00am/Sun 10:00am/Sun 5:30am/Sat 5:30am/Sat 8:05am/Sun 7:05am/Sun 6:20am/Sun 8:03am/Sun 9:00am/Sun
Georgia Fo Call Letters WMCD-FM WWNS-AM WZQZ-AM WZQZ-AM WZQZ-FM WXRS-FM WJAT-FM WJAT-FM WXRS-FM WXRS-AM WPAX-AM WTUF-FM	Frequency 107.3 1240 106.5 1180 99.1 100.5 800 99.1 1590 100.5 1240 106.3	Market Statesboro Statesboro Statesboro Summerville Swainsboro Swainsboro Swainsboro Swainsboro Swainsboro Swainsboro Thomasville	Local Air Tim 10:00am/Sun 10:00am/Sun 5:30am/Sat 8:05am/Sun 7:05am/Sun 6:20am/Sun 8:03am/Sun 9:00am/Sun 9:00am/Sun
<u>Georgia Fo</u> Call Letters WMCD-FM WVDNS-AM WZBX-FM WZQZ-AM WZQZ-AM WZQZ-FM WXRS-FM WJAT-AM WJAT-AM WJAT-AM WJAT-AM WXRS-AM WXRS-FM WPAX-AM WTUF-FM WTUF-FM	Frequency 107.3 1240 106.5 1180 99.1 100.5 800 99.1 1590 100.5 1240 106.3 107.1	Market Statesboro Statesboro Summerville Swainsboro Swainsboro Swainsboro Swainsboro Thomasville Thomasville	Local Air Tim 10:00am/Sun 10:00am/Sun 5:30am/Sat 8:05am/Sun 7:05am/Sun 7:05am/Sun 8:03am/Sun 9:00am/Sun 9:00am/Sun
Georgia Fo Call Letters WMCD-FM WWNS-AM WZQX-FM WZQZ-FM WZQZ-FM WZQZ-FM WZQZ-FM WZQZ-FM WZQZ-FM WZQZ-FM WZQX-AM WJAT-AM WPAX-AM WTWF-FM WGMY-FM	Frequency 107.3 1240 106.5 1180 99.1 100.5 800 99.1 1590 100.5 1240 1240 106.3 107.1 1240	Market Statesboro Statesboro Statesboro Summerville Swainsboro Swainsboro Swainsboro Swainsboro Thomasville Thomasville Thomasville Thomasville	Local Air Tim 10:00am/Sun 10:00am/Sun 5:30am/Sat 8:05am/Sun 7:05am/Sun 6:20am/Sun 8:03am/Sun 9:00am/Sun 9:00am/Sun 5:30am/Sun
Georgia Fo Call Letters WMCD-FM WWNS-AM WWNS-AM WZDZ-FM WZOZ-FM WXRS-FM WXRS-FM WXRS-FM WXRS-FM WXRS-FM WXRS-FM WTU-F-M WGMY-FM WTW-AM WTWA-AM WTWA-FM WTWA-FM	Frequency 107.3 1240 106.5 1180 99.1 100.5 800 99.1 1590 100.5 1240 106.3 107.1	Market Statesboro Statesboro Summerville Swainsboro Swainsboro Swainsboro Swainsboro Thomasville Thomasville	Local Air Tim 10:00am/Sun 10:00am/Sun 5:30am/Sat 5:30am/Sat 8:05am/Sun 7:05am/Sun 7:05am/Sun 8:03am/Sun 9:00am/Sun 9:00am/Sun 7:00am/Sun
Georgia Eo Call Letters WMCD-FM WWNS-AM WZBX-FM WZOZ-FM WZOZ-FM WZOZ-FM WXRS-FM WXRS-FM WXRS-FM WXRS-FM WXRS-FM WXRS-FM WTU-FFM WTWA-FM WTWA-FM WTWA-FM WTWA-FM WTWA-FM	Frequency 107.3 1240 106.5 1180 99.1 100.5 800 99.1 1590 100.5 1240 106.3 107.1 1240 104.9 101.7 1590	Market Statesboro Statesboro Statesboro Summerville Swainsboro Swainsboro Swainsboro Swainsboro Swainsboro Swainsboro Thomasville Thomasville Thomason Thomson Thomson Thomson Thomson	Local Air Tim 10:00am/Sun 10:00am/Sun 5:30am/Sat 5:30am/Sat 8:05am/Sun 7:05am/Sun 8:03am/Sun 9:00am/Sun 9:00am/Sun 7:30am/Sun 5:30am/Sat 6:30am/Sun
Georgia Fo Call Letters WMCD-FM WWNS-AM WZBX-FM NZQZ-FM NZQZ-FM NZQZ-FM NZAF-FM NXRS-FM NJAT-AM WTAF-FM WTWA-AM WTWA-FM NTWA-AM WTWA-FM NTWA-AM WTHO-FM WTGA-AM	Frequency 107.3 1240 106.5 1180 99.1 100.5 800 99.1 1590 100.5 1240 106.3 107.1 1240 106.3 107.1 1249 101.7	Market Statesboro Statesboro Summerville Swainsboro Swainsboro Swainsboro Swainsboro Thomasville Thomasville Thomasville Thomson Thomson Thomson Thomson Thomaston	Local Air Tim 10:00am/Sun 10:00am/Sun 5:30am/Sat 8:05am/Sun 7:05am/Sun 6:20am/Sun 8:03am/Sun 9:00am/Sun 9:00am/Sun 5:30am/Sat 6:30am/Sun 6:00am/Sun
Georgia Eo Call Letters WMCD-FM WWNS-AM WZDX-FM WZOZ-FM WZOZ-FM WZOZ-FM WZOZ-FM WZOZ-FM WZOZ-FM WZOZ-FM WZOZ-FM WZOZ-FM WZOZ-FM WTO-FM WTWA-AM WTWA-FM WTWA-FM WTWA-FM WTWA-FM WTGA-AM WTGA-FM WTG-FM	Frequency 107.3 1240 106.5 800 99.1 1550 100.5 1240 106.3 107.1 1240 106.3 107.1 1590 101.7 1590 101.7 1590 101.7 1590 104.3 105.4 106.3 107.3 105.4 106.5 106.3 107.1 106.3 107.7 106.3 107.7 107.7 106.3 107.7 107.7 106.3 107.7 107.7 106.3 107.7 107.7 106.3 107.7 107.5 10	Market Statesboro Statesboro Statesboro Summerville Summerville Swainsboro Swainsboro Swainsboro Swainsboro Thomasville Thomasville Thomasville Thomasville Thomason Thomson Thomson Thomason Thomaston Thomaston Thomaston	Local Air Tim 10:00am/Sun 10:00am/Sun 5:30am/Sat 5:30am/Sat 8:05am/Sun 7:05am/Sun 7:05am/Sun 8:03am/Sun 9:00am/Sun 9:00am/Sun 6:30am/Sun 6:30am/Sun 6:00am/Sun
Georgia Eo Call Letters WMCD-FM WWNS-AM WZDZ-FM WZOZ-FM WZOZ-FM WZOZ-FM WZAS-FM WXRS-FM WXRS-FM WXRS-FM WXRS-FM WXRS-AM WXRS-AM WXRS-AM WXRS-AM WXRS-AM WXRS-AM WXRS-FM WTU-FFM WTM-FM WTGA-FM WTGA-FM WTGA-FM WTGA-FM WTGA-FM	Frequency 107.3 1240 106.5 1180 99.1 100.5 800 99.1 1590 100.5 1240 106.3 107.1 1240 104.9 101.7 1590 104.9 101.1 1590 105.7	Market Statesboro Statesboro Summerville Swainsboro Swainsboro Swainsboro Swainsboro Thomasville Thomasville Thomasville Thomason Thomson	Local Air Tim 10:00am/Sun 10:00am/Sun 5:30am/Sat 5:30am/Sat 8:05am/Sun 7:05am/Sun 8:03am/Sun 9:00am/Sun 5:30am/Sun 5:30am/Sat 6:30am/Sun 6:00am/Sun 8:00am/Sun 8:00am/Sun
Georgia Fo Call Letters WMCD-FM WWNS-AM WZDX-FM WZDX-FM WZQZ-FM WZQZ-FM WZAS-FM WJAT-AM WJAT-AM WJAT-AM WTAF-FM WFAX-AM WTWA-FM WTWA-FM WTHO-FM WTGA-FM WTGA-FM WFFM-FM	Erequency 107.3 1240 106.5 1800 99.1 1590 100.5 800 102.5 103.5 104.0 104.1 105.1 1240 104.1 101.7 1590 101.1 107.5 105.3	Market Statesboro Statesboro Statesboro Summerville Summerville Swainsboro Swainsboro Swainsboro Swainsboro Swainsboro Swainsboro Swainsboro Swainsboro Swainsboro Swainsboro Thomasville Thomasville Thomasville Thomason Thomson Thomson Thomaston Thomaston Thomaston Tifton Tifton Tioccoa	Local Air Tim 10:00am/Sun 10:00am/Sun 5:30am/Sat 5:30am/Sat 8:05am/Sun 7:05am/Sun 8:05am/Sun 8:03am/Sun 9:00am/Sun 5:30am/Sat 6:30am/Sun 6:00am/Sun 8:00am/Sun 6:00am/Sun
Georgia Eo Call Letters WMCD-FM WWNS-AM WZDX-FM WZOZ-FM WZOZ-FM WZOZ-FM WZOZ-FM WXRS-FM WXRS-FM WXRS-FM WXRS-FM WTWA-FM WTWA-FM WTWA-FM WTWA-FM WTWA-FM WTWA-FM WTWA-FM WTGA-AM WTGA-AM WFR-FM	Frequency 107.3 1240 106.5 1180 99.1 100.5 800 99.1 1590 100.5 1240 106.3 107.1 1240 104.9 101.7 1590 104.9 101.1 1590 105.7	Market Statesboro Statesboro Statesboro Summerville Swainsboro Swainsboro Swainsboro Swainsboro Swainsboro Swainsboro Thomasville Thomasville Thomasville Thomason Thomson	Local Air Tim 10:00am/Sun 10:00am/Sun 5:30am/Sat 5:30am/Sat 8:05am/Sun 7:05am/Sun 8:03am/Sun 9:00am/Sun 5:30am/Sun 5:30am/Sat 6:30am/Sun 6:00am/Sun 8:00am/Sun 8:00am/Sun
Georgia Eo Call Letters WMCD-FM WWNS-AM WZDZ-FM NZQZ-FM NZQZ-FM WZQZ-FM WXRS-FM WJAT-AM WJAT-AM WJAT-AM WJAT-AM WTUF-FM WTW-FM WTW-A-M WTU-FM WTW-A-M WTW-FM WTG-AM WTG-FM	Erequency 107.3 1240 106.5 1180 99.1 100.5 800 99.1 1590 100.5 1240 106.3 107.1 1240 104.9 101.7 1590 107.5 105.7 630 93.1	Market Statesboro Statesboro Statesboro Summerville Summerville Swainsboro Swainsboro Swainsboro Swainsboro Swainsboro Swainsboro Swainsboro Swainsboro Swainsboro Swainsboro Thomasville Thomasville Thomasville Thomason Thomson Thomson Thomaston Thomaston Thomaston Tifton Tifton Tioccoa	Local Air Tim 10:00am/Sun 10:00am/Sun 5:30am/Sat 5:30am/Sat 8:05am/Sun 7:05am/Sun 8:03am/Sun 9:00am/Sun 9:00am/Sun 6:30am/Sat 6:30am/Sun 6:00am/Sun 6:00am/Sun 6:00am/Sun 6:00am/Sun 6:00am/Sun
Georgia Eo Call Letters WMCD-FM WWNS-AM WZDZ-FM WZOZ-FM WZOZ-FM WZOZ-FM WZAS-FM WXRS-FM WXRS-FM WXRS-FM WXRS-FM WXRS-FM WTU-FM WTW-AM WTW-AM WTW-AM WTGA-FM	Erequency 107.3 1240 106.5 1180 99.1 100.5 800 99.1 1590 100.5 1240 106.3 107.1 1590 104.9 104.9 104.9 104.9 104.9 104.9 105.7 630 93.1 910 105.3	Market Statesboro Statesboro Summerville Swainsboro Swainsboro Swainsboro Swainsboro Swainsboro Thomasville Thomasville Thomasville Thomason Thomson T	Local Air Tim 10:00am/Sun 10:00am/Sun 5:30am/Sat 8:55am/Sun 7:05am/Sun 7:05am/Sun 8:03am/Sun 9:00am/Sun 9:00am/Sun 5:30am/Sat 6:30am/Sun 8:00am/Sun 8:00am/Sun 6:00am/Sun 6:00am/Sun 6:00am/Sun 6:00am/Sun 8:00am/Sun 8:00am/Sun 8:00am/Sun
Georgia Eo Call Letters WMCD-FM WWNS-AM WZDX-FM WZOZ-FM WZQZ-FM WZQZ-FM WZQZ-FM WZQZ-FM WZQZ-FM WZQZ-FM WZQZ-FM WZQZ-FM WZQZ-FM WZQZ-FM WZQZ-FM WZQZ-FM WZQZ-FM WTA-AM WTWA-AM WTWA-FM WTWA-FM WTWA-FM WTQA-FM WTGA-FM WTF-FM WNEG-AM WNEG-FM WNEG-FM WNEG-FM WNEG-FM WNEG-FM WNEG-FM WNEG-FM WNEG-FM WNEG-FM WNEG-FM WNEG-FM WNEG-FM WNEG-FM WNEG-FM WND-FM WLOV-FM WLOV-FM	Erequency 107.3 1240 106.5 800 99.1 1590 100.5 800 100.5 1590 100.5 100.7 1240 106.3 107.1 1240 101.7 1590 101.7 105.7 10	Market Statesboro Statesboro Statesboro Summerville Summerville Swainsboro Swainsboro Swainsboro Swainsboro Swainsboro Swainsboro Swainsboro Swainsboro Swainsboro Swainsboro Swainsboro Swainsboro Swainsboro Thomasville Thomasville Thomasville Thomason Thomson Thomson Thomasto	Local Air Tim 10:00am/Sun 10:00am/Sun 5:30am/Sat 5:30am/Sat 8:05am/Sun 7:05am/Sun 9:00am/Sun 9:00am/Sun 9:00am/Sun 9:00am/Sun 6:30am/Sat 6:30am/Sat 6:00am/Sun 8:00am/Sun 8:00am/Sun 8:00am/Sun 8:00am/Sun 8:00am/Sun 8:00am/Sun 8:00am/Sun 8:00am/Sun 8:00am/Sun 8:00am/Sun 8:05am/Sun 8:05am/Sun
Georgia Eo Call Letters WMCD-FM WWNS-AM WZDX-FM WZOZ-AM WZOZ-AM WZOZ-FM WXRS-FM WXRS-FM WXRS-FM WXRS-FM WXRS-FM WTWA-FM WTWA-FM WTWA-FM WTWA-FM WTWA-FM WTWA-FM WTWA-FM WTWA-FM WTGA-AM WTGA-AM WTGA-AM WFR-FM WRG-GAM WNRG-FM WRG	Erequency 107.3 1240 106.5 99.1 100.5 800 99.1 1590 100.5 1240 106.3 107.1 1240 104.9 107.5 105.7 630 93.1 910 970 105.3 1370 95.3	Market Statesboro Statesboro Statesboro Summerville Swainsboro Swainsboro Swainsboro Swainsboro Swainsboro Swainsboro Swainsboro Swainsboro Swainsboro Swainsboro Thomasville Thomasville Thomasville Thomson Thomson Thomson Thomston Thomston Thomston Thomaston Thomaston Thomaston Thomaston Thomaston Tifton Tifton Tifton Tifton Tifton Tifton Tifton Tifton Soccoa Valdosta Vidalia Vidalia Vidalia	Local Air Tim 10:00am/Sun 10:00am/Sun 5:30am/Sat 5:30am/Sat 8:05am/Sun 7:05am/Sun 8:03am/Sun 9:00am/Sun 9:00am/Sun 6:00am/Sun
Georgia Eo Call Letters WMCD-FM WWNS-AM WZDX-FM NZQZ-FM NZQZ-FM NZQZ-FM WXRS-FM WJAT-AM WJAT-FM WXRS-FM WJAT-AM WTUF-FM WTUF-FM WTU-FM	Erequency 107.3 1240 106.5 1800 99.1 1950 100.5 800 100.5 100.5 100.5 100.5 100.5 100.7 10240 104.3 107.1 1240 104.7 1590 101.7 1590 93.1 910 970 95.3 1370 95.3	Market Statesboro Statesboro Statesboro Summerville Summerville Swainsboro Thomasville Thomasville Thomason Th	Local Air Tim 10:00am/Sun 10:00am/Sun 5:30am/Sat 5:30am/Sat 8:05am/Sun 7:05am/Sun 7:05am/Sun 8:03am/Sun 9:00am/Sun 9:00am/Sun 5:30am/Sat 6:30am/Sun 6:00am/Sun 6:00am/Sun 8:00am/Sun 6:00am/Sun 8:00am/Sun 6:00am/Sun 8:05am/Sun 8:05am/Sun 8:05am/Sun 8:05am/Sun 8:05am/Sun 8:05am/Sun 8:05am/Sun 8:05am/Sun 8:05am/Sun 8:05am/Sun 8:05am/Sun 8:05am/Sun 8:05am/Sun
Georgia Eo Call Letters WMCD-FM WWNS-AM WZDX-FM WZOZ-FM WZOZ-FM WZOZ-FM WZOZ-FM WXRS-FM WXRS-FM WXRS-FM WXRS-FM WXRS-FM WTU-FM WTWA-AM WTWA-AM WTWA-FM WTWA-FM WTWA-FM WTWA-FM WTGA-AT WTGA-AT WTGA-FM WTGA-FM WTGA-FM WTGA-FM WTGA-FM WNRG-FM WNRG-FM WNRG-FM WNRG-FM WNCO-FM WLOV-FM WLOV-FM WLOV-FM WLOV-FM WLOV-FM WLOV-FM WLOV-FM	Erequency 107.3 1240 106.5 800 99.1 1590 100.5 1240 106.3 1240 106.3 107.1 1240 106.3 107.1 1240 106.3 107.1 1590 107.5 105.7 630 93.1 910 970 970 97.7 1230	Market Statesboro Statesboro Statesboro Summerville Summerville Swainsboro Swainsboro Swainsboro Swainsboro Swainsboro Swainsboro Swainsboro Swainsboro Swainsboro Swainsboro Thomasville Thomasville Thomasville Thomason Thomast	Local Air Tim 10:00am/Sun 10:00am/Sun 5:30am/Sat 8:05am/Sun 7:05am/Sun 7:05am/Sun 8:03am/Sun 9:00am/Sun 9:00am/Sun 9:00am/Sun 6:00am/Sun
Georgia Eo Call Letters WMCD-FM WWNS-AM WZDZ-FM WZQZ-F	Frequency 107.3 1240 106.5 180 99.1 100.5 800 99.1 1550 100.5 100.5 1240 104.9 101.1 1240 104.9 101.1 1550 105.7 630 970 105.3 97.7 1230 1240 1370 95.3 97.7 1230 14400	Market Statesboro Statesboro Summerville Swainsboro Swainsboro Swainsboro Swainsboro Swainsboro Thomasville Thomasville Thomasville Thomasville Thomason Thomaston Thomaston Thomaston Thomaston Thomaston Thomaston Tifton Tifton Toccoa Vidalia Vidalia Washington Wastoross Waycross	Local Air Tim 10:00am/Sun 10:00am/Sun 5:30am/Sat 8:53am/Sun 7:05am/Sun 7:05am/Sun 8:03am/Sun 9:00am/Sun 9:00am/Sun 9:00am/Sun 6:00am/Sun
Georgia Eo Call Letters WMCD-FM WWNS-AM WZDX-FM WZOZ-FM WZOZ-FM WZOZ-FM WZOZ-FM WZOZ-FM WZOZ-FM WZOZ-FM WZOZ-FM WZOZ-FM WZOZ-FM WZOZ-FM WTO-FM WTO-FM WTWA-AM WTWA-FM WTGA-AM WTGA-AM WTGA-FM WTGA-AM WTGA-FM WTGA-FM WTGA-FM WTGA-FM WTGA-FM WTGA-FM WTGA-FM WTGA-FM WTGA-FM WTG-FM WNCF-FM WWDF-FM WUOY-FM WUOY-FM WUOY-FM WUOY-FM WUOY-FM WUOY-FM WUOY-FM WUOY-FM WUOY-FM WATX-AM	Erequency 107.3 1240 106.5 800 99.1 1590 100.5 1240 106.3 1240 106.3 107.1 1240 106.3 107.1 1240 106.3 107.1 1590 107.5 105.7 630 93.1 910 970 970 97.7 1230	Market Statesboro Statesboro Statesboro Summerville Summerville Swainsboro Swainsboro Swainsboro Swainsboro Thomasville Thomasville Thomasville Thomasville Thomasville Thomason Thomson Thomson Thomson Thomaston Thoma	Local Air Tim 10:00am/Sun 10:00am/Sun 5:30am/Sat 8:05am/Sun 7:05am/Sun 7:05am/Sun 8:03am/Sun 9:00am/Sun 9:00am/Sun 9:00am/Sun 6:00am/Sun
Georgia Eo Call Letters WMCD-FM WWNS-AM WZDZ-FM WZOZ-FM WZQZ-FM WZZ-FM WZQZ-FM WZQZ-FM WZQZ-FM WZQZ-FM WZZ-FZ WZ	Frequency 107.3 1240 106.5 800 99.1 1180 99.1 100.5 800 100.5 1240 106.3 107.1 1240 104.7 1050 101.7 1590 101.7 1057 630 93.1 970 977 1230 1490 107.5	Market Statesboro Statesboro Statesboro Summerville Summerville Swainsboro Swainsboro Swainsboro Swainsboro Swainsboro Swainsboro Swainsboro Swainsboro Swainsboro Swainsboro Swainsboro Swainsboro Swainsboro Thomasville Thomasville Thomasville Thomason Tho	Local Air Tim 10:00am/Sun 10:00am/Sun 5:30am/Sat 5:30am/Sat 8:05am/Sun 7:05am/Sun 9:00am/Sun 9:00am/Sun 9:00am/Sun 6:30am/Sat 6:30am/Sun 6:00am/Sun 6:00am/Sun 8:05am/Sun 6:30am/Sun 6:00am/Sun 6:30am/Sun
Georgia Eo Call Letters WMCD-FM WWNS-AM WWS2X-FM WZ0Z-FM WZ0Z-FM WZ0Z-FM WXC2-FM WXC2-FM WXC2-FM WXC2-FM WXR2-FM WXRS-FM WXRS-FM WXRS-AM WTW-FM WTWA-FM WTGA-AM WFG-AM WVOP-FM WLOV-FM WLOV-FM WLOV-FM WLOV-FM WLOV-FM WLOV-AM WVPY-AM WVPY-AM WVPY-AM WVPY-AM WVPY-AM WVP-FM WYTX-FM WWWR-FM WYTX-AM WVP-FM	Erequency 107.3 1240 106.5 1800 99.1 100.5 800 99.1 106.3 107.1 1240 106.3 107.1 1240 106.7 630 93.1 910 970 105.3 97.7 1230 1490 107.5 96.3 1007.5 96.3 100.1	Market Statesboro Statesboro Statesboro Summerville Summerville Swainsboro Swainsboro Swainsboro Swainsboro Swainsboro Swainsboro Swainsboro Swainsboro Swainsboro Thomasville Thomasville Thomasville Thomson	Local Air Tim 10:00am/Sun 10:00am/Sun 5:30am/Sat 8:05am/Sun 7:05am/Sun 7:05am/Sun 9:00am/Sun 9:00am/Sun 9:00am/Sun 6:00am/Sun
Georgia Eo Call Letters WMCD-FM WWNS-AM WZDZ-FM WZOZ-AM WZOZ-FM WZOZ-FM WXRS-FM WATA-FM WXRS-FM WXRS-FM WXRS-FM WXRS-FM WTU-FM WTU-FM WTU-FM WTU-FM WTU-FM WTU-FM WTU-FM WTU-FM WTU-FM WTU-FM WTU-FM WTU-FM WTU-FM WTU-FM WTGA-AM WTU-FM WTGA-AM WTGA-AM WTGA-AM WTGA-AM WTGA-AM WTGA-AM WTGA-AM WTGA-AM WTGA-AM WRG-FM WRG-FM WUO-FM WUO-FM WUO-FM WUO-FM WUO-FM WUO-FM WUO-FM WUO-FM WUO-FM WUO-FM WUO-FM WUO-FM WUO-FM WAX-AM WRUA-AM WRUA-AM WRUA-AM WRUA-AM WRUA-FM WRUA-	Frequency 107.3 1240 106.5 180 99.1 100.5 800 99.1 1590 100.5 1240 106.3 107.1 1240 104.9 101.1 1590 105.7 630 97.1 105.3 97.7 1230 14490 96.3 100.1 1600.1 1603.7	Market Statesboro Statesboro Statesboro Summerville Summerville Swainsboro Statesboro St	Local Air Tim 10:00am/Sun 10:00am/Sun 5:30am/Sat 5:30am/Sat 8:05am/Sun 7:05am/Sun 7:05am/Sun 8:03am/Sun 9:00am/Sun 9:00am/Sun 5:30am/Sat 6:30am/Sun 6:00am/Sun 8:03am/Sun 6:00am/Sun 8:05am/Sun 8
Georgia Eo Call Letters WMCD-FM WWNS-AM WZDZ-FM WZOZ-FM WZOZ-FM WZOZ-FM WZAZ-AM WZOZ-AM WZOZ-AM WAZO-AM WAZO-AM WZOZ-AM WAZA-AM WTUF-FM WTWA-AM WTWA-FM WFG-AM WVOP-FM WUOF-FM WAYX-XAM WAYX-SAM WAYX-SAM WOY-X-SA WOY-X-SA	Frequency 107.3 1240 106.5 800 99.1 1055 106.3 107.40 100.5 100.5 100.5 100.6 1240 106.3 107.1 1240 104.7 1590 101.7 105.3 90 97.0 90.3 910 97.7 1230 1490 100.1 1600 103.7 100.9	Market Statesboro Statesboro Statesboro Summerville Summerville Swainsboro Swainsboro Swainsboro Thomasville Thomasville Thomasville Thomasville Thomason Thomson Thomson Thomson Thomson Thomson Thomson Thomaston Washington	Local Air Tim 10:00am/Sun 10:00am/Sun 5:30am/Sat 5:30am/Sat 8:05am/Sun 7:05am/Sun 9:00am/Sun 9:00am/Sun 9:00am/Sun 9:00am/Sun 6:00am/Sun 6:00am/Sun 6:00am/Sun 6:30am/Sun 6:00am/Sun 6:30am/Sun
Georgia Eo Call Letters WMCD-FM WWNS-AM WZ0Z-FM WZ0Z-FM WZ0Z-FM WZ0Z-FM WX72-FM WX72-FM WXRS-FM WAR-FM WXRS-FM WXRS-FM WXRS-AM WTUF-FM WTWA-AM WTWA-FM WTWA-FM WTWA-FM WTGA-AM WTGA-AM WTGA-AM WTGA-AM WOP-FM WOOP-FM WOVOP-FM WOVOP-FM WOVOP-FM WIOV-FM WIZX-AM WRVCA-AM WIOV-FM WVOP-FM WIOV-FM WIZV-FM WIZV-FM WIZV-FM WIZV-FM WIZV-FM WIZV-FM WIZV-FM WIZV-FM WIZVZ-FM WIZVZ-FM WIZVZ-FM <tr< td=""><td>Frequency 107.3 1240 106.5 99.1 100.5 800 99.1 1550 100.5 100.5 100.5 100.5 101.7 1240 104.9 101.1 1590 101.7 105.7 630 97.0 105.3 1370 105.3 1320 1490 107.5 105.3 1320 1490 107.5 153.1 100.1 16600 103.7 100.1 16600 103.7 1310</td><td>Market Statesboro Statesboro Statesboro Summerville Swainsboro Swainsboro Swainsboro Swainsboro Swainsboro Swainsboro Swainsboro Swainsboro Swainsboro Swainsboro Thomasville Thomasville Thomson Thomaston Thomson Th</td><td>Local Air Tim 10:00am/Sun 10:00am/Sun 5:30am/Sat 8:53am/Sun 7:05am/Sun 8:03am/Sun 9:00am/Sun 9:00am/Sun 9:00am/Sun 5:30am/Sun 6:00am/Sun 6:00am/Sun 6:00am/Sun 6:00am/Sun 6:00am/Sun 6:00am/Sun 6:00am/Sun 6:30am/Sun</td></tr<>	Frequency 107.3 1240 106.5 99.1 100.5 800 99.1 1550 100.5 100.5 100.5 100.5 101.7 1240 104.9 101.1 1590 101.7 105.7 630 97.0 105.3 1370 105.3 1320 1490 107.5 105.3 1320 1490 107.5 153.1 100.1 16600 103.7 100.1 16600 103.7 1310	Market Statesboro Statesboro Statesboro Summerville Swainsboro Swainsboro Swainsboro Swainsboro Swainsboro Swainsboro Swainsboro Swainsboro Swainsboro Swainsboro Thomasville Thomasville Thomson Thomaston Thomson Th	Local Air Tim 10:00am/Sun 10:00am/Sun 5:30am/Sat 8:53am/Sun 7:05am/Sun 8:03am/Sun 9:00am/Sun 9:00am/Sun 9:00am/Sun 5:30am/Sun 6:00am/Sun 6:00am/Sun 6:00am/Sun 6:00am/Sun 6:00am/Sun 6:00am/Sun 6:00am/Sun 6:30am/Sun
Georgia Eo Call Letters WMCD-FM WWNS-AM WZOZ-FM WYRS-AM WYRF-FM WTWA-FM WTWA-FM WTWA-FM WTGA-FM WTFH-FM WREG-AM WVOP-FM WUOV-FM WWUP-FM WVOP-AM WVOP-AM WVOP-AM WVOP-AM WVOP-FM WLOVAAM WRVA-FM WVDF-FM WVOP-FM WLOV-AM WRVZ-FM WPUP-FM WZX-FM WPUP-FM WZX-FM WCM-FM WZX-FM	Frequency 107.3 1240 106.5 800 99.1 100.5 800 10240 106.3 107.1 1240 106.3 107.1 107.1 107.5 105.7 630 93.1 970 105.3 1370 95.3 1370 95.7 1230 1490 107.5 96.3 100.1 1600.1 103.7 100.9 1310 192.1	Market Statesboro Statesboro Statesboro Statesboro Swainsboro Swainsboro Swainsboro Swainsboro Swainsboro Swainsboro Swainsboro Swainsboro Swainsboro Swainsboro Swainsboro Swainsboro Thomasville Thomasville Thomasville Thomason Thomson Thomason T	Local Air Tim 10:00am/Sun 10:00am/Sun 5:30am/Sat 5:30am/Sat 8:05am/Sun 7:05am/Sun 9:00am/Sun 9:00am/Sun 9:00am/Sun 5:30am/Sat 6:30am/Sun 6:00am/Sun 8:05am/Sun 6:00am/Sun 6
Georgia Eo Call Letters WMCD-FM WWNS-AM WZ0Z-FM WZ0Z-FM WZ0Z-FM WZ0Z-FM WX72-FM WX72-FM WXRS-FM WAR-FM WXRS-FM WXRS-FM WXRS-AM WTUF-FM WTWA-AM WTWA-FM WTWA-FM WTWA-FM WTGA-AM WTGA-AM WTGA-AM WTGA-AM WOP-FM WOVOP-AM WLOV-FM WUOVF-FM WWVOP-FM WWVOP-FM WWVOP-FM WVOP-AM WLOV-FM WZVA-FM WZVA-FM WZVA-FM WZVA-FM WZVA-FM WZVA-FM WZVA-FM WZVA-FM WZVZ-FM WZX-FM WZX-FM WZX-FM WZX-FM	Frequency 107.3 1240 106.5 99.1 100.5 800 99.1 1550 100.5 100.5 100.5 100.5 101.7 1240 104.9 101.1 1590 101.7 105.7 630 97.0 105.3 1370 105.3 1320 1490 107.5 105.3 1320 1490 107.5 153.1 100.1 16600 103.7 100.1 16600 103.7 1310	Market Statesboro Statesboro Statesboro Summerville Swainsboro Swainsboro Swainsboro Swainsboro Swainsboro Swainsboro Swainsboro Swainsboro Thomasville Thomasville Thomasville Thomson Thomson Thomston Thomson Thomston Thomston Thomston Thomston Thomston Thomston Thomaston Thomston Thomston Thomston Thomston Thomston Thomston Thomston Thomston Thomston Thomston Thomston Swainston Washington Was	Local Air Tim 10:00am/Sun 10:00am/Sun 5:30am/Sat 8:53am/Sun 7:05am/Sun 6:20am/Sun 9:00am/Sun 9:00am/Sun 9:00am/Sun 5:30am/Sun 6:00am/Sun 6:00am/Sun 6:00am/Sun 6:00am/Sun 6:00am/Sun 6:00am/Sun 6:00am/Sun 6:30am/Sun

CONTINUED NEXT PAGE

John Clark's 'Georgia Focus' Public Affairs Program– Cliff Meidl media Tour June 2019 - 58 Radio Affiliates

GIVIN Georgia News Network

"Georgia Focus Extra" Affiliates

Call Letters	Frequency	<u>Market</u>
WGEX-FM	97.3	Albany
WOBB-FM	100.3	Albany
WJIZ-FM	96.3	Albany
WJYZ-AM	960	Albany
WGST-AM	640	Atlanta
WWLG-FM	96.7	Atlanta
WWPW-FM	96.1	Atlanta
WUBL-FM	94.9	Atlanta
WRDA-FM	105.7	Atlanta
WQGA-FM	103.3	Brunswick
WYNR-FM	102.5	Brunswick
WGIG-AM	1440	Brunswick
WMOG-AM	1490	Brunswick
WBGA-FM	96.3	Brunswick
WGAA-AM	1340	Cedartown
WGAA-FM	106.1	Cedartown
WGSY-FM	100.1	Columbus
WSTH-FM	106.1	Columbus
WAGH-FM	101.3	Columbus
WHTY-FM	98.3	Columbus
WVRK-FM	102.9	Columbus
WDAK-AM	540	Columbus
WULK-FM	94.7	Crawfordville
WBLJ-AM	1230	Dalton
WYYU-FM	104.5	Dalton
WDAL-AM	1430	Dalton
WDAL-FM	98.3	Dalton
WMRZ-FM	98.1	Dawson
WDMG-FM	97.9	Douglas
WRDO-FM	96.9	Fitzgerald
WBHB-AM	1240	Fitzgerald
WFVS-FM	104.3	Ft. Valley
WDDK-FM	103.9	Greensboro
WHJD-AM	920	Hazlehurst
WHJD-FM	105.9	Hazlehurst
WTRP-AM	620	LaGrange
WHKN-FM	94.9	Millen
WSGT-FM	107.1	Patterson

Local Air Time 7:00am/Sun 7:00am//Sun 6:00am/Sun 7:00am/Sun 6:30am/Sun 7:00am/Sun 6:00am/Sun 5:00am/Sun 7:00am/Sun 6:00am/Sun 6:00pm/Sun 6:00am/Sun 6:00am/Sun 6:00am/Sun 6:27am/Sun 6:27am/Sun 7:00am/Sun 7:00am/Sun 6:00am/Sun 6:00am/Sun 7:00am/Sun 6:00am/Sun 5:30am/Sun 7:30am/Sun 7:30am/Sun 7:30am/Sun 7:30am/Sun 7:00am/Sun 6:00am/Sun 6:00am/Sun 6:00am/Sun 3:25pm/Wed 5:30am/Sun 6:00am/Sun 6:00am/Sun 5:55am/Sun 10am/Sun 7:15am/Sun

Page 2 <u>Call Letters</u>	Frequency	<u>Market</u>	Local Air Time
WSOK-AM	1230	Savannah	6:25am/Sun
WSOK-FM	101.1	Savannah	6:25am/Sun
WTKS-AM	1290	Savannah	8:00am/Sun
WTKS-FM	97.7	Savannah	8:00am/Sun
WAEV-FM	97.3	Savannah	7:30am/Sun
WLVH-FM	101.1	Savannah	6:25am/Sun
WYKZ-FM	98.7	Savannah	7:00am/Sun
WSEG-AM	1400	Savannah	6:00am/Sun
WPMX-FM	102.9	Statesboro	10:00am/Sun
WPTB-AM	850	Statesboro	10:00am/Sun
WMCD-FM	107.3	Statesboro	10:00am/Sun
WWNS-AM	1240	Statesboro	10:00am/Sun
WZBX-FM	106.5	Statesboro	10:00am/Sun
WXRS-FM	100.5	Swainsboro	8:30am/Sun
WJAT-AM	800	Swainsboro	5:03am/Sat
WJAT-FM	99.1	Swainsboro	7:03am/Sat
WGMY-FM	107.1	Thomasville	7:00am/Sun
WWUF-FM	97.7	Waycross	7:15am/Sun
WCJM-FM	100.9	West Point	12noon/Sun
WPCH-AM	1310	West Point	6:30a/11a Sun

58 Affiliates as of 6/1/19

Broadcast days & time subject to change.

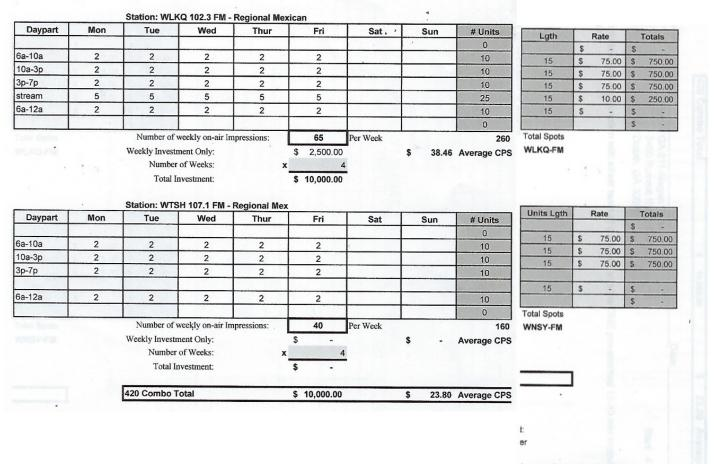


RADIO- Start date 4-1-2019 End date 4-30-2019

Regional Mexican Station 'LA RAZA' WLKQ 102.3FM and

WTSH 107.1 FM

- Includes weekly promotion with street team at construction Sites- One pre recorded 15-30 minute interview to air in Sunday morning community affairs



day morning community affairs T FESTIVAL-16TH ANNUAL FIESTA MEXICANA)

WLKQ 102.3 260 Total Spots

WTSH 107.1 160 Total Spots

TV PROGRAMMING

- 4 weeks in the outer markets (increased over just 2 weeks in past years
- 2 extra weeks throughout the whole state by removing weekends
- Hispanic market schedule for 8/11 does include the weekend because of August 11, falling on a Sunday
- 1x/day on WAGA-TV for the full month of April
- Increased a few spots in most markets
- Continued 20% preemptable bonuses

January 2019 - Radio Spots: - TV Spots:	1,964 374	\$64,158.30 \$69,435.00
February 2019 - Radio Spots: - TV Spots:	1,574 381	\$77,371.30 \$70,171.00
<u>March 2019</u> - Radio Spots: - TV Spots:	1,835 351	\$91,524.90 \$65,775.00
Total Spots	6,479	\$438,435.50
April 2019 - Radio Spots: - TV Spots:	1,544 707	\$92,198.90 \$117,322.00
<u>May 2019</u> - Radio Spots: - TV Spots:	2,189 636	\$107,811.90 \$84,954.00
June 2019 - Radio Spots: - TV Spots:	1,835 700	\$105,845.80 \$88,675.00
Total Spots	7,611	\$596,807.60
		Continued next page

July 2019 - Radio Spots: - TV Spots:	1,671 605	\$74,370.30 \$114,724.00
August 2019 - Radio Spots: - TV Spots:	1,777 613	\$100,367.30 \$117,072.00
September 2019 - Radio Spots: - TV Spots:	2,047 591	\$96,556.30 \$119,383.00
Total Spots	7,304	\$622,472.90
<u>October 2019</u> Radio Spots:	2200	\$121,154
TV Spots:	646	\$118,990
<u>November 2019</u> Radio Spots:	1347	\$83,603
TV Spots:	605	\$113, 332
<u>December 2019</u> Radio Spots:	1765	\$92,713
TV Spots:	616	\$107,700
Total Spots	7,179	\$637,492

JANUARY 2019

Spot Affidavit Report fo

Georgia 811

R



Georgia Association of Broadcasters 6 West Druid Hills Drive NE Allanta, GA 30329 February 26, 2019

PEP Spots:			10500		
Station Call Letters	Spots Run	Total Spots Run: 1964	Spot Value	Total Spot Value: \$64158.30	
WCON	20		\$110.00		
WTTI	20		\$210.00		
WECC-FM	20		\$500.00		
WCFO	9		\$225.00		
WRBX	20		\$300.00		
WXU	21		\$283.50		
WKKZ	25		\$550.00		
WKKP	20		\$500.00		
WJGA-FM	14		\$350.00		
WVFJ	8		\$280.00		
WWWD	8		\$520.00		
WMSL	8		\$160.00		
WRBN	12		\$120.00		
WGHC	12		\$360.00		
WPPL	25		\$500.00		
WTCQ	20		\$300.00		
WVOP	20		\$300.00		
WYUM	20		\$300.00		
WTHO-FM	12		\$111.60		
WTWA	12		\$82.20		
WNEG	12		\$120.00		
WBYZ	- 20		\$500.00		
WUFE	20		\$180.00		
WLHR-FM	20		\$300.00		
WQCH	27		\$270.00		11
WCLK	12		\$780.00		4
WSTR	15		\$6000.00		
WGUR	102		\$1530.00		1
WIOL	21		\$315.00		ation Ca
WEAM-FM	15		\$450.00		-
WOKS	12		\$600.00		WGUS-FM
WJTH	46		\$460.00		WHHD
WBFA-FM	20		\$600.00		WKXC-FM
WCHZ-FM	25	and an parent calls	\$875.00		WRDW
WDRR	- 25		\$1250.00		WATG
WGAC	26		\$1300.00		WLAQ

/		Affidavit Report for PEP Spots
ation Call Letters	Spots Run	Running January 2019 Spot Value
	Charge and the second second	A 9.97
WGUS-FM	25	\$875.00
WHHD	26	\$1300.00
WKXC-FM	25	\$875.00
WRDW	25	\$750.00
WATG	50	\$1000.00
WLAQ	127	\$1270.00
WSNT-EM	37	\$222.00
WBOJ .	25	\$375.00
WCGQ	25	\$750.00
WKCN	25	\$625.00
WKCN-HD2	25	\$625.00
WKCN-HD3	25	\$625.00
WLTC	25	\$625.00
WLTC-HD2	25	\$250.00
WLTC-HD3	25	\$250.00
WRCG	25	\$375.00
WRLD	25	\$750.00
WTHA-AM	106	\$5300.00
WFXA-FM	62	\$2480.00
WAKB	113	\$3955.00
WAEG	62	\$3100.00
WTHB .	55	\$550.00
WAOK	17	\$4250.00
WZGC	16	\$3600.00
WKUB	20	\$400.00
WSGT	20	\$400.00
WWUF	20	\$200.00
WKLY	14	\$224.00
WWEZ-LP	37	\$740.00
WZQZ	20	\$200.00
WELR-FM	27	\$405.00
WLAG	21	\$315.00
WLWE-AM	27	\$405.00
WGST	6	\$900.00
WRDA	12	\$3600.00

 \diamond

FEBRUARY 2019





Feb backs PEP Spot Affidavit Report for Georgia 811 Running February 2019

PEP Spots:			10.0	
Station Call Letters	Spots Run	Total Spots Run: 1574	Spot Value	Total Spot Value: \$77371.30
WECC-FM	16		\$400.00	
WKKP	16		\$400.00	
WELR-FM	25		\$375.00	
WLAG '	25		\$375.00	
WLWE-AM	25		\$375.00	
WTEQ	17		\$255.00	
WVOP .	13		\$195.00	
WYUM	17		\$255.00	
WGUR	233		\$3495.00	
WTTI	16		\$168.00	
WSRV	15		\$4500.00	
WSB	16		\$12800.00	
WALR-FM	12		\$6600.00	
WSB-FM	16		\$7600.00	
WPPL	15		\$300.00	
WXLI	19		\$256.50	
WATG	20		\$400.00	
WKKZ	18		\$396.00	
WTHO-FM	12		\$111.60	
WLAQ	95		\$950.00	
WTWA	12		\$82.20	
WRBX	- 16		\$240.00	
WLHR-FM	16		\$240.00	
WCLK	14		\$910.00	
WBYZ	16		\$400.00	
WUFE	16		\$144.00	
WRBN	12		\$120.00	on Call Letters
WGHC	12		\$360.00	in can ceners
wząz	16		\$160.00	BLUB-FM
WNEG	12		\$120.00	WBBQ-FM
WBQO-FM	28		\$504.00	WEKL
WSNT	30		\$180.00	WKSP-FM
WJTH	40		\$400.00	WLUB-FM
WCFO .	9	and more private states	\$225.00	WPRW-EM
WBFA-FM	. 16		\$480.00	WTHB
WYNE	16		\$400.00	WIHA-AM

on Call Letters	and the second	Affidavit Report for PEP Spots . Running February 2019
son Call Letters	Spots Run	Spot Value
BLUB-FM	16	
WBBQ-FM	10	\$400.00 * *
WEKL		\$300.00
WKSP-FM	15	\$375.00
WLUB-FM	12	\$300.00
	16	\$400.00
WPRW-EM	12	\$300.00
WTHB	65	\$650.00
WTHA-AM '	96	\$4800.00
WFXA-FM	50	\$2000.00
WAKB	34	\$1190.00
WAEG	50	\$2500.00
WBOJ	16	\$240.00
WCGQ	16	\$480.00
WKCN	16	\$400.00
WKCN-HD2	16	\$400.00
WKCN-HD3	16	\$400.00
WLTC	16	\$400.00
WLTC-HD2	16 ,	\$160.00
WRCG	16	\$240.00
WRLD	16	\$480.00
WAOK	20	\$5000.00
WSTR	10	\$4000.00
wzgc '	16	\$3600.00
WGST	3	\$450.00
WRDA	4	\$1200.00
WJGA-FM	. 16	\$400.00
WWUF	16	\$160.00
WSGT	16	\$320.00
WKUB	16	\$320.00
WGAU	2	\$100.00
WGMG	2	\$20.00
WNGC	2	\$100.00
WPUP	2	\$30.00
WRFC	3	\$60.00
WXKT	2	\$24.00

Continued next page

Affidavit Report for PER South

MARCH 2019

CAB	Georgia Association of Broadcasters 6 West Druid Hills Drive NE Atlanta, GA 30329		6 West Druid Hills Drive NE Atlanta, GA 30329		PEP Spot Affidavit Report fo Georgia 811
A	April 26, 2019		2017	Running March 2019	
PEP Spots:				-	
Station Call Letters	Spots Run	Total Spots Run: 1835	Spot Value	Total Spot Value: \$91524.90	
WTI	16		\$168.00	Total Spot Value, 351324,50	
WECC-FM	16		\$400.00		
WXLI	23		\$310.50		
WKKZ '	24		\$528.00		
WQCH	26		\$260.00		
WAFS	84		\$2520.00		
WCLK	12		\$780.00		
WWWD	6		\$390.00		
WMSL	6		\$120.00		
WVFJ	13		\$455.00		
WRBX	16		\$240.00		
WBFA-FM	16		\$480.00		
WPPL	22		\$440.00		
AWTWA	16		\$109.60		
WTHO-FM	16		\$148.80		
WQILEM	29		\$290.00		
WGUR	97		\$1455.00		
WBOJ	17		\$255.00		
wccq '	16		\$480.00		
WKCN	16		\$400.00		
WKCN-HD2	16		\$400.00		
WKCN-HD3	17		\$425.00		
WLTC	16		\$400.00		
WLTC-HD2	16		\$160.00		
WETC-HD3	15		\$150.00		
AVRCG	16		\$240.00		
WRLD	17		\$510.00		
WBQO-FM	28		\$504.00		
VLHR-FM	16		\$240.00		
NGST	4		\$600.00		
WRDA	4		\$1200.00		
NSNT	37		\$222.00		
WKKP	8		\$200.00		
VBYZ	16		\$400.00		
MUFE	16		\$144.00		
MIGA-FM	8		\$200.00		

Station Call Letters	East Bas	Affidavit Report for P Running Mar	EP Spot
station can Letters	Spots Run	Spot Value	
WITH	42		
WAEG	62	\$420.00 * ' \$3100.00 •	
WAKB	84	\$2940,00	
WEXA-EM	62		
WTHA-AM	78	\$2480.00 \$3900.00	
WTHB	164		
WSRV	19	\$1640.00	
WSB ·	20	\$5700.00	
WALR-FM	20	\$16000.00	
WSB-FM	20	\$11000.00	
WRBN .	12	\$9500.00	
WGHC	12	\$120.00	
WNEG	12	\$360.00	
WIOL	23	\$120.00	
WOKS	23	\$345.00	
WEAM-FM		\$1450.00	
WRFC	11	\$330.00	
WGAU	15	\$300.00	
WNGC	15 ,	\$750.00	
WGMG	15	\$750.00	
	15	\$150.00	
WLAQ	90	\$900.00	
WATG	20	\$400.00	
WXKT ·	15	\$180.00	
WPUP	15	\$225.00	
WELR-FM	21	\$315.00	
WLAG	20	\$300.00	
WLWE-AM	20	\$300.00	
NTCQ	15	\$225.00	
WVOP	16	\$240.00	
WYUM	16	\$240.00	
VKLY	15	\$240.00	
VZGC	15	\$3375.00	
VSTR	14	\$5600.00	
VKUB	16	\$320.00	
WWUF	16	\$160.00	
VSGT	16	\$320.00	
VCFO	9	\$225.00	
VWEZ-LP	19	\$380.00	

JANUARY, FEBRUARY, MARCH 2019





Georgia Association of Broadcasters 6 West Druid Hills Drive NE Atlanta, GA 30329 April 19, 2019

PEP Spot Affidavit Report for Georgia 811 . Running March 2019

1 Dal

Station Call Letters	Spots Run Total Spots Run: 351	Spot Value	Total Spot Value: \$65775.00
WFXL	7	\$210.00	
WATC-DT	17	\$850.00	
WATC - DT2	1	\$50.00	
WGCL-TV '	9	\$5850.00	
WGTA-TV	36	\$7200.00	
WPCH-TV	9	\$4500.00	
WSB-TV	5	\$1925.00	
WSB 2-DT2	1	\$385.00	
WUPA	3	\$750.00	
WXIA	4	\$1600.00	
WAGT	8	\$2000.00	
WFXG	4	\$800.00	
WJBF	7	\$2975.00	
WRDW-TV	8 ,	\$2400.00	
WRBL	11	\$3575.00	
WTVM	7	\$1400.00	
WXTX	8	\$800.00	
WGNM	17	\$595.00	
WGXA '	8	\$1000.00	
WGXA 24-DT2	9	\$1125.00	
WMAZ-TV	40	\$6000.00	
WMGT-TV	10	\$1000.00	
WMGT-41-DT2	21	\$2100.00	
WPGA-TV	37	\$2035.00	
WJCL	11	\$2750.00	
WSAV-TV	7	\$1400.00	
WSAV 3-DT2	8	\$1600.00	
WSAV 3-DT3	9	\$1800.00	
WSCG	5	\$1000.00	
W5CG 34-DT2	10	\$2000.00	
WTOC-TV	1	\$200.00	
WCTV	2	\$600.00	
WCTV- DT2	11	\$3300.00	

CAB	Georgia Association 6 West Druid Hills I Atlanta, GA 30329 March 26, 2019		2019 Feb	PEP Spot Affidavit Report for Georgia 811 Running February 2019
PEP Spots:			P	
Station Call Letters				
WEXI.		al Spots Run: 381	Spot Value	Total Spot Value: \$70171.00
WATC-DT	7		\$210.00	
WATC - DT2	10		\$500.00	
WGCL-TV	6		\$300.00	
WGCL-TV			\$5850.00	
WCH-TV	53		\$10600.00	
WPCH-TV WSB-TV	-		\$4500.00	
WUPA	6		\$2310.00	
WXIA	7		\$1750.00	
WAGT	4		\$1600.00	
	10		\$2500.00	
WFXG	2		\$400.00	
WJBF	7		\$2975.00	
WRDW-TV	8		\$2400.00	
WRBI	11		\$3575.00	
WTVM	7		\$1400.00	
WXTX	10		\$1000.00	
WGNM	15		\$525.00	
WGXA	10		\$1250.00	
WGXA 24-DT2	10		\$1250.00	
WMAZ-TV	40		\$6000.00	
WMGT-TV	12		\$1200.00	
WMGT-41-DT2	- 23		\$2300.00	
WPGA-TV	38		\$2090.00	
WJCL	11		\$2750.00	
WSAV-TV	9		\$1800.00	
WSAV 3-DT2	10		\$2000.00	
WSAV 3-DT3	6		\$1200.00	
WSCG	4		\$800.00	
WSCG 34-DT2	6		\$1200.00	
WSCG 34-DT3	1		\$200.00	
WCTV	2		\$600.00	
WCTV- DT2	10		\$3000.00	
WSST-TV	8		\$136.00	

APRIL 2019



Georgia Association of Broadcasters 6 West Druid Hills Drive NE Atlanta, GA 30329 May 28, 2019 PEP Spot Affidavit Report for Georgia 811 Running April 2019

PEP Spots:

Station Call Letters	Counter Doors	Total Secto Pure 1544 Secto Value	Tetal Frent Value: 602100.00
			Total Spot Value: \$92198.90
WTTI	12	\$126.00	
WWWD	4	\$260.00	
WMSL	4	\$80.00	
WVFJ	9	\$315.00	
WAFS	112	\$3360.00	
WGKA	55	\$2200.00	
WESH	28	\$5600.00	
WNIV	56	\$3080.00	
WDWD	111	\$16650.00	
WRBX	12	\$180.00	
WBYZ	12	\$300.00	
WUFE	12	\$108.00	
WZQZ	12	\$120.00	
WXU	15	\$202.50	
WPPL	15	\$300.00	
WLHR-FM	12	\$180.00	
WRDA	4	\$1200.00	
WGST	4	\$600.00	
WRBN	12	\$120.00	
WGHC	12	\$360.00	
WJGA-FM	6	\$150.00	
WKKP	6	\$150.00	
WKKZ	20	\$440.00	
WTWA	16	\$109.60	Station Call Letters Sp
WTHO-FM	16	\$148.80	
WSTR	8	\$3200.00	WSB
WZGC	12	\$2700.00	WALR-FM
WAOK	12	\$3000.00	WSB-FM
WSNT	30	\$180.00	WRFC
WJTH	44	\$440.00	WGAU
WTCQ	12	\$180.00	WNGC
WVOP	12	\$180.00	WGMG
WYUM	12	\$180.00	WXKT
WBFA-FM	16	\$480.00	WPUP
WNEG	12	\$120.00	WXRS-FM
WSRV	12	\$3600.00	WXRS
			MARAT

Affidavit Report for PEP Spots Running April 2019

		Running	April 2019
Station Call Letters	Spots Run	Spot Value	
WSB	12	\$9600.00	
WALR-FM	12	\$6600.00	
WSB-FM	12	\$5700.00	
WRFC	21	\$420.00	
WGAU	21	\$1050.00	
WNGC	21	\$1050.00	
WGMG	21	\$210.00	
WXKT	21	\$252.00	
WPUP	21	\$315.00	
WXRS-FM	12	\$144.00	
WXRS	12	\$96.00	
WJAT	12	\$96.00	
WDBG	24	\$288.00	
WEDB	12	\$144.00	
WBMZ-FM	12	\$144.00	
WKUB	12	\$240.00	
WWUF	12	\$120.00	
WSGT	12	\$240.00	
WAEG	60	\$3000.00	
WAKB	90	\$3150.00	
WFXA-FM	60	\$2400.00	
WTHA-AM	17	\$850.00	
WTHB	90	\$900.00	
WCLK	13	\$845.00	
WCFO	9	\$225.00	
WBOJ	16	\$240.00	
WCGQ	16	\$480.00	
WKCN	16	\$400.00	
WKCN-HD2	16	\$400.00	
WKCN-HD3	16	\$400.00	
WLTC	16	\$400.00	
WLTC-HD2	16	\$160.00	
WRCG	16	\$240.00	
WRLD	16	\$480.00	
WKLY	20	\$320.00	

MAY 2019



Georgia Association of Broadcasters 6 West Druid Hills Drive NE Atlanta, GA 30329 July 10, 2019

PEP Spot Affidavit Report for Georgia 811 Running May 2019

PEP Spots:

Station Call Letters	Spots Run	Total Spots Run: 2189	Spot Value	Total Spot Value: \$107811.90
WECC-FM	12		\$300.00	
WTTI	12		\$126.00	
WLHR-FM	12		\$180.00	
WWEZ-LP	26		\$520.00	
WGKA	66		\$2640.00	
WAFS	132		\$3960.00	
WNIV	63		\$3465.00	
WESH	33		\$6600.00	
WDWD	132		\$19800.00	
WLAQ	49		\$490.00	
WRDA	4		\$1200.00	
WGST	4		\$600.00	
WBFA-FM	16		\$480.00	
WCLK	15		\$975.00	
WBOJ	16		\$240.00	
WVFJ	10		\$350.00	
WWWD	5		\$325.00	
WMSL	5		\$100.00	
WCGQ	16		\$480.00	
WKCN	16		\$400.00	
WKCN-HD2	16		\$400.00	Station Call Letters
WRJY	56		\$1120.00	
WKCN-HD3	16		\$400.00	WUFE
WLTC	16		\$400.00	WQIL-FM
WSSI	54		\$1080.00	WPPL
WLTC-HD2	16		\$160.00	WSRV
WRCG	16		\$240.00	WSB
WRLD	16		\$480.00	WALR-FM
WJTH	46		\$460.00	WSB-FM
WRBN	12		\$120.00	WGUR
WGHC	12		\$360.00	WRBX
WNEG	12		\$120.00	WCCV
WTCQ	12		\$180.00	WDBG
WVOP	12		\$180.00	WBMZ-FM
MAN DAL	19		\$180 m	WJAT
				11.000

Affidavit Report for PEP Spots

		Running	ng May 2019	
Station Call Letters	Spots Run	Spot Value	,	
WUFE	12	\$108.00		
WQIL-FM	46	\$460.00		
WPPL	15	\$300.00		
WSRV	16	\$4800.00		
WSB	16	\$12800.00		
WALR-FM	16	\$8800.00		
WSB-FM	16	\$7600.00		
WGUR	170	\$2550.00		
WRBX	12	\$180.00		
WCCV	109	\$0.00		
WDBG	24	\$288.00		
WBMZ-FM	12	\$144.00		
MAT	12	\$96.00		
WEDB	12	\$144.00		
WXRS	24	\$192.00		
AWUF	13	\$130.00		
WKUB	10	\$200.00		
WSGT	13	\$260.00		
WTHB	92	\$920.00		
WAEG	60	\$3000.00		
WAKB	92	\$3220.00		
WEXA-EM	60	\$2400.00		
WTHA-AM	108	\$5400.00		
AXLI	21	\$283.50		
MXKT	23	\$276.00		
WRFC	16	\$320.00		
WGMG	16	\$160.00		
WPUP	16	\$240.00		
WGAU	16	\$800.00		
WNGC	16	\$800.00		
WKKZ	15	\$330.00		
WTWA	16	\$109.60		
WTHO-FM	16	\$148.80		
WKKP	6	\$150.00		
MIGA-FM	6	\$150.00		
WSNT	25	\$150.00		
WCFO	9	\$150.00 \$225.00		
wzoz	20	\$225.00		
WCON	12	\$200.00 \$66.00		

JUNE 2019



PEP Spots:

Georgia Association of Broadcasters 6 West Druid Hills Drive NE Atlanta, GA 30329 July 29, 2019

PEP Spot Affidavit Report for Georgia 811 Running June 2019

PEP Spots:				
Station Call Letters			Total Spot Value: \$105845.80	
WESH	14	\$2800.00		
WDWD	56	\$8400.00		
WNIV	35	\$1925.00		
WAFS	71	\$2130.00		
WWEZ-LP	58	\$1160.00		
WZQZ	20	\$200.00		
WLHR-FM	12	\$180.00		
WRBX	12	\$180.00		
WVFJ	8	\$280.00		
WWWD	6	\$390.00		
WMSL	4	\$80.00		
WECC-FM	12	\$300.00		
WTTI	12	\$126.00		
WTWA	12	\$82.20		
WTHO-FM	12	\$111.60		
WBYZ	12	\$300.00	Station Call Letters	Spots Run
WUFE	12	\$108.00	cutton can cetters	opoto mili
WQIL-FM	59	\$590.00	WRCG	12
WTCQ	12	\$130.00	WRLD	12
WVOP	12	\$100.00	WSB-FM - 898.5	16
WYUM	12	\$180.00	WFDR-FM	20
			WRDA	10
WNEG	12	\$120.00	WGST	5
WWUF	13	\$130.00	WBZY	5
WSRV	15	\$4500.00	WCHZ-FM	10
WSB	15	\$12000.00	WDRR	10
WALR-FM	15	\$8250.00	WGAC	8
WSGT	13	\$260.00	WGUS-FM	10
WBOJ	12	\$180.00	WHHD	10
WKCN	12	\$300.00	WKXC-FM	8
WKCN-HD2	12	\$300.00	WXU	20
WKCN-HD3	12	\$300.00	WKKZ	15
WKUB	13	\$260.00	WKKP	6
WCGQ	12	\$360.00	WXRS	10
WLTC	12	\$300.00	WXRS-FM	10
WLTC-HD2	12	\$120.00	WJAT	10
WLTC-HD2 WLTC-HD3	12		WHCG	10
WEIC-HU3	12	\$120.00	WEDB	10
			WDBG	10
			WBMZ-FM	10
			WLAQ	23
			WXKT	16
			WRFC	16
			WNGC	16
			WGMG	16
			WGAU	16
			WPUP	16
			WRBN	12
			WGHC	12
			WJTH	40
			WCLK	12
			WWGA	29
			WPPL	8
			WCKS	10
			WBTR-FM	10
			WLBB	14
			WKNG	10

WIOL-FM

12

Continued next page

\$300.00

Continued next page

88

RADIO & TV PROGRAMMING

APRIL, MAY and JUNE 2019

PEP Spot Affidavit Report for Georgia 811 Running April 2019

PEP Spot Affidavit Report for Georgia 811 Running June 2019

Geor 6 We Atlan Augu

gia Association of Broadcasters
est Druid Hills Drive NE
ita, GA 30329
ist 14, 2019

PEP Spots:			
Station Call Letters	Spots Run Total Spots Ru	n: 707 Spot Value Total Spot Va	lue: \$117732.00
WALB	12	\$3900.00	
WALB 10- DT2	12	\$3900.00	
WFXL	9	\$270.00	
WSST-TV	16	\$272.00	
WATC-DT	20	\$1000.00	
WATC - DT2	17	\$850.00	
WGCL-TV	8	\$5200.00	
WPCH-TV	16	\$8000.00	
WSB-TV	11	\$4235.00	
WUPA	20	\$5000.00	
WXIA	12	\$4800.00	
WRDW - DT2	16	\$4800.00	
WAGT	15	\$3750.00	
WFXG	4	\$800.00	
WJBF	22	\$9350.00	
WRDW-TV	16	\$4800.00	
WRBL	12	\$3900.00	
WTVM	18	\$3600.00	
WXTX	16	\$1600.00	
WGNM	14	\$490.00	
WGXA	10	\$1250.00	
WGXA 24-DT2	13	\$1625.00	
WMAZ-TV	38	\$5700.00	
WMGT-TV	18	\$1800.00	
WMGT-41-DT2	20	\$2000.00	
WPGA-TV	38	\$2090.00	
WJCL	11	\$2750.00	
WSAV-TV	18	\$3600.00	
WSAV 3-DT2	12	\$2400.00	
WSAV 3-DT3	8	\$1600.00	
WSCG	24	\$4800.00	
WSCG 34-DT2	11	\$2200.00	
WTOC-TV	16	\$3200.00	
WCTV	3	\$900.00	
WCTV- DT2	9	\$2700.00	
WSWG	172	\$8600.00	



Georgia Association of Broadcasters 6 West Druid Hils Drive NE Atlanta, CA 30329 August 7, 2019

Station Call Letters	Spots Run	Total Spots Run: 700	Spot Value	Total Spot Value: \$88675.00
WALB	Spots Kun 9	Total Spots Kun: 700	\$2925.00	Total Spot value: \$66673.00
WALB 10- DT2	7		\$2925.00	
WFXL	8		\$240.00	
WSST-TV	8		\$136.00	
WSST-DT2	7		\$136.00	
WATC-DT	27		\$1350.00	
WATC - DT2	24		\$1200.00	
WGCL-TV	10		\$6500.00	
WPCH-TV	9		\$4500.00	
WSB-TV	9		\$3465.00	
WSB 2-DT2	5		\$1925.00	
WUPA	7		\$1750.00	
WXIA	1		\$400.00	
WAGT	8		\$2000.00	
WEXG	2		\$400.00	
WIBF	9		\$3825.00	
WRDW-TV	7		\$2100.00	
WRDW - DT2	9		\$2700.00	
WRBL	11		\$3575.00	
WTVM	8		\$1600.00	
WXIX	7		\$700.00	
WGNM	18		\$630.00	
WGXA	10		\$1250.00	
WGXA 24-DT2	10		\$1250.00	
WMAZ-TV	35		\$5250.00	
WMGT-TV	11		\$1100.00	
WMGT-41-DT2	22		\$2200.00	
WPGA-TV	42		\$2310.00	
WICL	10		\$2500.00	
WSAV-TV	8		\$1600.00	
WSAV 3-DT2	9		\$1800.00	
WSAV 3-DT3	10		\$2000.00	
WSCG	5		\$1000.00	
WSCG 34-DT2	6		\$1200.00	
WTOC-TV	1		\$200.00	
WCTV	5		\$1500.00	

APRIL

PEP Spots: Station Call Letters

WALB

WPGA-TV

WSAV 3-DT2

WSCG 34-DT2

WTOC-TV

WCTV

WCTV- DT2 WSST-DT2

WJCL WSAV-TV

WSCG

MAY

Georgia Association of Broadcasters 6 West Druid Hills Drive NE Atlanta, GA 30329 August 7, 2019

10

44

11

10

18

a

18

3

Spots Run Total Spots Run: 636

PEP Spot Affidavit Report for Georgia 811 Running May 2019

Spot Value Total Spot Value: \$84954.00

\$3250.00

\$2420.00

\$2750.00

\$2000.00

\$3600.00

\$800.00

\$400.00

\$1500.00

\$2100.00 \$51.00

\$3600.00

WALB	10	\$3250.00
WALB 10- DT2	9	\$2925.00
WFXL	6	\$180.00
WSST-TV	19	\$323.00
WATC-DT	64	\$3200.00
WATC - DT2	1	\$50.00
WGCL-TV	10	\$6500.00
WGTA-TV	1	\$200.00
WPCH-TV	9	\$4500.00
WSB-TV	9	\$3465.00
WUPA	6	\$1500.00
WXIA	4	\$1600.00
WAGT	10	\$2500.00
WFXG	3	\$600.00
WJBF	10	\$4250.00
WRDW-TV	8	\$2400.00
WRDW - DT2	8	\$2400.00
WRBL	11	\$3575.00
WTVM	8	\$1600.00
WXTX	10	\$1000.00
WGNM	19	\$665.00
WGXA	10	\$1250.00
WGXA 24-DT2	10	\$1250.00
WMAZ-TV	17	\$2550.00
WMGT-TV	13	\$1300.00
WMGT-41-DT2	25	\$2500.00

JUNE



Georgia Association of Broadcasters 6 West Druid Hills Drive NE Atlanta, GA 30329 September 6, 2019

PEP Spot Affidavit Report for Georgia 811 Running July 2019

PEP Spots

PEP Spots:					
Station Call Letters	Spots Run Total Spots Run: 1671		Spot Value	Total Spot Value: \$74370.30	
WGUR	119		\$1785.00		
WRBX	15		\$225.00		
WLAQ	17		\$170.00		
WTTI	12		\$126.00		
WLHR-FM	12		\$180.00		
WECC-FM	12		\$300.00		
WVFJ	4		\$140.00		
WLKQ-FM	4		\$100.00		
WMSL	5		\$100.00		
WWWD	4		\$260.00		
WKKZ	12		\$264.00		
WJGA-FM	6		\$150.00		
WKKP	6		\$150.00		
WXU	15		\$202.50		
WQCH	12		\$120.00		
WXMK	56		\$1120.00		
WRJY	61		\$1220.00		
WSSI	60		\$1200.00		
WGST	10		\$1500.00		
WRDA	10		\$3000.00		
WBFA-FM	5		\$150.00	Station Call Letters	5
WEAM-FM	15		\$450.00		
WIOL	15		\$225.00	WRLD	
WIOL-FM	15		\$375.00	WGAU	
WWUF	13		\$130.00	WPUP	
WKUB	13		\$260.00	WNGC	
WBOJ	12		\$180.00	WRFC	
WGMG	17		\$170.00	WXKT	
WCGQ	12		\$360.00	WSRV	
WKCN	12		\$300.00	WSB	
WKCN-HD2	12		\$300.00	WALR-FM	
WKCN-HD3	12		\$300.00	WSB-FM - B98.5	
WLTC	12		\$300.00	WRBN	
WLTC-HD2	12		\$120.00	WGHC	
WLTC-HD3	12		\$120.00	WJTH	
WRCG	12		\$180.00	WUFE	
				WBYZ	

Affidavit Report for PEP Spots Running July 2019

Station Call Letters	Spots Run	Spot Value	Kunning July 2019
WRLD	12	\$360.00	
WGAU	17	\$850.00	
WPUP	17	\$255.00	
WNGC	17	\$850.00	
WRFC	17	\$340.00	
WXKT	17	\$204.00	
WSRV	12	\$3600.00	
WSB	12	\$9600.00	
WALR-FM	12	\$6600.00	
WSB-FM - B98.5	12	\$5700.00	
WRBN	12	\$120.00	
WGHC	12	\$360.00	
WJTH	46	\$460.00	
WUFE	12	\$108.00	
WBYZ	12	\$300.00	
WTHO-FM	12	\$111.60	
WPPL	13	\$260.00	
WTWA	12	\$82.20	
WSNT	37	\$222.00	
WNEG	12	\$120.00	
WCLK	10	\$650.00	
WSGT	13	\$260.00	
WTCQ	12	\$180.00	
WVOP	12	\$180.00	
WYUM	12	\$180.00	
WZGC	12	\$2700.00	
WTHB	93	\$930.00	
WTHA-AM	106	\$5300.00	
WFXA-FM	190	\$7600.00	
WAKB	93	\$3255.00	
WAEG	60	\$3000.00	
WTHA-AM	60	\$3000.00	
WWEZ-LP	20	\$400.00	

Thank you so much for your support to the GAB!

RADIO & TV PROGRAMMING AUGUST 2019



Georgia Association of Broadcasters 6 West Druid Hills Drive NE Atlanta, GA 30329 October 15, 2019 PEP Spot Affidavit Report for Georgia 811 Running August 2019

PEP Spots:

Station Call Letters			Total Spot Value: \$100367.30		
WXRS	30	\$240.0)		
WJAT	15	\$120.0)		
WHCG	15	\$105.D)		
WEDB	15	\$180.0)		
WDBG	30	\$360.0)		
WBMZ-FM	15	\$180.0)		
WCLK	16	\$1040.D)		
WZQZ	12	\$120.0	3		
WTT	12	\$126.0)		
WDWD	28	\$4200.0)		
WNIV	21	\$1155.0)		
WESH	7	\$1400.0)		
WGKA	21	\$840.D)		
WAFS	27	\$810.0)		
WGUR	92	\$1380.0)		
WLAQ	16	\$160.0)		
WRBX	12	\$180.0	Station Call Letters	Spots Run	Spot Value
WRJY	58	\$1160.D)	5005 Kun	Spot value
WSSI	60	\$1200.0	WKCN-HD2	12	\$300.00
WXMK	61	\$1220.0		12	\$300.00
WBQO-FM	18	\$324.0		12	\$300.00
WLHR-FM	12	\$180.0		12	\$120.00
WVFJ	10	\$350.0	WLTC-HD3	12	\$120.00
WWWD	4	\$260.0		12	\$180.00
W/MSIL	3	\$60.0		12	\$360.00
WELR-FM	58	\$870.0		93	\$930.00
WLAG	30	\$450.0		106	\$5300.00
WILWE-AM	28	\$420.0		52	\$2080.00
WKUB	13	\$260.0		93	\$3255.00
WSGT	13	\$260.0		52	\$2600.00
WWUF	13	\$130.0		10	\$500.00
WBFA-FM	12	\$360.0		10	\$100.00
WRHQ	25	\$450.0		10	\$500.00
WBOJ	12	\$180.D		10	\$150.00
WCGQ	12	\$360.0		10	\$200.00
WKCN	12	\$300.0		10	\$120.00
			WSRV	12	\$3600.00
			WSB	12	\$9600.00
			WALR-FM	12	\$6600.00
			WSB-FM	12	\$5700.00
			WQCH	36	\$360.00
			WJGA-FM	12	\$300.00
			WSNT	31	\$186.00
			WBYZ	12	\$100.00
			WUFE	12	\$300.00
			WKKP	13	\$117.00 \$300.00
			WRBN	12	\$120.00
			WGHC	12	\$120.00
			WORC	12	\$200.00

WTHO-FM

WTWA

WNEG

WPPL

WJTH

WXU

WKKZ

WSTR

WAOK

WZGC

WVEE

12

12

12

12

44

11

16

31

31

15

15

Affidavit Report for PEP Spots Running August 2019

Continued next page

\$111.60

\$82.20

\$120.00

\$240.00

\$440.00

\$148.50

\$352.00

\$12400.00

\$7750.00

\$3375.00

\$9000.00

RADIO & TV PROGRAMMING **SEPTEMBER 2019**



PEP Spot Affidavit Report for Georgia 811 Running September 2019

PEP Spots:					
Station Call Letters	Spots Ru				
WVFJ	8				
WMSL	3				

WWWD WRBX WKKZ WXL WQCH WSNT WWEZ-LP WGST WRDA WBZY WKUB WSGT WWUF WCLK WAOK WZGC WSTR WKLY WSRV W/SB WALR-FM WSB-FM WTCQ WVOP WYUM WBYZ WUFE WTHO-FM WTWA WRBN WGHC WRHQ WPPL WWGA

n Total Spots Run: 2047	Spot Value	Total Spot Value: \$96556.30			
- Total Spots Runs 2047	\$280.00	roun open filling grandener			
	\$60.00				
	\$260.00				
	\$180.00				
	\$264.00				
	\$175.50				
	\$120.00				
	\$180.00				Affid
	\$460.00				And
	\$1050.00	Station Call Letters	s Spots Run	Spot Value	
	\$2100.00				
	\$140.00	WCKS	15	\$225.00	
	\$240.00	WBTR-FM	15	\$225.00	
	\$240.00	WLBB	20	\$140.00	
	\$120.00				
	\$1040.00	WKNG	10	\$106.00	
	\$11750.00	WDBN	12	\$180.00	
	\$3600.00	WQZY	12	\$384.00	
	\$6400.00	WJTH	42	\$420.00	
	\$256.00	WGUR	131	\$1965.00	
	\$4500.00	WCCV	217	\$3255.00	
	\$12000.00	WLAQ	20	\$200.00	
	\$8250.00	WLHR-FM	12	\$180.00	
	\$7125.00	WSSI	56	\$1120.00	
	\$180.00	WRJY	40	\$800.00	
	\$180.00				
	\$180.00	WBQO-FM	32	\$576.00	
	\$300.00	WXMK	58	\$1160.00	
	\$108.00	WELR-FM	59	\$885.00	
	\$111.60	WLAG	31	\$465.00	
	\$82.20	WLWE-AM	29	\$435.00	
	\$120.00	WECC-FM	12	\$300.00	
	\$360.00	WGAU	15	\$750.00	
	\$864.00	WXKT	15	\$180.00	
	\$280.00	WNGC	15	\$750.00	
	\$225.00	WNGC			
			15	\$225.00	
		WRFC	15	\$300.00	
		WGMG	15	\$150.00	
		WBOJ	12	\$180.00	
		WCGQ	12	\$360.00	
		WKCN	12	\$300.00	
		WKCN-HD2	12	\$300.00	
		WLTC	12	\$300.00	
		WLTC-HD2	12	\$120.00	
		WLTC-HD3	12	\$120.00	
		WRCG	12	\$180.00	
		WTHB	90	\$900.00	
		WTHA-AM	101	\$5050.00	
		WEXA-FM	60	\$2400.00	
		WAKB	89	\$3115.00	

60

12

24

12

WAEG

WTT

WXRS

WJAT

Affidavit Report for PEP Spots Running September 2019

Station Call Letters	Spots Run	Spot Value	
WEDB	12	\$144.00	
WHCG	12	\$84.00	
WDBG	24	\$288.00	
WBMZ-FM	12	\$144.00	

\$3000.00

\$126.00

\$192.00

\$96.00

Thank you so much for your support to the GAB!

RADIO & TV PROGRAMMING JULY, AUGUST, SEPTEMBER 2019

JULY



Georgia Association of Broadcasters 6 West Druid HIIs Drive NE Atlanta, GA 30329 November 12, 2019

PEP Spots:			
Station Call Letters	Spots Run Total Spots Run: 605	Spot Value	Total Spot Value: \$1147
WFXL	18	\$540.00	
WSST-TV	12	\$204.00	
WATC-DT	47	\$2350.00	
WATC - DT2	23	\$1150.00	
WGCL-TV	17	\$11050.00	
WGTA-TV	43	\$8600.00	
WPCH-TV	18	\$9000.00	
WSB-TV	12	\$4620.00	
WSB 2-DT2	10	\$3850.00	
NUPA	13	\$3250.00	
WAGT	14	\$3500.00	
WFXG	16	\$3200.00	
MJBF	12	\$5100.00	
WRDW-TV	10	\$3000.00	
WRDW - DT2	14	\$4200.00	
WTVM	19	\$3800.00	
XTXW	12	\$1200.00	
WGNM	17	\$595.00	
WGXA	14	\$1750.00	
WGXA 24-DT2	14	\$1750.00	
WMGT-TV	16	\$1600.00	
MMGT-41-DT2	28	\$2800.00	
WPGA-TV	53	\$2915.00	
MICL	22	\$5500.00	
WSAV-TV	18	\$3600.00	
WSAV 3-DT2	11	\$2200.00	
WSAV 3-DT3	11	\$2200.00	
WSCG	14	\$2800.00	
WSCG 34-DT2	15	\$3000.00	
WTOC-TV	16	\$3200.00	
WCTV	11	\$3300.00	
WCTV- DT2	19	\$5700.00	
WFXG	16	\$3200.00	

SEPTEMBER

GAB	Georgia Association of Broadcas 6 West Druid Hills Drive NE Atlanta, GA 30329 November 12, 2019

PEP Spot Affidavit Report for Georgia 811 Running September 2019

PEP Spot Affi

Station Call Letters	Spots Run Total Spots Run: 591	Spot Value	Total Spot Value: \$119383.00
WEXL	10	\$300.00	
WSST-TV	24	\$408.00	
WATC-DT	22	\$1100.00	
WATC - DT2	18	\$900.00	
WGCL-TV	21	\$13650.00	
WGTA-TV	29	\$5800.00	
WPCH-TV	14	\$7000.00	
WSB-TV	22	\$8470.00	
WUPA	12	\$3000.00	
WAGT	19	\$4750.00	
WFXG	14	\$2800.00	
WJBF	12	\$5100.00	
WRDW-TV	14	\$4200.00	
WRDW - DT2	17	\$5100.00	
WLTZ	16	\$1600.00	
WRBL	12	\$3900.00	
WTVM	9	\$1800.00	
WXTX	14	\$1400.00	
WGNM	14	\$490.00	
WGXA	14	\$1750.00	
WGXA 24-DT2	14	\$1750.00	
WMAZ-TV	32	\$4800.00	
WMGT-TV	10	\$1000.00	
WMGT-41-DT2	20	\$2000.00	
WPGA-TV	33	\$1815.00	
WICL	20	\$5000.00	
WSAV-TV	12	\$2400.00	
WSAV 3-DT2	16	\$3200.00	
WSAV 3-DT3	18	\$3600.00	
WSCG	12	\$2400.00	
WSCG 34-DT2	32	\$6400.00	
WTOC-TV	20	\$4000.00	
WCTV	11	\$3300.00	
WCTV- DT2	14	\$4200.00	

AUGUST



PEP Spot Affidavit Report for Georgia 811 Running August 2019

PEP Spots:			
Station Call Letters	Spots Run Total Spots Run: 613	Spot Value	Total Spot Value: \$117072.00
WEXL	14	\$420.00	
WATC-DT	25	\$1250.00	
WATC - DT2	16	\$800.00	
WGCL-TV	9	\$5850.00	
WGTA-TV	34	\$6800.00	
WKTB-CD	12	\$0.00	
WPCH-TV	16	\$8000.00	
WSB-TV	11	\$4235.00	
WSB 2-DT2	14	\$5390.00	
WUPA	10	\$2500.00	
WAGT	12	\$3000.00	
WFXG	18	\$3600.00	
WJBF	15	\$6375.00	
WRDW-TV	12	\$3600.00	
WRDW - DT2	22	\$6600.00	
WLTZ	12	\$1200.00	
WRBL	11	\$3575.00	
WTVM	18	\$3600.00	
WXTX	16	\$1600.00	
WGNM	18	\$630.00	
WGXA	12	\$1500.00	
WGXA 24-DT2	12	\$1500.00	
WMAZ-TV	45	\$6750.00	
WMGT-TV	12	\$1200.00	
WMGT-41-DT2	25	\$2500.00	
WPGA-TV	35	\$1925.00	
WJCL	14	\$3500.00	
WSAV-TV	20	\$4000.00	
WSAV 3-DT2	8	\$1600.00	
WSAV 3-DT3	10	\$2000.00	
WSCG	14	\$2800.00	
WSCG 34-DT2	18	\$3600.00	
WTOC-TV	22	\$4400.00	
WCTV	22	\$6600.00	
WCTV- DT2	13	\$3900.00	
WSST-TV	16	\$272.00	

OCTOBER 2019



Georgia Association of Broadcasters 6 West Druid Hills Drive NE Atlanta, GA 30329 December 6, 2019

PEP Spot Affidavit Report for Georgia 811 Running October 2019

PEP Spots:

PEP Spots:						
Station Call Letters	Spots Run	Total Spots Run: 2200	Spot Value	Total Spot Value: \$121154.50		
WNIV	162		\$8910.00			
WAFS	102		\$3060.00			
WESH	104		\$20800.00			
WGKA	153		\$6120.00			
WZQZ	12		\$120.00			
WWNS	21		\$168.00			
WPTB	10		\$80.00			
WMCD	10		\$80.00			
WPMX	10		\$50.00	Station Call Letters	Spots Run	Spot Value
WSRV	12		\$3600.00	WCGQ	15	\$450.00
WSB	12		\$9600.00	WKCN	15	\$450.00
WALR-FM	12		\$6600.00	WKCN-HD2	15	\$375.00
WSB-FM	12		\$5700.00	WLTC	15	\$375.00
WGMG	12		\$120.00	WLTC-HD2	15	\$150.00
WNGC	12		\$600.00	WLTC-HD3	15	\$150.00
WPUP	12		\$180.00	WRCG	15	\$225.00
WRFC	12		\$240.00	WDWD	139	\$20850.00
WXKT	12		\$144.00	WWEZ-LP	17	\$340.00
WGAU	12		\$600.00	WTHB	93	\$930.00
WBFA-FM	12			WTHA-AM	108	\$5400.00
			\$360.00	WFXA-FM	60	\$2400.00
WKCN-HD3	15		\$375.00	WAKB	91	\$3185.00
WRLD	12		\$360.00	WAEG	60	\$3000.00
WJGA-FM	12		\$300.00	WBQO-FM WECC-FM	39	\$702.00 \$300.00
WCLK	15		\$975.00	WECC-PM WRBX	12	\$300.00
WBZY	5		\$100.00	WLAQ	31	\$310.00
WGST	6		\$900.00	WELR-FM	60	\$900.00
WRDA	6		\$1800.00	WLAG	27	\$405.00
WNEG	12		\$120.00	WLWE-AM	29	\$435.00
WKLY	14		\$224.00	WRHQ	25	\$450.00
WSGT	14		\$280.00	WLJA-FM	12	\$180.00
WWUF	15		\$150.00	WJAT	15	\$120.00
WKUB	16		\$320.00	WHCG	12	\$84.00
WRBN	12		\$120.00	WEDB	12	\$144.00
WGHC	12		\$360.00	WDBG	24	\$288.00
WJTH	46		\$460.00	WBMZ-FM	12	\$144.00
WBOJ	12		\$180.00	WXRS	24	\$192.00
				WKKZ	13	\$286.00
				WXU	13	\$175.50

WTCQ

WVOP

MUYUM

WTWA

WIOL-FM

WEAM-FM

Station Call Letters

WOKS

WSNT

WBYZ

WUFE

WCKS

WBTR-FM

WLBB

WKNG

WWGA

WIOL

WTHO-FM

12

12

12

12

12

12

12

12

12

20

Spots Run

12

12

12

12

12

12

12

Affidavit Report for PEP Spots Running October 2019

Continued next page

\$180.00

\$180.00

\$180.00

\$111.60

\$82.20

\$180.00

\$300.00

\$360.00

\$600.00

\$120.00

Spot Value

\$300.00

\$108.00

\$180.00

\$180.00

\$84.00 \$127.20

\$180.00

Affidavit Report for PEP Spots Running October 2019

RADIO & TV PROGRAMMING NOVEMBER 2019



Georgia Association of Broadcasters 6 West Druid Hills Drive NE Atlanta, GA 30329 December 23, 2019 PEP Spot Affidavit Report for Georgia 811 Running November 2019

PEP Spots:

Station Call Letters	Spots Run	Total Spots Run: 1347 Spot Value	Total Spot Value: \$83603.00
WCKS	10	\$150.00	
WBTR-FM	10	\$150.00	
WLBB	15	\$105.00	
WKNG	10	\$106.00	
WWGA	14	\$210.00	
WQCH	10	\$100.00	
WJGA-FM	10	\$250.00	
WKKZ	15	\$330.00	
WXLI	15	\$202.50	
WPPL	10	\$200.00	
WTCQ	10	\$150.00	
WVOP	10	\$150.00	
WYUM	10	\$150.00	
WBZY	5	\$100.00	
WRDA	4	\$1200.00	
WGST	4	\$600.00	
WLAQ	31	\$310.00	
WRHQ	32	\$576.00	
WRBX	12	\$180.00	
WMSL	4	\$80.00	
wwwD	4	\$260.00	
WELR-FM	27	\$405.00	
WLAG	27	\$405.00	Station Call Letter
WLWE-AM	27	\$405.00	
WSRV	15	\$4500.00	WAEG
WSB	15	\$12000.00	WFXA-FM
WSB-FM	15	\$7125.00	WTHB
WALR-FM	15	\$8250.00	WTHO-FM
WCON	10	\$55.00	WTWA
WFXH-FM	10	\$400.00	WBQO-FM
WGCO	30	\$1350.00	WLHR-FM
WRWN-FM	10	\$750.00	WSSI
WUBB-FM	5	\$225.00	WXMK
WXYY	10	\$175.00	WTTI
WTHA-AM	100	\$5000.00	WECC-FM
WAKB	88	\$3080.00	WRJY
			WCLK

Amdavit Report for PEP Spots

		Running November 2019
Spots Run	Spot Value	_
60		
60	\$2400.00	
90	\$900.00	
10	\$93.00	
10	\$68.50	
29	\$522.00	
10	\$150.00	
50	\$1000.00	
50	\$1000.00	
10	\$105.00	
10	\$250.00	
42	\$840.00	
15	\$975.00	
10	\$250.00	
10	\$250.00	
10	\$500.00	
10	\$500.00	
10	\$150.00	
10	\$200.00	
10	\$120.00	
10	\$100.00	
10	\$100.00	
10	\$300.00	
10	\$150.00	
10	\$500.00	
10	\$250.00	
10	\$300.00	
42	\$420.00	
25	\$150.00	
15	\$6000.00	
15	\$9000.00	
	60 60 90 10 10 29 10 50 50 50 10 10 10 10 10 10 10 10 10 10 10 10 10	60 \$3000.00 60 \$2400.00 90 \$900.00 10 \$93.00 10 \$93.00 10 \$93.00 10 \$93.00 10 \$93.00 10 \$93.00 10 \$93.00 10 \$150.00 50 \$1000.00 50 \$1000.00 10 \$150.00 10 \$105.00 10 \$250.00 11 \$975.00 10 \$250.00 10 \$250.00 10 \$250.00 10 \$250.00 10 \$250.00 10 \$250.00 10 \$250.00 10 \$100.00 10 \$100.00 10 \$100.00 10 \$100.00 10 \$100.00 10 \$100.00 10 \$100.00 10 \$100.00

RADIO & TV PROGRAMMING DECEMBER 2019



Georgia Association of Broadcasters 6 West Druid Hills Drive NE Atlanta, GA 30329 January 21, 2020 PEP Spot Affidavit Report for Georgia 811 Running December 2019

PEP Spots:

PEP Spots: Station Call Letters	Engle Der	Total Spots Bury 1765	East Volum	Total Spot Value: \$92713.60	
	Spots Run 30	Total Spots Run: 1765	Spot Value	Total spot value: \$92713.60	
WRHQ			\$540.00		
WNIV	21		\$1155.00		
WFSH	25		\$5000.00		
WDWD	56		\$8400.00		
WGKA	63		\$2520.00		
WLAQ	41		\$410.00		
WRBX	12		\$180.00		
WWEZ-LP	14		\$280.00		
WRJY	46		\$920.00		
WSSI	51		\$1020.00		
WXMK	45		\$900.00		
WLHR-FM	10		\$150.00		
WKLY	13		\$208.00		
WGST	10		\$1500.00		
WRDA	10		\$3000.00		
WCLK	15		\$975.00		
WBFA-FM	21		\$630.00		
WKCN-HD3	21		\$525.00		
WRLD	10		\$300.00		
WNEG	20		\$200.00		
WGUR	167		\$2505.00		
WBOJ	11		\$165.00		
WCGQ	11		\$330.00		
WKCN	11		\$275.00		
WKCN-HD2	11		\$275.00	Station Call Letters	Sp
WLTC	11		\$275.00	station can cetters	34
WLTC-HD2	11		\$110.00	WEXH-EM	
WRCG	11		\$165.00	WGCO	
WTHB	92		\$920.00	WRWN-FM	
WFXA-FM	58		\$2320.00	WUBB-FM	
WAKB	91		\$3185.00	WXYY	
WAEG	58		\$2900.00	WALR-FM	
WTHA-AM	102		\$5100.00	WSB	
WELR-FM	29		\$435.00	W/SB-FM	
WLAG	29			WSRV	
			\$390.00	WRFC	
WEWE-AM	26		\$390.00	WXKT	

Affidavit Report for PEP Spots Running December 2019

			Running December 2019
Station Call Letters	Spots Run	Spot Value	
WEXH-EM	10	\$400.00	
WGCO	38	\$1710.00	
WRWN-FM	10	\$750.00	
WUBB-FM	10	\$450.00	
WXYY	10	\$175.00	
WALR-FM	15	\$8250.00	
WSB	15	\$12000.00	
WSB-FM	20	\$9500.00	
WSRV	15	\$4500.00	
WRFC	14	\$280.00	
WXKT	14	\$168.00	
WGAU	14	\$700.00	
WNGC	14	\$700.00	
WGMG	14	\$140.00	
WPUP	14	\$210.00	
WPPL	14	\$280.00	
WJGA-FM	9	\$225.00	
WQCH	10	\$100.00	
WOKS	10	\$500.00	
WIOL-FM	10	\$250.00	
WIOL	10	\$150.00	
WEAM-FM	10	\$300.00	
WCKS	11	\$165.00	
WBTR-FM	11	\$165.00	
WKNG	11	\$116.60	
WWGA	14	\$210.00	
WLBB	12	\$84.00	
WZQZ	10	\$100.00	
WBYZ	10	\$250.00	
WBZY	5	\$100.00	
WUFE	10	\$90.00	
WXL	11	\$148.50	
WKKZ	11	\$242.00	
WTHO-FM	10	\$93.00	
WTWA	10	\$68.50	
WJTH	44	\$440.00	
WSNT	25	\$150.00	

RADIO & TV PROGRAMMING **OCTOBER, NOVEMBER, DECEMBER 2019**

PEP Spot Affidavit Report for Georgia 811 Running October 2019

PEP Spot Affidavit Report for Georgia 811 Running December 2019

OCTOBER



PEP Spots:			
Station Call Letters	Spots Run Total Spots Run: 646	Spot Value	Total Spot Value: \$118990.00
WFXL	18	\$540.00	
WSST-TV	10	\$170.00	
WATC-DT	26	\$1300.00	
WATC - DT2	15	\$750.00	
WGCL-TV	19	\$12350.00	
WGTA-TV	58	\$11600.00	
WPCH-TV	10	\$5000.00	
WSB-TV	11	\$4235.00	
WUPA	12	\$3000.00	
WXIA	14	\$5600.00	
WAGT	17	\$4250.00	
WFXG	13	\$2600.00	
WJBF	18	\$7650.00	
WRDW-TV	16	\$4800.00	
WRDW - DT2	17	\$5100.00	
WLTZ	14	\$1400.00	
WRBL	12	\$3900.00	
WTVM	9	\$1800.00	
WXTX	10	\$1000.00	
WGNM	25	\$875.00	
WGXA	13	\$1625.00	
WGXA 24-DT2	15	\$1875.00	
WMAZ-TV	27	\$4050.00	
WMGT-TV	13	\$1300.00	
WMGT-41-DT2	25	\$2500.00	
WPGA-TV	44	\$2420.00	
WJCL	10	\$2500.00	
WSAV-TV	19	\$3800.00	
WSAV 3-DT2	11	\$2200.00	
WSCG	14	\$2800.00	
WSCG 34-DT2	4	\$800.00	
WTOC-TV	14	\$2800.00	
WCTV	21	\$6300.00	
WCTV- DT2	10	\$3000.00	
WSWG	62	\$3100.00	

DECEMBER

\sim	
GAB	
T	

Georgia Association of Broadcasters 6 West Druid Hills Drive NE Atlanta, GA 30329 January 30, 2020

PEP Spots:			
Station Call Letters	Spots Run Total Spots Run: 616	Spot Value	Total Spot Value: \$107700.00
WFXL	10	\$300.00	
WSST-TV	20	\$340.00	
WATC-DT	30	\$1500.00	
WATC - DT2	14	\$700.00	
WGCL-TV	10	\$6500.00	
WGTA-TV	33	\$6600.00	
WPCH-TV	12	\$6000.00	
WSB-TV	16	\$6160.00	
WSB 2-DT2	13	\$5005.00	
WUPA	19	\$4750.00	
WAGT - DT2	12	\$3000.00	
WFXG	13	\$2600.00	
WJBF	10	\$4250.00	
WRDW - DT2	12	\$3600.00	
WLTZ	19	\$1900.00	
WRBL	10	\$3250.00	
WTVM	10	\$2000.00	
WXTX	12	\$1200.00	
WGNM	13	\$455.00	
WGXA	15	\$1875.00	
WGXA 24-DT2	15	\$1875.00	
WMAZ-TV	32	\$4800.00	
WMGT-TV	20	\$2000.00	
WMGT-41-DT2	22	\$2200.00	
WPGA-TV	38	\$2090.00	
WJCL	11	\$2750.00	
WSAV-TV	11	\$2200.00	
WSAV 3-DT2	17	\$3400.00	
WSCG	15	\$3000.00	
WSCG 34-DT2	15	\$3000.00	
WTOC-TV	23	\$4600.00	
WCTV	12	\$3600.00	
WCTV- DT2	10	\$3000.00	
WSWG	48	\$2400.00	
WTOC-DT2	24	\$4800.00	

NOVEMBER



Georgia Association of Broadcasters 6 West Druid Hills Drive NE Atlanta, GA 30329 January 30, 2020

PEP Spot Affidavit Report for Georgia 811 Running November 2019

WCTA-TV 35 S700.00 WPCH-TV 18 \$900.00 WSB-TV 16 \$6160.00 WSB-TV 16 \$355.00 WUPA 11 \$2250.00 WAGT 3 \$250.00 WAGT 13 \$2250.00 WAGT 13 \$2250.00 WAGT 14 \$2800.00 WRG 14 \$2800.00 WRDW-TV 12 \$3600.00 WRDW-TV 12 \$3600.00 WRRL 18 \$2000.00 WRRL 10 \$2000.00 WTM 10 \$2000.00 WGXA 14 \$1000.00 WGXA 14 \$1000.00 WGXA 14 \$1000.00 WGXA 13 \$455.00 WGXA 14 \$1750.00 WMCA-T+DT2 14 \$2400.00 WMCA-T+DT2 2400.00 \$2400.00 WACA-TV 12 \$2400.00	Station Call Letters	Spots Run Total Spots Run: 605	Spot Value	Total Spot Value: \$113332.0
WATC-DT 38 \$1900.00 WATC-DT2 9 \$450.00 WCC1-TV 18 \$11700.00 WCTA-TV 18 \$9000.00 WPCH-TV 18 \$9000.00 WSB_TV 16 \$6160.00 WSB_TO 16 \$6160.00 WSB_TOT 1 \$385.00 WUPA 1 \$2750.00 WXIA 2 \$800.00 WAGT 13 \$2520.00 WXIA 2 \$800.00 WRDW_DT2 13 \$3900.00 WRDW_TV 12 \$3600.00 WRRL 18 \$3580.00 WTX 10 \$1000.00 WRNA 13 \$455.00 WCXA 14 \$1750.00 WGCA-TV 12 \$2200.00 WGCA 14 \$1750.00 WGCA 14 \$1750.00 WGCA 19 \$2200.00 WGCA \$2200.00 \$1800.00	WFXL	10	\$300.00	
WATC - DT2 9 \$450.00 WGCL-TV 18 \$11700.00 WGCTA-TV 35 \$7000.00 WCTA-TV 35 \$7000.00 WSB-TV 16 \$6160.00 WSB-TV 13 \$31550.00 WAGT 13 \$31550.00 WRWTV 12 \$3600.00 WRDW - DT2 13 \$3900.00 WTX 10 \$1000.00 WRTX 10 \$1000.00 WGCA-14 \$1750.00 WGCA 24-DT2 14 WGCA 24-DT2 14 WGCA 24-DT2 14 WGCA 24-DT2 14 WGCA 14 \$2800.00 WGCA	WSST-TV	16	\$272.00	
WCCL-TV 18 \$11700.00 WCTA-TV 35 \$7000.00 WCTA-TV 18 \$9000.00 WSB-TV 16 \$6160.00 WSB-TV 16 \$385.00 WSB-TV 11 \$2750.00 WUPA 11 \$2750.00 WAGT 13 \$3250.00 WKGT 13 \$2800.00 WKRW 14 \$2800.00 WRDW-TD2 13 \$3900.00 WRDW-TD2 13 \$3900.00 WRXTX 10 \$1000.00 WRXTX 10 \$1000.00 WRXTX 10 \$1000.00 WCXA 24.072 14 \$1750.00 WCXA 24.072 14 \$1750.00 WACA 24.072 14 \$1200.00 WACA 24.072 24 \$2200.00 WACA 24.072 24 \$2200.00 WACA 24.072 14 \$1750.00 WACA 24.072 24 \$2200.00 WACA 24.072 14 <td>WATC-DT</td> <td>38</td> <td>\$1900.00</td> <td></td>	WATC-DT	38	\$1900.00	
WCTA-TV 35 \$700.00 WCPL-TV 18 \$900.00 WSB-TV 16 \$6160.00 WSB-TV 16 \$2050.00 WUPA 11 \$2250.00 WURA 2 \$800.00 WAGT 13 \$2550.00 WAGT 13 \$2250.00 WAGT 14 \$200.00 WBF 18 \$7650.00 WRDW-TV 12 \$3600.00 WRDW-TV 13 \$3900.00 WRTX 10 \$1000.00 WRRL 18 \$2000.00 WTM 10 \$2000.00 WGXA 14 \$100.00 WGXA <td< td=""><td>WATC - DT2</td><td>9</td><td>\$450.00</td><td></td></td<>	WATC - DT2	9	\$450.00	
WPCH-TV 18 9900.00 WSB-TV 16 \$6160.00 WSB-TV 1 \$3185.00 WSB-TOTZ 1 \$2750.00 WIAA 2 \$800.00 WAGT 13 \$2250.00 WAGT 14 \$2800.00 WBF 8 \$2560.00 WRACT 12 \$3600.00 WRDW-DTZ 13 \$1900.00 WRRL 18 \$2500.00 WRRL 10 \$1000.00 WRRL 10 \$2000.00 WGTA 10 \$1000.00 WGTA 10 \$2000.00 WGTA 13 \$455.00 WGCA 14 \$1750.00 WGCA 14 \$1200.00 WMCT-I-DT2 12 \$2400.00 WMCT-I-DT2 14 \$2100.00 WSA 12 \$2400.00 WSA 12 \$2400.00 WSA 12 \$2400.00 WSA </td <td>WGCL-TV</td> <td>18</td> <td>\$11700.00</td> <td></td>	WGCL-TV	18	\$11700.00	
WSB-TV16\$6160.00WSB-ZVT1\$385.00WUPA11\$2750.00WAGA2\$800.00WAGT13\$3250.00WAGT14\$2800.00WRDW-TO12\$3600.00WRDW-TO12\$3600.00WRDW-TD213\$1900.00WRDW-TD213\$1900.00WRTX10\$1000.00WRTX10\$2000.00WCNA13\$455.00WCNA13\$455.00WCNA14\$1750.00WCNA 24-DT214\$1750.00WAGT-TV12\$200.00WAGT-TV12\$1200.00WAGT-TV14\$1750.00WAGT-TV12\$2400.00WAGT-TV12\$2400.00WSAV-3DT214\$2800.00WSAV-3DT214\$2800.00WSGG14\$2800.00WSGG-34DT214\$2800.00WGCY-V12\$2800.00WGCY-TV14\$2800.00WGTY-DT29\$2700.00	WGTA-TV	35	\$7000.00	
NNSB 2-DT21\$385.00WUPA11\$2750.00WXIA2\$800.00WAGT13\$2550.00WFKG14\$2800.00WRDW-TV12\$1600.00WRDW-TV213\$3900.00WTZ10\$1000.00WTXA10\$2800.00WKTX10\$1000.00WCNA13\$455.00WCNA14\$1750.00WCNA13\$455.00WCNA 24DT214\$1750.00WCAS 24DT214\$1750.00WMCT-1V12\$2200.00WCAS 24DT214\$1200.00WCAS 24DT214\$1200.00WMCT-1V12\$2400.00WCAS 24DT214\$2400.00WCAS 24DT214\$2400.00WSAV 3-DT212\$2400.00WSAV 3-DT214\$2800.00WSCG14\$2800.00WSCG 34DT214\$2800.00WCTV12\$2800.00WCTV-DT212\$2800.00WCTV-DT212\$2800.00WCTV-DT214\$2800.00WCTV-DT214\$2800.00	WPCH-TV	18	\$9000.00	
WUPA 11 \$2250.00 WXA 2 \$800.00 WAGT 13 \$2250.00 WAGT 14 \$2800.00 WBF 14 \$7650.00 WRDW-TV 12 \$3600.00 WRDW-TV 12 \$3600.00 WRDW-TQ 13 \$3900.00 WRL 10 \$2000.00 WTM 10 \$2000.00 WGXA 10 \$2000.00 WGXA 10 \$2000.00 WGXA 14 \$1750.00 WGXA 14 \$1750.00 WGXA 24-DT2 14 \$1750.00 WMCT-I-DT2 24 \$2400.00 WMCT-I-DT2 12 \$2400.00 WMCT-I-DT2 12 \$2400.00 WSA-TV 9 \$1800.00 WSA-TV 9 \$1800.00 WSAS 3-DT2 12 \$2400.00 WSCG 14 \$2800.00 WSCGA 14 \$2800.00 <t< td=""><td>WSB-TV</td><td>16</td><td>\$6160.00</td><td></td></t<>	WSB-TV	16	\$6160.00	
XXIA 2 \$800.00 WAGT 13 \$2520.00 WFXG 14 \$200.00 WBF 18 \$7660.00 WRDW-TV 12 \$3600.00 WRDW - DT2 13 \$1900.00 WRRL 18 \$3680.00 WRTZ 10 \$1000.00 WRRL 18 \$200.00 WTXM 10 \$2000.00 WGXA 14 \$1750.00 WGXA 14 \$1750.00 WMGT-TV 12 \$22400.00 WMGT-TV 12 \$22400.00 WMGT-TV 12 \$22400.00 WMGT-TV 12 \$22400.00 WGCA 19 \$4750.00 WSAV-TV 9 \$1800.00 WSAV-TV 9 \$28400.00 WSGC3 14 \$2800.00 WSGC4 14 \$2800.00 WSGC3 14 \$2800.00 WSGC3-LDT2 14 \$2800.00 M	WSB 2-DT2	1	\$385.00	
WAGT 13 \$3250.00 WFXG 14 \$2800.00 WBF 18 \$7650.00 WRDW-TO 12 \$3500.00 WRDW-DT2 13 \$3900.00 WRT2 10 \$1000.00 WRBL 18 \$5850.00 WTVM 10 \$2000.00 WGXA 10 \$1000.00 WGXA 10 \$1000.00 WGXA 13 \$455.00 WGXA 24DT2 14 \$1750.00 WGXA 24DT2 14 \$1270.00 WMGT-1V 12 \$2100.00 WMGT-102 24 \$2400.00 WGCA-24DT2 14 \$1200.00 WMGT-1V 12 \$2100.00 WGCA-1V 9 \$1800.00 WGCA 14 \$2400.00 WGCA 14 \$2800.00 WSAV-3DT 9 \$1800.00 WSAV-3DT2 14 \$2800.00 WSGCG 14 \$2800.00	WUPA	11	\$2750.00	
WKXG 14 \$2800.00 WBF 18 \$7650.00 WRDW-DV 12 \$3600.00 WRDW-DT2 13 \$3900.00 WLT2 10 \$1000.00 WKRW 18 \$5850.00 WKRW 10 \$2000.00 WKRM 10 \$2000.00 WKRM 13 \$455.00 WGXA 14 \$1750.00 WGXA 2-DY 14 \$1750.00 WMGX-1V 12 \$2200.00 WMGX-1V 12 \$2200.00 WMGX-1V 12 \$2200.00 WMGT-1DT2 24 \$2400.00 WFCA-TV 12 \$2310.00 WGCA 14 \$2800.00 WSCA-TV 9 \$1800.00 WSC 34-DT2 14 \$2800.00 WSCG 34-DT2 14 \$2800.00 WGC 34-DT2 14 \$2800.00 WGC 34-DT2 14 \$2800.00 WGC 34-DT2 14 \$2800.0	WXIA	2	\$800.00	
WJRF 18 27630.00 WRDW-TV 12 \$1600.00 WRDW-DT2 13 \$3900.00 WRTZ 10 \$1000.00 WRRL 18 \$5850.00 WTVM 10 \$2000.00 WTXM 10 \$1000.00 WGXA 10 \$1000.00 WGXA 14 \$1750.00 WGXA 24-DT2 14 \$1750.00 WGXA 24-DT2 14 \$1200.00 WMCT-I-DT2 24 \$22400.00 WMCT-I-DT2 24 \$2310.00 WSAV-TV 9 \$1800.00 WSAV-TV 9 \$1800.00 WSAV-TV 12 \$2400.00 WSAV-TV 9 \$1800.00 WSAV-TV 12 \$2400.00 WSCG 14 \$2800.00 WSCG 34DT2 14 \$2800.00 WTC-TV 14 \$2800.00 WTC-TV 14 \$2800.00 WCTV-DT2 9 \$2700.00	WAGT	13	\$3250.00	
WRDW-TV 12 33600.00 WRDW-DT2 13 \$1900.00 WRTZ 10 \$1000.00 WRRL 18 \$8800.00 WTVM 10 \$1000.00 WRTX 10 \$1000.00 WGNA 13 \$455.00 WGXA 14 \$1750.00 WGCA 14 \$1200.00 WMGT-TV 12 \$2400.00 WMGT-TV 12 \$2400.00 WGCA-TV 42 \$2310.00 WSGA 19 \$475.00 WSGA 19 \$2400.00 WSGA 19 \$2310.00 WSGA 12 \$2400.00 WSGA 12 \$2400.00 WSGA 12 \$2400.00 WSGA 12 \$2400.00 WSGA 14 \$2800.00 WSGG 14 \$2800.00 WTOC-TV 14 \$2800.00 WCTV-DT2 9 \$2700.00	WEXG	14	\$2800.00	
WRDW - DT2 13 \$3900.00 WITZ 10 \$1000.00 WRBL 18 \$5850.00 WTTM 10 \$2000.00 WXTX 10 \$1000.00 WCM 13 \$455.00 WCKA 14 \$1750.00 WCKA 24-DT2 14 \$1750.00 WACT-TV 12 \$1200.00 WMGT-1-DT2 24 \$2400.00 WFCA-TV 19 \$4750.00 WSAV-3-TV 9 \$1800.00 WSAV-3-TV 9 \$1800.00 WSAV-3-TV 9 \$2800.00 WSCG 34-DT2 14 \$2800.00 WSCG 34-DT2 14 \$2800.00 WSCG 34-DT2 14 \$2800.00 WTO-TV 14 \$2800.00 WTC-TV 12 \$2800.00 WTC-TV 12 \$2800.00 WCTV 12 \$2800.00 WCTV-DT2 9 \$2700.00	WJBF	18	\$7650.00	
WITZ 10 TOOD.00 WRBL 18 \$\$850.00 WTVM 10 \$2000.00 WXTX 10 \$1000.00 WCMM 13 \$\$455.00 WCXA 14 \$1750.00 WCXA 24DT2 14 \$1750.00 WCXA 24DT2 14 \$1750.00 WMAZ-TV 35 \$5250.00 WMCT-14-DT2 24 \$2400.00 WFGA-TV 12 \$2310.00 WFGA-TV 9 \$1800.00 WSAV-TV 9 \$2400.00 WSGA 3-DT2 12 \$2400.00 WSGA 3-DT2 12 \$2400.00 WSGA 3-DT2 14 \$2800.00 WSGA 3-DT2 14 \$2800.00 WTC-TV 14 \$2800.00 WTC-TV 12 \$3600.00 WCTV DT2 9 \$2700.00	WRDW-TV	12	\$3600.00	
WRBL 18 \$\$8\$0.00 WTVM 10 \$2000.00 WTXN 10 \$1000.00 WGNA 13 \$455.00 WGXA 14 \$1750.00 WGXA 14 \$1750.00 WGAZ 14 \$1750.00 WMAZ-TV 35 \$5250.00 WMGT-I-DT2 24 \$2400.00 WMGT-I-DT2 24 \$2310.00 WGXA 19 \$1800.00 WSAV-TV 9 \$1800.00 WSAV-TV 12 \$2400.00 WSAV-TV 9 \$1800.00 WSAV-TV 12 \$2400.00 WSAV-TV 12 \$2400.00 WSAV-TV 12 \$2400.00 WSAV-TV 12 \$2400.00 WSCG 14 \$2800.00 WTCC-TV 14 \$2800.00 WTCC-TV 12 \$3600.00 WCTV- DT2 9 \$2700.00	WRDW - DT2	13	\$3900.00	
WTVM 10 \$2000.00 WTXN 10 \$1000.00 WGNM 13 \$455.00 WGXA 14 \$1750.00 WGXA 14 \$1750.00 WGAT-TV 12 \$2200.00 WMGT-TV 12 \$2200.00 WMGT-TV 12 \$2200.00 WMGT-TV 12 \$2310.00 WMGT-TV 19 \$4750.00 WSAV-TV 9 \$1800.00 WSAV-TV 9 \$2400.00 WSGS 14 \$2800.00 WSGC3 14 \$2800.00 WTC0-TV 14 \$2800.00 WTC0-TV 12 \$2800.00 WTCV 12 \$2800.00 WTCV-TV 14 \$2800.00 WTV- VT2 9 \$2700.00	WLTZ	10	\$1000.00	
WXTX 10 \$100.00 WGNA 13 \$455.00 WGXA 14 \$1750.00 WGXA 24DT2 14 \$1750.00 WMCX 24DT2 14 \$1750.00 WMGT41-DT2 24 \$2200.00 WMGT-1-DT2 24 \$2310.00 WGCA-7V 9 \$1800.00 WSAV-7V 9 \$1800.00 WSAV-3DT2 12 \$2400.00 WSGC 34-DT2 14 \$2800.00 WTC-7V 14 \$2800.00 WTC-7V 14 \$2800.00 WTC-7V 14 \$2800.00 WTC-7V 12 \$2800.00 WTC-7V 14 \$2800.00 WTCY 12 \$2800.00 WCTV 12 \$2800.00 WCTV-DT2 9 \$2700.00	WRBL	18	\$5850.00	
WGNM 13 \$455.00 WGXA 14 \$1750.00 WGXA 24-DT2 14 \$1750.00 WMAZ-TV 35 \$5250.00 WMAZ-TV 12 \$1200.00 WMGT-41-DT2 24 \$2400.00 WPG-A-TV 42 \$2310.00 WMGT-41-DT2 24 \$2400.00 WPG-A-TV 42 \$2310.00 WSAV-TV 9 \$1800.00 WSAV-TV 9 \$2400.00 WSCG 14 \$2800.00 WTOC-TV 14 \$2800.00 WCTV 12 \$3600.00 WCTV 12 \$2800.00 WTOC-TV 14 \$2800.00 WCTV-DT2 9 \$2700.00	WTVM	10	\$2000.00	
WGXA 14 \$1750.00 WGXA 24-DT2 14 \$1750.00 WGXA 24-DT2 14 \$1750.00 WMACT-TV 35 \$5250.00 WMGT-1F.0T2 24 \$2400.00 WPGA-TV 42 \$2310.00 WPGA-TV 9 \$1800.00 WSAV 3-DT2 12 \$2400.00 WSGS 4-DT2 14 \$2800.00 WSCG 34-DT2 14 \$2800.00 WTC-T/W 12 \$3600.00 WTC-TY 12 \$3600.00 WTCY-DT2 9 \$2700.00	WXTX	10	\$1000.00	
WCXA 24-DT2 14 \$1750.00 WMAZ-TV 35 \$5250.00 WMGT-TA 12 \$1200.00 WMGT-1-DT2 24 \$2400.00 WPCA-TV 42 \$2310.00 WPCA-TV 9 \$1800.00 WSAV-TV 9 \$2400.00 WSAV-TV 9 \$2800.00 WSCG 14 \$2800.00 WTCC-TV 14 \$2800.00 WCTV 12 \$3600.00 WCTV 12 \$3600.00 WCTV 12 \$3600.00 WCTV-DT2 9 \$2700.00	WGNM	13	\$455.00	
WMAZ-TV 35 \$5250.00 WMGT-TV 12 \$1200.00 WMGT-I-DT2 24 \$2400.00 WPGA-TV 42 \$2310.00 WJCL 19 \$4750.00 WSAV-TV 9 \$1800.00 WSGA-TV 12 \$2400.00 WSGA-TV 12 \$2400.00 WSCG 3-DT2 12 \$2400.00 WT0C-TV 14 \$2800.00 WTCV-TY 12 \$3600.00 WCTV 12 \$3600.00 WCTV-DT2 9 \$2700.00	WGXA	14	\$1750.00	
WMGT-TV 12 \$1200.00 WMGT-41-DT2 24 \$2400.00 WFG-A-TV 42 \$2310.00 WJCL 19 \$4750.00 WSAV-TV 9 \$1800.00 WSAV-TO 12 \$2400.00 WSCG 14 \$2800.00 WTOC-TV 14 \$2800.00 WCTV 12 \$3600.00 WCTV-DT2 9 \$2700.00	WGXA 24-DT2	14	\$1750.00	
WMGT-41-DT2 24 \$2400.00 WPGA-TV 42 \$2310.00 WPGL 19 \$4750.00 WSAV-TV 9 \$1800.00 WSAV 3-DT2 12 \$2400.00 WSGG 14 \$2800.00 WTOC-TV 14 \$2800.00 WCTV 12 \$3600.00 WCTV 12 \$3600.00 WCTV-DT2 9 \$2700.00	WMAZ-TV	35	\$5250.00	
WPGA-TV 42 \$23310.00 WPGL 19 \$4750.00 WSAV-TV 9 \$1800.00 WSAV3-DT2 12 \$2400.00 WSCG 14 \$2800.00 WTOC-TV 14 \$2800.00 WCTV 12 \$3600.00 WCTV-DT2 9 \$2700.00	WMGT-TV	12	\$1200.00	
WJCL 19 \$4750.00 WSAV-TV 9 \$1800.00 WSAV 3-DT2 12 \$2400.00 WSCG 14 \$2800.00 WTOC-TV 14 \$2800.00 WTOC-TV 12 \$3600.00 WCTV 12 \$3200.00	WMGT-41-DT2	24	\$2400.00	
WSAV-TV 9 \$1800.00 WSAV-3-DT2 12 \$2400.00 WSCG 14 \$2800.00 WSCG 34-DT2 14 \$2800.00 WTOC-TV 14 \$2800.00 WCTV 12 \$3600.00 WCTV-DT2 9 \$2700.00	WPGA-TV	42	\$2310.00	
WSAV 3-DT2 12 \$2400.00 WSCG 14 \$2800.00 WTOC-34-DT2 14 \$2800.00 WTOC-7V 14 \$2800.00 WCTV 12 \$3600.00 WCTV-DT2 9 \$2700.00	WJCL	19	\$4750.00	
WSCG 14 \$2800.00 WSCG 34-DT2 14 \$2800.00 WTOC-TV 14 \$2800.00 WCTV 12 \$3600.00 WCTV-DT2 9 \$2700.00	WSAV-TV	9	\$1800.00	
WSCG 34-DT2 14 \$2800.00 WTOC-TV 14 \$2800.00 WCTV 12 \$3600.00 WCTV- DT2 9 \$2700.00	WSAV 3-DT2	12	\$2400.00	
WTOC-TV 14 \$2800.00 WCTV 12 \$3600.00 WCTV- DT2 9 \$2700.00	WSCG	14	\$2800.00	
WCTV 12 \$3600.00 WCTV- DT2 9 \$2700.00	WSCG 34-DT2	14	\$2800.00	
WCTV- DT2 9 \$2700.00	WTOC-TV	14	\$2800.00	
	WCTV	12	\$3600.00	
W5WG 56 \$2800.00	WCTV- DT2	9	\$2700.00	
	WSWG	56	\$2800.00	

WSB-95.5 FM/ AM750

ne Start Date		End Date	Descript		Start/End Time		WTFSS	Leng		Rate	Туре	
1 03/25/19		04/20/19		n-on/Sign-off	9:00 AM-4:00 PM	MT	WTF	:30/	5	\$480	0.00 NM	
ots # Ch	Day	Air Date	Air Time	Description	Start/End T	ïme	Leng	th	Ad-ID		Rat	e
4 WSBA M	М	03/25/19	12:05 PM	M-F Sign-on/Sign-off	9:00 AM-4:	00 PM	:30	_	GA 811 BEFORE Y	YOU DIG		0.00
1 WSBA M	Т	03/26/19	03:55 PM	M-F Sign-on/Sign-off	9:00 AM-4:	00 PM	:30		GA 811 BEFORE Y	YOU DIG	\$48	0.00
2 WSBA M	W	03/27/19	09:03 AM	M-F Sign-on/Sign-off	9:00 AM-4:	00 PM	:30		GA 811 BEFORE Y	YOU DIG	\$48	0.00
3 WSBA M	Т	03/28/19	10:25 AM	M-F Sign-on/Sign-off	9:00 AM-4:	00 PM	:30		GA 811 BEFORE Y	YOU DIG	\$48	0.00
5 WSBA M	F	03/29/19	01:58 PM	M-F Sign-on/Sign-off	9:00 AM-4:	00 PM	:30		GA 811 BEFORE Y	OU DIG	\$48	0.00
Start Date	F	nd Date	Description	n	Start/End Time	MTWT	Tee	onath	Spots /	Data	Time	
03/25/19		4/20/19	Sa-Su 6a-			S-		Length	Week	Rate	Туре	
			and the second se	the second se	6:00 AM-9:00 AM	the second second		:30/	3	\$200.00		
		Air Date	Air Time	Description	Start/End Time	-	Length		<u>1-ID</u>		Rate	Тур
2 WSBA S M			07:50 AM	Sa-Su 6a-12a	6:00 AM-9:00	AM	:30	G	A 811 BEFORE YOU	J DIG	\$200.00	N
3 WSBA S M		03/30/19	08:32 AM	Sa-Su 6a-12a	6:00 AM-9:00	AM	:30	G	A 811 BEFORE YOU	J DIG	\$200.00	N
1 WSBA S M	5	03/30/19	08:52 AM	Sa-Su 6a-12a	6:00 AM-9:00	AM	:30	G	A 811 BEFORE YOU	DIG	\$200.00	N
Start Date		ad Data	Description						Spots /			
		nd Date	Description			MTWT		ength	Week	Rate	Туре	
03/25/19		4/20/19	Sa-Su 6a-			S-		30/	3	\$240.00	NM	
	_		Air Time	Description	Start/End Time	2	Length	Ac	I-ID		Rate	Тур
3 WSBA S M		03/30/19	09:50 AM	Sa-Su 6a-12a	9:00 AM-12:00	PM	:30	G	A 811 BEFORE YOU	DIG	\$240.00	N
2 WSBA S M		03/30/19		Sa-Su 6a-12a	9:00 AM-12:00	PM	:30	G	A 811 BEFORE YOU	DIG	\$240.00	NN
1 WSBA S M	5	03/30/19	11:59 AM	Sa-Su 6a-12a	9:00 AM-12:00	PM	:30	GA	A 811 BEFORE YOU	DIG	\$240.00	NN
		1	1.1						Spots /			
ne Start Date		End Date				MTWT		.ength	Week	Rate	Туре	
4 03/25/19		04/20/19	M-F 5a-6	and the second second share and the second	5a-6a	MTWT	F :	30/	5	\$150.00	NM	
oots # Ch		Air Date	Air Time	Description	Start/End Time	2	Length	Ad	-ID		Rate	Type
4 WSBA M	М	03/25/19	05:44 AM	M-F 5a-6a	5a-6a		:30	GA	811 BEFORE YOU	DIG	\$150.00	NM
3 WSBA M		03/26/19	05:51 AM	M-F 5a-6a	5a-6a		:30	GA	811 BEFORE YOU	DIG	\$150.00	NM
1 WSBA M			05:30 AM	M-F 5a-6a	5a-6a		:30	GA	811 BEFORE YOU	DIG	\$150.00	NM
2 WSBA M			05:22 AM	M-F 5a-6a	5a-6a		:30	GA	811 BEFORE YOU	DIG	\$150.00	NM
5 WSBA M	F	03/29/19	05:39 AM	M-F 5a-6a	5a-6a		:30	GA	811 BEFORE YOU	DIG	\$150.00	NM
ne Start Date		End Date	Descripti	on	Start/End Time	мтют	ESS I	ength	Spots / Week	Rate	Туре	
5 03/25/19		04/20/19	M-F			MTWT		15/	7	\$400.00		
oots # Ch	Day	Air Date	Air Time	Description	Start/End Time			the second s		\$400.00		Turne
7 WSBA M		03/25/19		M-F	6:00 AM-9:00		Length :15	<u>Ad</u> UT	ILITIESPROTECTION	NCTR 15	<u>Rate</u> \$400.00	Type NM
Line Start			Date Desc	cription	Start/End Time		TFSS	Length	Spots / Week	Rate	Туре	

Line Start Date		End Date	Descriptio	n	Start/End Time	MT	WTFSS	Length	Spots / Week	Rate	Туре	
5 03/25/19	12.5	04/20/19	M-F		6:00 AM-9:00 AM	MT	WTF-	:15/	7	\$400.00	NM	
Spots # Ch	Day	Air Date	Air Time	Description	Start/End	Time	Length		d-ID		Rate	Ty
1 WSBA M	М	03/25/19	06:39 AM	M-F	6:00 AM-9	:00 AM	:15		TILITIESPROTECTIO		\$400.00	N
2 WSBA M	т	03/26/19	06:58 AM	M-F	6:00 AM-9	:00 AM	:15	Ĩ	TILITIESPROTECTIO		\$400.00	NI
6 WSBA M	W	03/27/19	06:37 AM	M-F	6:00 AM-9	:00 AM			TILITIESPROTECTIO		\$400.00	N
4 WSBA M	т	03/28/19	08:30 AM	M-F	6:00 AM-9				TILITIESPROTECTIO		\$400.00	
3 WSBA M	F	03/29/19	07:14 AM	M-F	6:00 AM-9				TILITIESPROTECTIO		\$400.00	N
5 WSBA M	F	03/29/19	08:59 AM	M-F	6:00 AM-9	:00 AM	:15	U	TILITIESPROTECTI	ONCTR 15	\$400.00	N
					Total Spots		2	23				
Payment	Ter	ms 30 (davs						G	ross Total	\$7,27	0.00
Due Date									Agency Co	ommission	\$	0.00
									Net An	nount Due	\$7,27	0.00

The River 97.1

e Start Date	End Date	Descriptio	on	Start/End Time	MTWTFSS	Length	Week	Rate	Туре	
1 03/25/19	04/20/19	Morning I	Drive	6a-10a	MTWTF-	:15/	10	\$130.00) NM	1
ds # Ch Day	Air Date	Air Time	Description	Start/End Tir	ne Lengt	h Ad-	ID		Rate	Ty
4 WSRV M	03/25/19	06:21 AM	Morning Drive	6a-10a	:15	GA	811 15 040312		\$130.0	0 N
22 WSRV M	03/25/19	09:34 AM	Morning Drive	6a-10a	:15	GA	811 15 040312		\$130.0	0 N
23 WSRV T	03/26/19	06:21 AM	Morning Drive	6a-10a	:15	GA	811 15 040312		\$130.0	0 N
1 WSRV T	03/26/19	08:22 AM	Morning Drive	6a-10a	:15	GA	811 15 040312		\$130.0	0 N
2 WSRV W	03/27/19	08:22 AM	Morning Drive	6a-10a	:15	GA	811 15 040312		\$130.0	0 N
21 WSRV W	03/27/19	09:28 AM	Morning Drive	6a-10a	:15	GA	811 15 040312		\$130.0	0 N
3 WSRV T	03/28/19	06:15 AM	Morning Drive	6a-10a	:15	GA	811 15 040312		\$130.0	0 N
25 WSRV T	03/28/19	08:52 AM	Morning Drive	6a-10a	:15	GA	811 15 040312		\$130.0	0 N
5 WSRV F	03/29/19	06:16 AM	Morning Drive	6a-10a	:15	GA	811 15 040312		\$130.0	0 N
24 WSRV F	03/29/19	08:23 AM	Morning Drive	6a-10a	:15	GA	811 15 040312		\$130.0	0 N
							Spots /			
Line Start Date	End D	ate Descri	ption	Start/End Time	MTWTFSS	Length	Week	Rate	Туре	
2 03/25/19	04/20	/19 Sa-Su	6a-12a	6:00 AM-7:00 PM	S-	:30/	5	\$90.00	NM	
Spots # Ch [Day Air D	ate Air Time	Description	Start/End Tir	ne Length	Ad-II	<u>D</u>		Rate	Type
13 WSRV S	6 03/30	0/19 03:56 PM	A Sa-Su 6a-12a	6:00 AM-7:0	0 PM :30	GA 8	B11 BEFORE YC	UDIG	\$90.00	NM
1 WSRV S	6 03/30	0/19 06:29 AM	A Sa-Su 6a-12a	6:00 AM-7:0	0 PM :30	GA 8	B11 BEFORE YC	UDIG	\$90.00	NM
14 WSRV S			A Sa-Su 6a-12a	6:00 AM-7:0	0 PM :30	GA 8	B11 BEFORE YC	UDIG	\$90.00	NM
3 WSRV S				6:00 AM-7:0			B11 BEFORE YC		\$90.00	NM
2 WSRV S	5 03/30	0/19 10:59 AN	A Sa-Su 6a-12a	6:00 AM-7:00	0 PM :30	GA 8	B11 BEFORE YC	U DIG	\$90.00	NM
				Total Spots		15				
Payment T	erms 3	30 days					(Gross Total	\$1,750	0.00
Due Deter										0.00

Due Date: 04/30/2019

Agency Commission \$0.00

Net Amount Due \$1,750.00

11Alive (NBC Affiliate) – August 9, 2019 ATLANTA & COMPANY - 11am—noon Cliff Meidl and Megan Estes Interview

11 ALIVE



tay safe around power lines and learn about Georgia ublished: 3:46 PM EDT August 9, 2019 pdated: 3:44 PM EDT August 9, 2019

11 ALIVE



August 9, 2019 NBC Chl 11

Stay safe around power lines and learn about Georgia 811 on 'Atlanta & Company'

Published: 3:46 PM EDT August 9, 2019 Updated: 3:44 PM EDT August 9, 2019



WALB10 – ALBANY, GA APRIL 25, 2019



WATCH LIVE NEWS WEATHER THE LOCKER ROOM REPORT INTERA

SAFE AND SOUND

Safe and Sound: Call 811 before you dig



Safe and Sound: call 811 before you dig

By Tesia Reed | April 25, 2019 at 5:42 AM EDT - Updated April 25 at 5:42 AM



By Tesia Reed | April 25, 2019 at 5:42 AM EDT - Updated April 25 at 5:42 AM

ALBANY, GA (WALB) - April is safe digging month and whether the project is large or small you need to call 811 before you dig.



4

"Anybody that does any digging needs to call 811," said Brad Winborne with the city of Albany.

Experts say no matter the size of the digging project, calling 811 can save you a headache and prevent the loss of utility service in your neighborhood.

This goes for homeowners and professionals.

"You have to contact at least two business days prior to your project beginning just to give the utilities enough time to respond," said Megan Estes with Georgia 811.

The campaign encourages you to call that number before you dig a hole in your yard to find out if there are underground utility lines where you want to dig. Those companies will send experts to your home and help you find the spots where a line may be buried.

They will look over the land for free and check for any water, gas, or sewer pipes, telecommunications or power lines and let you know if it is okay to dig.

APRIL 25, 2019 Albany, GA



WALB10 – ALBANY, GA APRIL 25, 2019

They will locate those underground lines with paint or flags and let the utility companies know that you plan to start digging.

"The system is free- GA 811, the service, the call - everything is free so we do additionally recommend that contact for hand digging. There's really no reason not to do it because you can also experience damages and injury just with hand tools," said Estes.

"Main thing is bodily injury is one of the most important things but also it protects whatever utilities that are in the ground from having any interruptions," said Winborne.

So remember, before you do any digging you will want to call 811 or you can also make the <u>request online</u> or through their new app on your phone.

Have an idea for a 'Safe and Sound' segment? Tell us about it here.

Copyright 2019 WALB. All rights reserved.



APRIL 25, 2019– Albany, GA



WFXG– AUGUSTA, GA AUGUST 11, 2019

LOCAL NEWS

1

3

Georgia Power and Georgia 811 team up for National 811 day



By Sydni Moore | August 11, 2019 at 6:09 PM EDT - Updated August 11 at 6:54 PM

AUGUSTA, GA (WFXG) - Georgia Power and Georgia 811 has teamed up for several years to raise awareness for National 811, Sunday Aug 11.

Georgia Power works with Georgia 811 to prevent damage from underground utilities by promoting public safety to comply with the Georgia Dig Law. They've asked any customer who plans to do a dig project in their yard, such as putting in a new mailbox, to call Georgia 811.

"We've been able to get so many Georgia power customers in on the Georgia 811 request and that we've had 440,000 request for locating underground powerlines in their own yard and it's just a safety precaution, it's against the law not to do it," Allison Gregoire, Georgia Power spokesperson said.

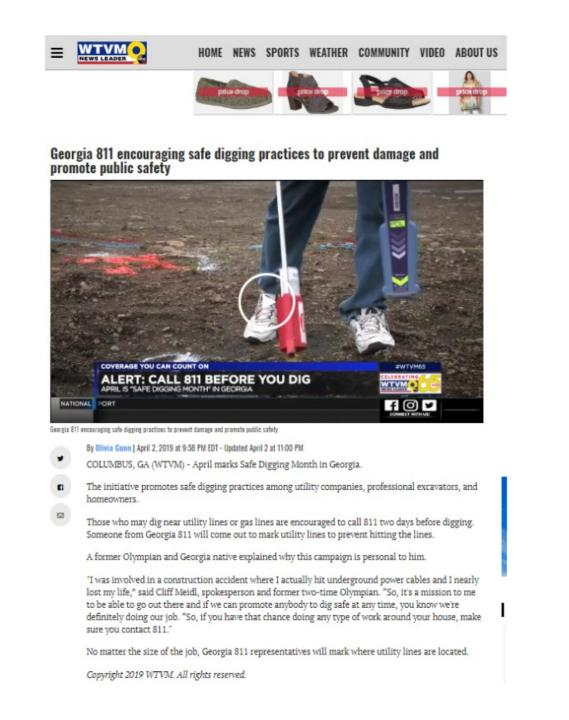
This service is free to customers so if you've missed this year's opportunity to be assisted by <u>Georgia 811</u> visit their website.

Copyright 2019 WFXG. All rights reserved.

AUGUST 11, 2019 Albany, GA



WTVM – COLUMBUS, GA APRIL 2, 2019



APRIL 22, 2019 Columbus, GA



CLIFF MEIDL MEDIA TOUR APRIL 2019

PMB BROADCASTING COLUMBUS LLC



APRIL 2019

WJBF CHANNEL 6 AUGUSTA, GEORGIA



WTHB-FM PRAISE 96.9 and 1550 with CARL THORNTON, JR.

AUGUSTA, GEORGIA



Southern Company News Briefing for Monday, August 12, 2019

DATE: MONDAY, AUGUST 12, 2019 6:30 AM EDT

TODAY'S TABLE OF CONTENTS

GEORGIA POWER

Georgia Power, Georgia 811 Team Up For National 811 Day.

In a <u>press release</u> (8/9), Georgia Power announced that it and Georgia 811 "have teamed up once again to raise awareness for National 811 Day on August 11." On Friday, employees at Georgia Power's Customer Care Center were visited by Georgia 811 mascot Digger Dog "to help them

become more familiar with digging notification requirements." In addition, underground location technicians "demonstrated the tools and techniques used as they actually located and marked live underground lines onsite." Georgia Power Vice President of Customer Services Kevin Kastner said, "The safety of our employees and our communities is our top priority and having Georgia 811 and Digger Dog visit was a great reminder for our team of one way.we can help our customers stay safe and prevent costly power outages from digging accidents. ... This translates into our teammates being able to help customers understand the importance of contacting 811 to have underground power lines and other buried utilities marked before starting digging projects." Georgia Power said it works with Georgia 811 every day "to ensure that projects are safe and comply with the 'Georgia Dig Law." In the first half of 2019, Georgia Power responded to 440,000 requests to make underground power lines. The company "reminds customers of the importance of calling 811 or visiting Georgia811.com, to enter a location request at least two days before they dig." Georgia Power and Georgia 811 have produced a public safety announcement that "demonstrates how quick and easy it is to have underground lines identified." Southern Company (8/9), Business Insider (8/9, 3.67M), Yahoo! Finance (8/9), NASDAQ (8/9, 271K), Morningstar (8/9, 73K), MarketScreener (8/9), and the Albany CEO (GA) (8/12) picked up the press release.



WTGS-TV Savannah, GA (8/9, Brock) reported online, "There is no charge for 811 location requests and contacting 811 is also recommended for smaller, manual jobs, such as planting trees, installing fences or mailboxes or other digging activity." When Georgia 811 receives a request, it "notifies affected member utility companies, who send a professional technician to identify and mark underground lines."



SAVANNAH



COLUMBUS



ATLANTA- WXIA-TV



ATLANTA

SOCIAL MEDIA PICK UP's- TWITTER– 2,500 impressions from FRIDAY August 9, 2019, Digger Dog tweet/ 2700 from Sunday Locator Tweet, including a total of 10 retweets between the two, including by a PSC Commissioner and Edison Electric Institute.

FACEBOOK, 5800 impressions from Friday August 9, 2019 post including 7 shares and more than 200 engagements between the two.





2019

April is Nativ

essionave utility y mechanized y within 10 feet of a 11 even if you plan ing where underground before digging will help and/or expense. The Georgia Public Seice Commission joint Governor Nathan for a second mind all Georgian and the is National Digging Month Sector requires anyone gians to exeavate in where underground utilities in are located to call 8-1-1 before they dig. The process is simple and can prevent major damage that can endanger

Piper and the standards offer any concern with the Piper at and Hazardous Maerials Safety Administration. The Commission's program is rated one of the top five in the nation and serves as a model for other states to follow in reducing damages to underground utilities.

Using these programs, the in Commission provides trainRestals PLEASE red on the de en sou part les which cae still a sais by contacting our

ids and legan oliboys, bergie stano project calling 811 starts the p oreatest cause of the start ral gas pipelines of the vators. Third Party wers with

ore t

ike a na notify us e such as al

the pipeline operator. Please report any damage utilities cted signs of damage pipeline. If you

erground as well as hom

eryone. Please watch for where natural gas pipelines



Of Reginatory Unliky Commissioners (NARUC) to prevent damages from occurring to the state's underground utility facilities. Our common goals are to prevent the disruption of utility services and personal injuries that result from accidents which damage underground facilities." The Georgia Public Serv-

ice Commission is charg with the enforcement of state's underground damage prevents It's free and it's the law. A simple phone call can prevent the disruptions and economic losses that can occur y underground utilities damaged." Commission Everett of

DOT Quarterly Meetings 2019

TOTAL ATTENDED MEETINGS: 22 ATTENDEES: 990




EDEN Training 2019

TOTAL TRAINED : 765

TOTAL CLASSES: 232

We added a new department to dedicated to training web users called Web Help Desk under the direction of Liaison Director Holly Files



GUFPA TRAINING 2019

TOTAL CLASSES: 10 TOTAL COMPANIES: 11 TOTAL TRAINED: 49





Member Visits 2019

TOTAL MEETINGS: 205

Pipeline Safety Meetings 2019

TOTAL MEETINGS: 13

ATTENDEES: 486



Tradeshows 2019

EVENTS: 15 ATTENDEES: 95,765

EVENT NAME	ATTENDEES
American Public Works Assoc- Georgia Chapter	1260
Build Expo- Atlanta (Cobb Galleria)	1900
Construction Education Foundation of Georgia - Career Expo	8615
Electric Cities of GA Eng & Op Exchange	184
Farm Bureau Annual Convention	1400
Georgia Electric Membership Cooperative Spring Conference	102
Georgia Hispanic Construction Association Trade Show	115
Georgia Municipal Association - Gas Annual Meeting	140
Georgia Municipal Association - Gas Pipeline Safety Seminar- Spring Conf.	224
Georgia Rural Water Association Spring Conference	640
Georgia Telephone Association	270
Landscape University/Urban Ag Expo	700
Plumbing Heating Cooling Contractors Association of Georgia Trade Show	215
Sunbelt Expo- Moutrie, Ga.	80,000
Total Potential Reach for Trade Show Events	95765

Utility Coordinating Committee Participation 2019

ATTENDED MEETINGS: 196 ATTENDEES: 4,181







by callin April is Nat

n power line ig cause result

is the best way to prevent

Everyone

loses

damage to our underground

when underground utilities

are damaged. We are pleased to work together with Geor-

gia 811, our federal partners,

and the National Association of Regulatory Utility Com-

vent damages from occurring to the state's underground

goals are to prevent the dis-ruption of utility services and

personal injuries that result

from accidents which damage underground facilities. The Georgia Public Ser ice Commission is char with the enforceme state's undergro damage preve

utility facilities. Our comm

oners (NARUC) to pre-

utilities.

mis

ice Con

nd all G

Nati

one

ssionve utility mechanized within 10 feet of 11 even if you plan where underground e digging will help d/or expense. Protection Center before free of charge, Call at least 48

ore than 10 working days, excludds and legal olidays, before starting 811 starts the pro

vators. Third Party refers to those oththe pipeline operator. Please report any pipeline. If you cted signs of damage ease immediately ke a natural gas p notify us even if t e seems to be minor, such as a scr

> eryone. Please watch for where natural gas pipelines

> > YOUR DIG

7411 or 8

The Georgia Public and Hazardous Ma-Governor Nat s Safety Administration. The Commission's program is rated one of the top five in ns to excavate the nation and serves as a where underground utilities model for other states to folare located to call 8-1-1 below in reducing damages to fore they dig. The process is underground utilities. simple and can prevent major Using these programs, the damage that can endanger and inconvenience our communities and cause economic disruption. Damage from excavation activities to gas and

Commission provides train ing and education for ex tors and utilities in o avoid accidents use exp water pipelines, along with Invited sewer systems and buried

st with the

as well as homee helps all excavators with the law

Commis "Bubba" McDonald said, "I want to remind anyone who excavates to call before you dig by placing a call to 8-1-1. It's free and it's the law. A simple phone call can preven the disruptions and ecor losses that can occur underground util damaged." Comm Everett

tered o

13

BUILD EXPO WEBSITE



Target Audience: anyone Digging below grade in Georgia

www.buildexpo.com Event July 17–18, 2019

CHEROKEE COUNTY FIRE & EMERGENCY SERVICES cherokeecountyfire.org



Cherokee County Fire & Emergency Services

Home Public Safety & Education Fire Marshal Links and Resources Maps About Us Contact Us

April is Safe Digging Month

March 27, 2019

Cherokee County Fire & Emergency Services presented a proclamation at fire headquarters to members of the Cherokee County Division of the Georgia Utility Coordinating Council (GUCC) in recognition of April – Safe Digging Month.

Why is April Safe Digging Month? According to consumer behavior trends. April marks the beginning of the peak period for outdoor digging projects in Georgia and nationwide. Georgia 611 wants the cafe digging message to be at the forefront of consumers imide during this time. Improper digging not only results in service interruption, environmental damage and threats to public safety, but increases the faist of injury to public addrept personnel equested to protect and prevent injury to oblices. The vace any prevent one digging accident from occurring, this protects our own fire personnel and we have been successful with this effort." added Prather.

According to Lori Jones, who works with Cherokee County Engineering and is Chairman of the local GUCC, "Darrell Mitchell, Special Operations Chief, represents Cherokee County Fire Department in the GUCC with attendance and participation by updating the group of gas line damages that have occurred within the courty" Mitchell also participates with the Georgia Pipeline Emergency Response Initiative (GPERI) training which prepares fire departments in prevention and managing pipeline incidents.

Georgia 811 is a nonprofit corporation dedicated to preventing damage to Georgia's underground utilities and promoting public safety. The organization functions as a communication system, connecting our member utility companies with professional exceretors and homeowners who are planning mechanized digging activity such as excervation, tunneling, grading, boring and demotiton. Remember, belore you dig, call 811.

To learn more about Georgia 811, visit Georgia811.com.


urres/Image/eventnics/1850-2 inc

go back



MARCH 27, 2019

CITY OF WINDER SOCIAL MEDIA POSTS AUGUST 9-11, 2019



What outdoor plans to you have this weekend? If they involve digging, there is a number you need to know – 811. www.Georgia811.com #GA811



GEORGIA811.COM Georgia 811 Georgia 811 is a nonprofit corporatio...





Today on 8/11 Georgia 811 wants to remind you that safe digging is no accident. Contacting 811 before you dig saves lives, prevents injury and service interruptions, keeps you from having to pay for costly repairs or fines. www.Georgia811.com



Know what's **below.** Call 811 before you dig.

Colonial Pipeline Facebook Post GA811 tagged

Verizon LTE	7:29 PM	ê 💷
<	Page Mentions	
Colonial P 8 hrs · 🔇	Pipeline Co.	ம்
business days and state one-call cer operators who wil	ead of time. When nter will notify unde Il mark the approxi lities including p	erground utility mate location of
#Community #pi #colonialpipeline	ColonialCulture lence #ColonialPi pelines #callbefor 811 #call811befor wbeforeyoudig #P	eyoudig eyoudig #call811

Tagged on 12-3_2019

YEAR OF GIVEAWAYS

Georgia 811 started a "Year of Giveaways" on Facebook/Twitter and Instagram to increase followers and grab a larger market.

Facebook/Twitter prizes were pulled and awarded on the 15th of the month. Instagram prizes winners were pulled on the last day of the month.

FACEBOOK- For 2019, we started with 2,858 and finished with 4,663 followers.

INSTAGRAM– For 2019, we started the year with 220 followers and finished with 696





Our April Big Prize Winner of \$5000 Home Depot Gift Cards (pictured left)

David Eberhart of Watkinsville Below– IPAD winner Debra Clay– Loganville





2019

April is Nation

y mechanized y mechanized y within 10 feet of y within 10 feet of

service free of charge. Call at least 48 more than 10 working days, excludids and legal folidays, before starting inc project calling **811** starts the propolerground utility in the rereatest cause of action re-

avators. Third Party refers to those othavators. Third Party refers to those oththe pipeline operator Please report any ected signs of damage and pipeline. If you ke a natural gas pipeline dease immediately notify us even if the pipeline seems to be minor, such as a screen and the

eryone. Please watch for where natural gas pipelines

7411 or 8 elov

ice Comn Governor Nath mind all Ge Nat es any one and is to excavate where underground utilities are located to call 8-1-1 before they dig. The process is simple and can prevent major damage that can endanger and inconvenience our communities and cause economic disruption. Damage from excavation activities to gas and water pipelines, along with systems and b COMPT. mod 10 (201

1 is the best way to prevent damage to our underground utilities. loses Everyone when underground utilities are damaged. We are pleased to work together with Georgia 811, our federal partners, and the National Association of Regulatory Utility Com-missioners (NARUC) to prevent damages from occurring to the state's underground utility facilities. Our common goals are to prevent the disruption of utility services and personal injuries that result from accidents which damage underground facilities."

The Georgia Public Serv ice Commission is charge with the enforcement of state's underground damage prevents ground of other and standards other agreement with the -Popule and Hazardous Materials Safety Administration. The Commission's program is rated one of the top five in the nation and serves as a model for other states to follow in reducing damages to underground utilities.

PDI FASI

contai

Using these programs, the ssion provides train Commi ing and education for excar tors and utilities in o avoid accidents cause expe ofter with closely rks Inc. which acn the national dated "Call beaber 8-1-1. system is free

to contractors and excavators as well as homeowners and helps all excavators conwith the law.

Commissioner Clauren "Bubba" McDonald said, "I want to remind anyone who excavates to call before you dig by placing a call to 8-1-1. It's free and it's the law. A simple phone call can prevent the disruptions and economilosses that can occur y underground utilities damaged."

Commissi Everett a fore

811 Material Distribution

2019 PR Material = 33,802

Total Members = 87

Total Contractors = 75

Total Community/Sponsors = 19

2019 Banners and Yard Signs

4x8 Banners = 174/ Spanish-7

4x2 Banners = 127

Yard Signs= 140



Billboard Distribution 2019







Billboard Distribution

BILLBOARD COMPANY	Panel	LOCATION	MARKET	POST DA	TE DROP D	ATE RE	ETAIL VALUE	WEEKLY ADVERTISING IMPRESSIONS	MONTHS UP	VALUE RECEIVED TO DATE	WEEKLY ADVERTISING IMPRESSIONS DELIVERED TO DATE
32 Posters 3 Bulletins		SPRING 2019									
Lamar Advertising Augusta	922 4061	US Highway 1 South @ Richards Avenue Gordon Highway east of Barton Chapel Road	Augusta Augusta	3/13/2019 3/14/2019	5/29/2019 5/14/2019			53,743 52,124	2.50 2.00	\$ 1,875.00 \$ 1,500.00	537,430 416,992
Lamar Advertising	92	Turner McCall north of Ledbetter Interchange	Rome	3/12/2019	4/29/2019			55,104	1.50	\$ 1,125.00	330,624
Rome	70137 80015	Highway 278 east of Floyd Way Highway 41 across from Echota BBQ	Cedartowr Calhounh	3/14/2019 3/14/2019	5/7/2019 5/6/2019	\$		25,260 27,055	1.75 1.75	\$ 1,312.50 \$ 1,312.50	176,820 189,385
Lamar Advertising	1240	Atlanta Highway 145 feet east of Jimmy Daniel	Athens	3/11/2019	5/12/2019	\$		107,489	2.00	\$ 1,750.00	859,912
Athens	1736 1937	Lexington Road @ Winterville Road Macon Highway 900 feet north of South Lumpkin	Athens Athens	3/14/2019 3/11/2019	4/30/2019 6/14/2019	\$	875.00	73,403 34,030	1.50 3.00	\$ 1,312.50 \$ 2,625.00	440,418 408,360
	90591	US 29 500 feet north of Loop 10	Athens	3/12/2019	6/14/2019	\$		53,629	3.00	\$ 2,625.00	643,548
Lamar Advertising Savannah	17102	Bay Street 25 feet west of Lissner Avenue Gulfstream 2nd west of Highway 21	Savannah Savannah		7/1/2019 6/5/2019	\$	900.00	51,800 18,375	4.00	\$ 3,600.00 \$ 2,700.00	828,800 220,500
BULLETIN	40031	Highway 80 west of Old Louisville Road	Savannah		Still post			75,321	SEE BELOW		
Outfront Media Columbus	10700 12360	18th Street west of 7th Avenue North X-Way.8 miles west of Cooper Creek	Columbus Columbus		4/16/2019 4/17/2019	\$		56,824 76,065	1.00	\$ 750.00 \$ 750.00	227,296 304,426
Clear Channel Outdoor	3006 3052	Joeseph E Lowry Boulevard 350 feet north of Jefferson	Atlanta	3/11/2019	6/6/2019 5/14/2019	\$	950.00	19,335 32,999	3.00	\$ 1,950.00 \$ 1,900.00	154,680 263,992
Atlanta		Highway 78 45 feet east of Mosley Drive Bells Ferry Road 75 feet north of Dockside Drive	Douglasvi Acworth	3/11/2019	5/6/2019	\$	950.00	32,999 35,177 31,914	2.00 2.00 2.00	\$ 1,900.00 \$ 1,900.00 \$ 1,900.00	281,416
	3951	Campbellton Road 125 feet west of Childress Riverdale Road 25 feet north of Higgins Drive	Atlanta Riverdale	3/11/2019 3/11/2019	5/6/2019 5/13/2019	\$	950.00	61,088	2.00	\$ 1,900.00	255,312 488,704
	4127	University Boulevard 500 feet east of Pryor Road Forest Parkway 510 feet east of North Parkway	Atlanta Lake City	3/11/2019 3/11/2019	5/31/2019 9/23/2019		950.00	48,962 60,749	2.50 6.25	\$ 2,375.00 \$ 5,937.50	489,620 1,518,725
	4371	Lavista Road 150 feet east of Briarcliff Drive Bells Ferry Road 200 feet south of Old Bascomb Road	Atlanta Acworth	3/11/2019 3/11/2019	5/6/2019 6/11/2019	\$	950.00	67,603 107,884	2.00	\$ 1,900.00 \$ 6,412.50	540,824 2,697,100
BULLETIN	192021 9700	Jonesboro Road .5 miles south of Forest Parkway Highway 85 south of Lees Mill Road	Lake City Atlanta	3/11/2019 3/14/2019	10/1/2019 Still post	ed \$		58,373 255,199	6.75 SEE BELOW	\$ 6,412.50	1,459,325
Standard Outdoor St Mary's	3213	State Route 40 South 100 feet east of Mariners Drive	St. Mar	/s 5/10/20	19 6/28/2	019	\$ 750	.00 13,700	1.50	\$ 1,12	5.00 82,200
Lamar Advertising	30081	Mercer University Drive @ Woodfield Road	Macon	3/4/201			\$ 800		1.50		0.00 250,770
Macon	30661 37621	Riverside Drive north of Ingleside Drive GA 247 @ Green Street	Macon Macon	3/4/201			\$ 800 \$ 800		1.50		0.00 283,542 0.00 267,000
	37781 38373	GA 247 north of Highway 96 Houston Lake Road 1000 feet north of Highway 96	Macon Warner	3/4/201 3/4/201	9 4/24/2	019	\$ 800	.00 32,664	1.50	\$ 1,20	0.00 195,984 0.00 326,532
	39601 39614	US 341 North @ Ball Street facing north US 341 North @ Ball Street facing south	Perry	3/4/20	9 4/22/2	019	\$ 800 \$ 800	.00 12,110	1.50	\$ 1,20	0.00 72,660 0.00 88,218
	82121	Russel Parkway east of I-75	Warner	3/4/201	9 7/3/20	19	\$ 800	.00 38,487	4.00	\$ 3,20	0.00 615,792
BULLETIN	36041	Mercer University Drive @ Bloomfield Road	Macon	3/4/20	a 2011t	posted	\$ 1,200.	00 104,179	SEE BEL		
33 posters 3 Bulletins Outfront Media	134001	FALL 2019									
		Hamilton Hoad north of Dale Avenue	Colum	bus 10/15/	2019 1561	Dosted	\$ 75	50.00 36,335	1.00) \$	750.00 145,340
<u>Columbus</u>	174251 4915		Colum Colum Colum	bus 10/15/	2019 Still	posted posted posted	\$ 75	50.00 36,335 50.00 13,801 50.00 44,036	1.00) \$	750.00 145,340 750.00 55,204 750.00 176,144
Lolumbus Lamar Advertising	174251	South Lumpkin road south of Walker Street North X-Way south of Armour Road	Colum	bus 10/15/ bus 10/15/	2019 Still 2019 Still	posted	\$ 75 \$ 75	50.00 13,801 50.00 44,036 00.00 19,522	1.00 i 1.00) \$) \$	750.00 55,204
	174251 4915	South Lumpkin road south of Walker Street North X-Way south of Armour Road Broadway @ Thomas Street Log Cabin Drive north of Chambers Road	Colum Colum Macor Macor	bus 10/15/ bus 10/15/ 10/14/ 10/14/	2019 Still 2019 Still 2019 Still 2019 Still 2019 Still	posted posted posted posted	\$ 75 \$ 75 \$ 75 \$ 80 \$ 80	50.00 13,801 50.00 44,036 00.00 19,522 50.00 16,932	1.00 1.00 1.00 1.00 1.00) \$) \$) \$) \$	750.00 55,204 750.00 176,144 800.00 78,088 800.00 67,728
Lamar Advertising	174251 4915 30901 31752 32033 32952	South Lumpkin road south of Walker Street North X-Way south of Armour Road Broadway @ Thomas Street Log Cabin Drive north of Chambers Road Vineville Avenue @ Brookdale Avenue Shurling Drive east of Knightsbridge Drive	Colum Colum Macor Macor Macor Macor	bus 10/15/ bus 10/15/ 10/14/ 10/14/ 10/14/ 10/14/ 10/14/	2019 Still 2019 Still 2019 Still 2019 Still 2019 Still 2019 Still 2019 Still	posted posted posted posted posted posted	\$ 75 \$ 75 \$ 80 \$ 80 \$ 80 \$ 80 \$ 80	50.00 13,801 50.00 44,036 00.00 19,522 10.00 16,932 10.00 55,916 10.00 54,143	1.00 1.00 1.00 1.00 1.00 1.00 1.00) \$) \$) \$) \$) \$) \$	750.00 55,204 750.00 176,144 800.00 78,088 800.00 67,728 800.00 223,664 800.00 216,572
Lamar Advertising	174251 4915 30901 31752 32033 32952 34981 35001	South Lumpkin road south of Walker Street North X-Way south of Armour Road Broadway @ Thomas Street Log Cabin Drive north of Chambers Road Vineville Avenue @ Brookdale Avenue Shurling Drive east of Knightsbridge Drive Highway 129.4 miles north of Rock Creek Highway 129.3 miles north of Rock Creek	Colum Colum Macor Macor Macor Macor Macor Macor	bus 10/15/ bus 10/15/ 10/14/ 10/14/ 10/14/ 10/14/ 10/14/ 10/14/ 10/14/	2019 Still 2019 Still 2019 Still 2019 Still 2019 Still 2019 Still 2019 Still 2019 Still 2019 Still	posted posted posted posted posted posted posted posted	\$ 75 \$ 75 \$ 80 \$ 80 \$ 80 \$ 80 \$ 80 \$ 80 \$ 80	i0.00 13,801 i0.00 44,036 00.00 19,522 00.00 16,932 00.00 55,916 00.00 54,143 00.00 54,143 00.00 48,423 00.00 36,139	1.00 1.00 1.00 1.00 1.00 1.00 1.00 1.00) \$) \$) \$) \$) \$) \$] \$] \$	750.00 55.204 750.00 176.144 800.00 78.088 800.00 67.728 800.00 223.664 800.00 216.572 800.00 133.692 800.00 144.556
Lamar Advertising	174251 4915 30901 31752 32033 32952 34981 35001 36711 37902	South Lumpkin road south of Walker Street North X-Way south of Armour Road Broadway @ Thomas Street Log Cabin Drive north of Chambers Road Vineville Avenue @ Brookdale Avenue Shurling Drive east of Knightsbridge Drive Highway 129.4 miles north of Rock Creek Highway 129.3 miles north of Rock Creek Riverside Drive. Zmiles north of Ingleside Drive Corder Road north of Russell Parkway	Colum Colum Macor Macor Macor Macor Macor Macor Macor Warne	bus 10/15/ bus 10/15/ 10/14/ 10/14/ 10/14/ 10/14/ 10/14/ 10/14/ 10/14/ 10/14/ r 10/14/	2019 Still 2019 Still	posted posted posted posted posted posted posted posted posted posted	\$ 75 \$ 75 \$ 80 \$ 80 \$ 80 \$ 80 \$ 80 \$ 80 \$ 80 \$ 80	0.00 13.801 0.00 44.036 0.00 44.036 0.00 19.522 0.00 16.932 0.00 55.916 0.00 54.143 00.00 48.423 00.00 36.139 00.00 36.139 00.00 36.139 00.00 36.139	1.00 1.00	\$ \$	750.00 55.204 750.00 176.144 800.00 78.088 800.00 67.728 800.00 223.664 800.00 215.572 800.00 136.332 800.00 133.483
Lamar Advertising Macon	174251 4915 30901 31752 32033 32952 33952 335001 35001 36711 37902 40151 82134	South Lumpkin road south of Walker Street North X-Way south of Armour Road Broadway @ Thomas Street Log Cabin Drive north of Chambers Road Vineville Avenue @ Brookdale Avenue Shurling Drive east of Knightsbridge Drive Highway 129.4 miles north of Rock Creek Highway 129.3 miles north of Rock Creek Riverside Drive 2 miles north of Rock Creek GA 49 @ Keys Realty GA 49 @ Keys Realty	Colum Colum Macor Macor Macor Macor Macor Macor Warne Byron Warne	bus 10/15/ bus 10/15/ 10/14/ 10/14/ 10/14/ 10/14/ 10/14/ r 10/14/ r 10/14/ r 10/14/ r 10/14/	2019 Still 2019 Still	posted posted posted posted posted posted posted posted posted posted posted posted posted	\$ 75 \$ 75 \$ 80 \$ 80	0.00 13,801 0.00 44,036 0.00 19,522 0.00 16,332 0.00 55,916 0.00 54,143 00.00 34,583 00.00 25,876 00.00 34,583 00.00 25,877 00.00 32,313 00.00 30,027	1.00 1.00) \$) \$) \$) \$) \$) \$) \$) \$) \$) \$) \$) \$) \$) \$) \$) \$) \$) \$) \$	750.00 55.204 750.00 176.144 800.00 78.098 800.00 67.728 800.00 216.572 800.00 136.552 800.00 145.556 800.00 103.480 800.00 134.256 800.00 136.322 800.00 136.322 800.00 136.322 800.00 123.525 800.00 125.252 800.00 129.252
Lamar Advertising Macon 	174251 4915 30901 31752 32033 32952 34981 35001 36711 36711 37902 40151 82134 40151	South Lumpkin road south of Walker Street North X-Way south of Armour Road Broadway @ Thomas Street Log Cabin Drive north of Chambers Road Vineville Avenue @ Brookdale Avenue Shurling Drive east of Knightsbridge Drive Highway 129. 4 miles north of Rock Creek Highway 129. 3 miles north of Rock Creek Riverside Drive. 2 miles north of Rock Creek Riverside Drive. 2 miles north of Ingleside Drive Corder Road north of Russell Parkway GA 49 @ Keys Realty Russel Parkway east of I-75 Mercer University Drive @ Bloomfield Road	Colum Colum Macor Macor Macor Macor Macor Warne Byron Warne Warne Macor	bus 10/15/ bus 10/15/ 10/14/ 10/14/ 10/14/ 10/14/ 10/14/ 10/14/ r 10/14/ r 10/14/ r 10/14/ r 10/14/ r 10/14/ r 10/14/ r 10/14/ r	2019 Still 2019 Still	posted posted posted posted posted posted posted posted posted posted posted posted posted posted	\$ 75 \$ 75 \$ 80 \$ 80	0.00 13.801 0.00 44.032 0.00 19.522 0.00 15.916 0.00 55.916 0.00 55.916 0.00 55.916 0.00 54.143 0.00 54.143 0.00 34.533 0.00 34.533 0.00 32.313 0.00 50.277 0.00 104.175	100 100 100 100 100 100 100 100 100 100) \$ () \$ (750.00 55.204 750.00 176.144 800.00 78.088 800.00 67.728 800.00 223.664 800.00 215.572 800.00 136.92 800.00 136.92 800.00 138.332 800.00 13.480 800.00 123.420 800.00 201.03 800.00 3.333.728
Lamar Advertising Macon	174251 4915 30901 31752 32033 32952 34981 35001 35001 35071 35071 35071 35071 35071 36711 37902 40151 82134 36041 30147	South Lumpkin road south of Walker Street North X-Way south of Armour Road Broadway @ Thomas Street Log Cabin Drive north of Chambers Road Vineville Avenue @ Brookdale Avenue Shurling Drive east of Knightsbridge Drive Highway 129.4 miles north of Rock Creek Highway 129.3 miles north of Rock Creek Riverside Drive 2 miles north of Rock Creek GA 49 @ Keys Realty GA 49 @ Keys Realty	Colum Colum Macor Macor Macor Macor Macor Macor Warne Byron Warne	bus 10/15/ bus 10/15/ 10/14/ 10/14/ 10/14/ 10/14/ 10/14/ r 10/14/ r 10/14/ r 10/14/ r 10/14/	2019 Still 2019 Still	posted posted posted posted posted posted posted posted posted posted posted posted posted	\$ 75 \$ 75 \$ 80 \$ 75 \$ 75	0.00 13,801 0.00 44,036 0.00 19,522 0.00 16,332 0.00 55,916 0.00 54,143 00.00 34,583 00.00 25,876 00.00 34,583 00.00 25,877 00.00 32,313 00.00 30,027	100 100 100 100 100 100 100 100 100 100) \$) \$	750.00 55.204 750.00 176.144 800.00 78.098 800.00 67.728 800.00 216.572 800.00 136.552 800.00 145.556 800.00 103.480 800.00 134.256 800.00 136.322 800.00 136.322 800.00 136.322 800.00 123.525 800.00 125.252 800.00 129.252
Lamar Advertising Macon BULLETIN Lamar Advertising Rome Dutfront Media	174251 4915 30901 31752 32033 32952 34981 35001 36711 36701 36701 36701 36701 36702 40151 82134 36041 90151 82134 30147 55212 90711	South Lumpkin road south of Walker Street North X-Way south of Armour Road Broadway @ Thomas Street Log Cabin Drive north of Chambers Road Vineville Avenue @ Brookdale Avenue Shurling Drive east of Knightsbridge Drive Highway 129.4 miles north of Rock Creek Highway 129.4 miles north of Rock Creek Riverside Drive. 2 miles north of Rock Creek Highway 53 ft Mile west of 175 Mercer University Drive @ Bloomfield Road Highway 53 ft mile west of 53 Spur US 411 West @ Hamilton Crossing Piedmont Road & Dan Lane	Colum Colum Macor Macor Macor Macor Macor Warn Byron Warn Byron Warn Byron Rome Futor	bus 1015 bus 1016 10144 10144 10144 10144 10144 10144 10144 r 10144 r 101447 r 101447 r 101447 r 101447 r 101447 r 101	2019 Suil 2019 Suil	posted posted posted posted posted posted posted posted posted posted posted posted posted posted posted posted posted	\$ 75 \$ 75 \$ 80 \$ 75 \$ 75 \$ 75 \$ 75 \$ 75 \$ 75 \$ 75	0.00 13.801 0.00 13.801 0.00 44.032 0.00 19.522 0.00 19.522 0.00 15.936 0.00 55.916 0.00 54.143 0.00 36.133 0.00 36.133 0.00 32.313 0.00 32.313 0.00 104.175 0.00 104.175 0.00 57.331 0.00 57.331	100 100 100 100 100 100 100 100) \$) \$	750.00 55.204 750.00 176.144 800.00 78.988 800.00 223.664 800.00 215.572 800.00 136.582 800.00 135.592 800.00 136.332 800.00 133.480 800.00 13.480 800.00 13.342 800.00 13.332 800.00 13.342 800.00 23.952 800.00 3.333,728 750.00 91.980 750.00 223.324 950.00 3.949.116
Lamar Advertising Macon BULLETIN Lamar Advertising Rome	174251 4915 30901 31752 32033 32952 34981 35001 36711 37902 40151 82134 36711 30147 55212 20711 20711 20672 24672 24672 24672 24633	South Lumpkin road south of Walker Street North X-Way south of Armour Road Broadway @ Thomas Street Log Cabin Drive north of Chambers Road Vineville Avenue @ Brookdale Avenue Shurling Drive east of Knightsbridge Drive Highway 129.4 miles north of Rock Creek Highway 129.3 miles north of Rock Creek Riverside Drive 2 miles north of Rock Creek Riverside Drive 2 miles north of Ingleside Drive Corder Road north of Russell Parkway GA 49 @ Keys Realty Russel Parkway east of 1-75 Mercer University Drive @ Bloomfield Road Highway 53 14 mile west of 53 Spur US 411 West @ Hamilton Crossing Piedmont Road & Dan Lane New Reatmes Road cort of Insgine Vay Avendak Read ext of Pins Yeret	Colum Colum Macor Macor Macor Macor Macor Warne Byron Warne Byron Warne Byron Warne Byron Warne Byron Warne Dekalt Dekalt	bus 1015 bus 1016 1014 1014 1014 1014 1014 1014 1014	2019 Suill	posted posted posted posted posted posted posted posted posted posted posted posted posted posted posted posted posted	\$ 75 \$ 75 \$ 80 \$ 90 \$ 90	0.00 13.801 0.00 44.032 0.00 19.522 0.00 19.522 0.00 15.932 0.00 55.916 0.00 55.916 0.00 55.916 0.00 55.916 0.00 36.133 0.00 34.583 0.00 23.313 0.00 52.870 0.00 22.395 0.00 57.333 50.00 29.725 0.00 36.725 0.00 23.000	100 100 100 100 100 100 100 100) \$) \$	750.00 55.204 750.00 176.144 800.00 78.098 800.00 278.572 800.00 216.572 800.00 145.556 800.00 136.332 800.00 136.332 800.00 136.332 800.00 136.332 800.00 136.332 800.00 136.332 800.00 133.480 800.00 225.252 800.00 3.333.728 750.00 91.980 750.00 3.949.116 950.00 3.949.116 950.00 752.040
Lamar Advertising Macon BULLETIN Lamar Advertising Rome Dutfront Media	174251 4915 30901 31752 32033 32952 34981 35001 40151 82134 36041 9 0147 55212 20147 20147 20147 20147 20147 20147 20147 20147 20147 2015 20147 2015 2014 2015 2015 2015 2015 2015 2015 2015 2015	South Lumpkin road south of Walker Street North X-Way south of Armour Road Broadway @ Thomas Street Log Cabin Drive north of Chambers Road Vineville Avenue @ Brookdale Avenue Shufling Drive east of Knightsbridge Drive Highway 129.3 miles north of Rock Creek Highway 129.3 miles north of Rock Creek Riverside Drive. Zmiles north of Rock Creek Riverside Drive. Zmiles north of Ingleside Drive Corder Road north of Russell Parkway GA 43 @ Keys Realty Russel Parkway east of I-75 Mercer University Drive @ Bloomfield Road Highway 53 14 mile west of 53 Spur US 41 West @ Hamilton Crossing Piedmont Road & Dan Lane New Peaktres Road ontot of Grugnic Vay Aroadak Road ext of Pins Street Metrical Road ext of Pins Street Metrical Road ext of Pins Street	Colum Colum Macor Macor Macor Macor Macor Warne Byron Warne Rome Rome Futton Dekalt Dekalt Dekalt	bus 1015 bus 1016 1014/	2019 Suill 2019 Suill	posted posted posted posted posted posted posted posted posted posted posted posted posted posted posted posted posted posted posted posted	\$ 75 \$ 75 \$ 75 \$ 80 \$ 90 \$ 90 \$ 90 \$ 95 \$ 95	0.00 13.801 0.00 44.036 0.00 19.522 0.00 16.932 0.00 55.916 0.00 54.133 0.00 54.133 0.00 54.133 0.00 34.583 0.00 52.313 0.00 52.313 0.00 52.333 0.00 57.333 0.00 57.333 0.00 53.010 0.00 53.010 0.00 53.010 0.00 53.010 0.00 53.010 0.00 53.010 0.00 53.010 0.00 53.010 0.00 53.010 0.00 53.010 0.00 25.914	100 100 100 100 100 100 100 100) \$) \$	750.00 55.204 750.00 176.144 800.00 78.088 800.00 67.728 800.00 223.664 800.00 215.572 800.00 133.632 800.00 133.332 800.00 123.252 800.00 123.480 800.00 123.482 800.00 123.482 800.00 123.480 800.00 123.480 800.00 123.480 800.00 123.481 900.00 123.481 900.00 123.481 950.00 3.333.728 950.00 3.949.116 950.00 152.040 950.00 152.040 950.00 156.96 950.00 136.86
Lamar Advertising Macon BULLETIN Lamar Advertising Rome Dutfront Media	174251 4915 30901 31752 32033 32952 34981 35001 36711 36711 82134 36041 55212 20711 24672 30381 33901 34403 34440	South Lumpkin road south of Walker Street North X-Way south of Armour Road Broadway @ Thomas Street Log Cabin Drive north of Chambers Road Vineville Avenue @ Brookdale Avenue Shurling Drive est of Knightsbridge Drive Highway 129.4 miles north of Rock Creek Highway 129.3 miles north of Rock Creek Riverside Drive.2 miles north of Rock Creek Riverside Drive.2 miles north of Rock Creek Riverside Drive.2 miles north of Rock Creek Highway 139.4 miles north of Rock Creek Riverside Drive.2 miles north of Rock Creek Highway 53 T4 mile west of 53 Spur US 411 West @ Hamilton Crossing Piedmont Road & Dan Lane New Reattres Road north of Indgeside Vay Avendak Road north of Indgeside Vay Avendak Road north of Indgeside Vay Newed Road north of Longmic Vay Newed Road north of Indgeside Vay Newed Road north of Newed Circle Covington Highway & Lake Capri Drive	Colum Colum Macor Macor Macor Macor Macor Warm Byron Warm Byron Warm Byron Warm Byron Warm Byron Warm Byron	bus 10/15/ bus 10/15/ 10/14/10	2019 Suill 2019 Suill </td <td>posted posted</td> <td>\$ 75 \$ 75 \$ 80 \$ 90 \$ 90</td> <td>0.00 13.801 0.00 13.801 0.00 44.032 0.00 19.522 0.00 19.522 0.00 15.916 0.00 5.916 0.00 54.143 0.00 34.583 0.00 34.583 0.00 32.313 0.00 22.895 0.00 22.995 0.00 22.995 0.00 22.995 0.00 23.033 0.00 23.033 0.00 23.933 0.00 23.933 0.00 23.933 0.00 23.933 0.00 23.933 0.00 23.933 0.00 23.933 0.00 23.933 0.00 23.933 0.00 23.933 0.00 23.933 0.00 23.933 0.00 23.933 0.00 23.933 0.00</td> <td>100 100</td> <td>) \$) \$</td> <td>750.00 55.204 750.00 176.144 800.00 78.988 800.00 223.664 800.00 215.572 800.00 136.582 800.00 136.552 800.00 136.552 800.00 133.632 800.00 133.480 800.00 133.432 800.00 23.343 800.00 23.33.728 750.00 91.980 750.00 3.949.116 950.00 152.2040 950.00 125.2040 950.00 152.896 950.00 103.696 950.00 193.482 950.00 116.128 950.00 113.696 950.00 119.442</td>	posted posted	\$ 75 \$ 75 \$ 80 \$ 90 \$ 90	0.00 13.801 0.00 13.801 0.00 44.032 0.00 19.522 0.00 19.522 0.00 15.916 0.00 5.916 0.00 54.143 0.00 34.583 0.00 34.583 0.00 32.313 0.00 22.895 0.00 22.995 0.00 22.995 0.00 22.995 0.00 23.033 0.00 23.033 0.00 23.933 0.00 23.933 0.00 23.933 0.00 23.933 0.00 23.933 0.00 23.933 0.00 23.933 0.00 23.933 0.00 23.933 0.00 23.933 0.00 23.933 0.00 23.933 0.00 23.933 0.00 23.933 0.00	100 100) \$) \$	750.00 55.204 750.00 176.144 800.00 78.988 800.00 223.664 800.00 215.572 800.00 136.582 800.00 136.552 800.00 136.552 800.00 133.632 800.00 133.480 800.00 133.432 800.00 23.343 800.00 23.33.728 750.00 91.980 750.00 3.949.116 950.00 152.2040 950.00 125.2040 950.00 152.896 950.00 103.696 950.00 193.482 950.00 116.128 950.00 113.696 950.00 119.442
Lamar Advertising Macon BULLETIN BULLETIN Lamar Advertising Rome Dutfront Media	174251 4915 30901 31752 32033 32952 34381 35001 35701 36711 37902 40151 82134 40151 82134 36711 36701 30147 55212 20711 24672 30381 33901 33901 33901 33403 34403 34460 34460 34460 34460	South Lumpkin road south of Walker Street North X-Way south of Armour Road Broadway @ Thomas Street Log Cabin Drive north of Chambers Road Vineville Avenue @ Brookdale Avenue Shurling Drive east of Knightsbridge Drive Highway 129.4 miles north of Rock Creek Highway 129.3 miles north of Rock Creek Riverside Drive. 2 miles north of Rock Treek Roters Road north of Matters Crede Covington Highway. 8 Lake Capri Drive Flat Shoals Avenue & Glenwood Avenue	Colum Colum Macor Macor Macor Macor Macor Warne Byron Byron Warne Byron	bus 1015/5 bus 1016/ 1014/ 1014/ 1014/ 1014/ 1014/ 1014/ 1014/ 1014/ 1014/ 1014/ 1014/ r 1014/ r 1000/ r 1000/ r 1000/ r 1000/ r 1000/ r 10000	2019 Suill 2019 Suill </td <td>posted po</td> <td>\$ 77 \$ 77 \$ 77 \$ 80 \$ 90 \$ 90 \$ 90 \$ 77 \$ 77 \$ 95 \$ 95</td> <td>30.00 13.801 30.00 14.032 30.00 19.522 30.00 15.512 30.00 15.932 30.00 55.916 30.00 55.916 30.00 55.916 30.00 55.916 30.00 55.916 30.00 25.917 30.00 25.9870 30.00 25.9870 30.00 52.277 30.00 52.278 30.00 52.937 50.00 22.985 30.00 25.921 30.00 25.921 30.00 25.921 30.00 25.921 30.00 25.921 30.00 25.921 30.00 29.862 30.00 29.862 30.00 7.924 30.00 16.887</td> <td>100 100</td> <td>) \$) \$</td> <td>750.00 55.204 750.00 176.144 800.00 78.088 800.00 278.572 800.00 216.572 800.00 145.556 800.00 136.332 800.00 136.332 800.00 133.632 800.00 133.480 800.00 133.480 800.00 123.252 800.00 223.324 750.00 91.980 750.00 223.324 950.00 3.949.116 950.00 3.68.420 950.00 368.420 950.00 19.448 950.00 68.969 950.00 68.096 950.00 68.096 950.00 67.588</td>	posted po	\$ 77 \$ 77 \$ 77 \$ 80 \$ 90 \$ 90 \$ 90 \$ 77 \$ 77 \$ 95 \$ 95	30.00 13.801 30.00 14.032 30.00 19.522 30.00 15.512 30.00 15.932 30.00 55.916 30.00 55.916 30.00 55.916 30.00 55.916 30.00 55.916 30.00 25.917 30.00 25.9870 30.00 25.9870 30.00 52.277 30.00 52.278 30.00 52.937 50.00 22.985 30.00 25.921 30.00 25.921 30.00 25.921 30.00 25.921 30.00 25.921 30.00 25.921 30.00 29.862 30.00 29.862 30.00 7.924 30.00 16.887	100 100) \$) \$	750.00 55.204 750.00 176.144 800.00 78.088 800.00 278.572 800.00 216.572 800.00 145.556 800.00 136.332 800.00 136.332 800.00 133.632 800.00 133.480 800.00 133.480 800.00 123.252 800.00 223.324 750.00 91.980 750.00 223.324 950.00 3.949.116 950.00 3.68.420 950.00 368.420 950.00 19.448 950.00 68.969 950.00 68.096 950.00 68.096 950.00 67.588
Lamar Advertising Macon BULLETIN Lamar Advertising Rome Dutfront Media	174251 4915 30301 30501 30752 32033 32252 32033 32252 32033 32252 40151 82134 36041 82134 36041 935041 20711 24672 30381 30407 24672 30381 34403 34403 34403 34403 34405 50882 50812	South Lumpkin road south of Walker Street North X-Way south of Armour Road Broadway @ Thomas Street Log Cabin Drive north of Chambers Road Vineville Avenue @ Brookdale Avenue Shurling Drive east of Knightsbridge Drive Highway 129.4 miles north of Rock Creek Highway 129.4 miles north of Rock Creek Riverside Drive. Zmiles north of Rock Creek Riverside Drive. Zmiles north of Rock Creek Riverside Drive. Zmiles north of Ingleside Drive Corder Road north of Russell Parkway GA 49 @ Keys Realty Russel Parkway east of I-75 Mercer University Drive @ Bloomfield Road Highway 53 14 mile west of 53 Spur US 411 West @ Hamilton Crossing Piedmont Road & Dan Lane New Reatmer Road orth of Longain: Vay Avoidale Road ext of Pins Street Covington Highway east of Redan Road Did Covington Highway & Lake Capri Drive Thurman Drive 500 feet south of Did Conley Road Ted Turner Drive South of Dakleigh Drive	Colum Colum Macor Macor Macor Macor Macor Warne Byron Warne Byron Warne Rome Rome Fultor Dekalt Dekalt Dekalt Dekalt Dekalt Dekalt Dekalt	bus 1015 bus 1016 10144 10144 10144 10144 10144 10144 10144 10144 10144 10144 10144 10144 10144 10144 10144 10144 10144 10144 10146 10140 1010 10100 1000000	2019 Suill 2019 Suill </td <td>posted posted</td> <td>\$ 75 \$ 77 \$ 77 \$ 80 \$ 90 \$ 90</td> <td>30.00 13.801 30.00 14.032 30.00 19.522 30.00 19.522 30.00 15.916 30.00 55.916 30.00 55.916 30.00 55.916 30.00 54.133 30.00 34.583 30.00 22.313 30.00 50.277.33 50.00 22.395 30.00 52.333 50.00 22.932 30.00 52.932 50.00 22.935 30.00 25.924 50.00 22.935 30.00 25.924 50.00 22.935 30.00 25.924 30.00 25.924 30.00 25.924 30.00 25.924 30.00 7.024 30.00 17.024 30.00 17.024 30.00 17.927 30.00 17.917 </td> <td>100 100</td> <td>) \$) \$</td> <td>750.00 55.204 750.00 176.144 800.00 78.088 800.00 67.728 800.00 223.664 800.00 215.572 800.00 133.692 800.00 133.632 800.00 133.32 800.00 133.480 800.00 133.482 800.00 133.482 800.00 133.482 800.00 229.324 750.00 3.949.116 950.00 136.820 950.00 136.8420 950.00 136.8420 950.00 136.8420 950.00 68.096 950.00 75.88 950.00 67.588 950.00 74.68</td>	posted posted	\$ 75 \$ 77 \$ 77 \$ 80 \$ 90 \$ 90	30.00 13.801 30.00 14.032 30.00 19.522 30.00 19.522 30.00 15.916 30.00 55.916 30.00 55.916 30.00 55.916 30.00 54.133 30.00 34.583 30.00 22.313 30.00 50.277.33 50.00 22.395 30.00 52.333 50.00 22.932 30.00 52.932 50.00 22.935 30.00 25.924 50.00 22.935 30.00 25.924 50.00 22.935 30.00 25.924 30.00 25.924 30.00 25.924 30.00 25.924 30.00 7.024 30.00 17.024 30.00 17.024 30.00 17.927 30.00 17.917	100 100) \$) \$	750.00 55.204 750.00 176.144 800.00 78.088 800.00 67.728 800.00 223.664 800.00 215.572 800.00 133.692 800.00 133.632 800.00 133.32 800.00 133.480 800.00 133.482 800.00 133.482 800.00 133.482 800.00 229.324 750.00 3.949.116 950.00 136.820 950.00 136.8420 950.00 136.8420 950.00 136.8420 950.00 68.096 950.00 75.88 950.00 67.588 950.00 74.68
Lamar Advertising Macon BULLETIN Lamar Advertising Rome Dutfront Media	174251 4915 30901 31752 32033 32952 34981 35001 36701 379010	South Lumpkin road south of Walker Street North X-Way south of Armour Road Broadway @ Thomas Street Log Cabin Drive north of Chambers Road Vineville Avenue @ Brookdale Avenue Shurling Drive east of Knightsbridge Drive Highway 129.3 miles north of Rock Creek Highway 129.3 miles north of Rock Creek Riverside Drive.2 miles north of Rock Creek Riverside Drive.2 miles north of Ingleside Drive Corder Road north of Russell Parkway GA 49 @ Keys Realty Russel Parkway east of 1-75 Mercer University Drive @ Bloomfield Road Highway 53 14 mile west of 53 Spur US 411 West @ Hamilton Crossing Piedmont Road & Dan Lane Nev Peatres Road sorth of Longmic Vay Avenduls Road cast of Ine Street Did Covington Highway & Lake Captor Drive Flat Shoals Avenue & Glenwood Avenue Thurman Drive S00 feet south of Clad Corley Road Ted Turne Drive South of Bokterto Street Sylvan Road south of Dakleigh Drive Tara Boulevard & Huff Road	Colum Colum Macor Macor Macor Macor Macor Warne Byron Warne Byron Warne Byron Warne Byron Warne Byron Warne Byron Warne Caluto Dekall Dekal Dek	bus 1015 bus 1016 10144 10144 10144 10144 10144 10144 10144 10144 10144 10144 10144 r 10144 r 101447 r 101447 r 101447 r 101447 r 101447 r 101	2019 Suill 2019 Suill </td <td>posted po</td> <td>\$ 75 \$ 75 \$ 80 \$ 90 \$ 90 \$ 90 \$ 90 \$ 95 \$ 95</td> <td>0.00 13.801 0.00 13.801 0.00 44.032 0.00 19.522 0.00 15.916 0.00 5.916 0.00 5.916 0.00 5.413 0.00 34.583 0.00 34.583 0.00 32.313 0.00 22.959 0.00 23.933 0.00 23.933 0.00 29.932 0.00 29.932 0.00 29.932 0.00 29.932 0.00 29.932 0.00 29.932 0.00 29.932 0.00 29.932 0.00 29.932 0.00 29.932 0.00 29.932 0.00 29.932 0.00 29.932 0.00 29.932 0.00 29.932 0.00 7.947 0.00 17.947 0.00</td> <td>100 100</td> <td>) \$) \$</td> <td>750.00 55.204 750.00 176.144 800.00 78.088 800.00 223.664 800.00 215.572 800.00 136.532 800.00 135.632 800.00 133.632 800.00 133.332 800.00 123.252 800.00 3.333.728 750.00 91.980 750.00 229.324 950.00 13.636 950.00 13.636 950.00 13.636 950.00 13.636 950.00 13.636 950.00 13.636 950.00 13.636 950.00 13.636 950.00 13.636 950.00 13.636 950.00 13.636 950.00 13.636 950.00 71.688 950.00 71.688 950.00 74.688 950.00 74.688 950.00 74.688 9</td>	posted po	\$ 75 \$ 75 \$ 80 \$ 90 \$ 90 \$ 90 \$ 90 \$ 95 \$ 95	0.00 13.801 0.00 13.801 0.00 44.032 0.00 19.522 0.00 15.916 0.00 5.916 0.00 5.916 0.00 5.413 0.00 34.583 0.00 34.583 0.00 32.313 0.00 22.959 0.00 23.933 0.00 23.933 0.00 29.932 0.00 29.932 0.00 29.932 0.00 29.932 0.00 29.932 0.00 29.932 0.00 29.932 0.00 29.932 0.00 29.932 0.00 29.932 0.00 29.932 0.00 29.932 0.00 29.932 0.00 29.932 0.00 29.932 0.00 7.947 0.00 17.947 0.00	100 100) \$) \$	750.00 55.204 750.00 176.144 800.00 78.088 800.00 223.664 800.00 215.572 800.00 136.532 800.00 135.632 800.00 133.632 800.00 133.332 800.00 123.252 800.00 3.333.728 750.00 91.980 750.00 229.324 950.00 13.636 950.00 13.636 950.00 13.636 950.00 13.636 950.00 13.636 950.00 13.636 950.00 13.636 950.00 13.636 950.00 13.636 950.00 13.636 950.00 13.636 950.00 13.636 950.00 71.688 950.00 71.688 950.00 74.688 950.00 74.688 950.00 74.688 9
Lamar Advertising Macon BULLETIN Lamar Advertising Rome Dutfront Media	174251 4915 30901 31752 32033 32952 34981 35001 35701 37902 40151 37902 40151 37902 40151 37902 40151 37902 40151 32033 34460 30147 55212 20711 24672 30381 33001 330147 55212 20711 24672 30381 33001 555212 553902 61781 553902 61781 55392 55395 55392 55392 55392 55395 55392 55392 55392 55392 55395	South Lumpkin road south of Walker Street North X-Way south of Armour Road Broadway @ Thomas Street Log Cabin Drive north of Chambers Road Vineville Avenue @ Brookdale Avenue Shurling Drive east of Knightsbridge Drive Highway 129.4 miles north of Rock Creek Highway 129.3 miles north of Rock Creek Riverside Drive. 2 miles north of Rock Creek Riverside Drive. 2 miles north of Rock Creek Riverside Drive. 2 miles north of Rock Creek Highway 129.3 miles north of Rock Creek Highway 159.3 miles north of Rock Creek Highway 53 14 mile west of 53 Spur US 411 West @ Hamilton Crossing Piedmont Road & Dan Lane New Reature Read sorth of Longine Vay Avendak Read sort of Instreet Matrix Read sorth of Indexist Matrix Read sorth of Longine Vay Thurman Drive 500 feet south of Old Conley Road Ted Tumer Drive South of Conley Road Ted South of Old Rongel Drive Tara Boulevard & Huff Road Joseph E Boone Boulevard west of Chappel Road Highway 50 consector north of Southway Drive	Colum Colum Macor Macor Macor Macor Macor Warm Byron Warm Byron Warm Byron Warm Byron Warm Byron Warm Byron Warm Cayto Clayto Clayto Fultor Fultor Clayto Fultor Clayto	bus 1015 bus 10167 1014/1 10000000000	2019 Suill 2019 Suill </td <td>posted po</td> <td>\$ 775 \$ 775 \$ 775 \$ 800 \$ 900 \$ 900 \$</td> <td>$\begin{array}{c} 30.00 & 13.801\\ 50.00 & 44.036\\ 50.00 & 44.036\\ 50.00 & 19.522\\ 50.00 & 19.522\\ 50.00 & 55.916\\ 50.00 & 25.977\\ 50.00 & 23.313\\ 50.00 & 22.995\\ 50.00 & 57.331\\ 50.00 & 55.924\\ 50.00 & 57.53\\ 50.00 & 5$</td> <td>100 100</td> <td>) \$) \$</td> <td>750.00 55.204 750.00 176.144 800.00 78.988 800.00 223.664 800.00 215.572 800.00 135.592 800.00 135.592 800.00 135.592 800.00 133.632 800.00 133.632 800.00 133.480 800.00 13.348 800.00 13.348 800.00 229.324 750.00 91.980 750.00 15.28 950.00 152.240 950.00 156.420 950.00 13.696 950.00 13.696 950.00 13.696 950.00 13.696 950.00 13.696 950.00 13.696 950.00 68.096 950.00 7.588 950.00 7.588 950.00 7.588 950.00 164.564 950.00 164.564 950</td>	posted po	\$ 775 \$ 775 \$ 775 \$ 800 \$ 900 \$	$\begin{array}{c} 30.00 & 13.801\\ 50.00 & 44.036\\ 50.00 & 44.036\\ 50.00 & 19.522\\ 50.00 & 19.522\\ 50.00 & 55.916\\ 50.00 & 55.916\\ 50.00 & 55.916\\ 50.00 & 55.916\\ 50.00 & 55.916\\ 50.00 & 55.916\\ 50.00 & 55.916\\ 50.00 & 55.916\\ 50.00 & 55.916\\ 50.00 & 25.977\\ 50.00 & 23.313\\ 50.00 & 22.995\\ 50.00 & 57.331\\ 50.00 & 57.331\\ 50.00 & 57.331\\ 50.00 & 57.331\\ 50.00 & 57.331\\ 50.00 & 57.331\\ 50.00 & 57.331\\ 50.00 & 57.331\\ 50.00 & 57.331\\ 50.00 & 57.331\\ 50.00 & 57.331\\ 50.00 & 57.331\\ 50.00 & 57.331\\ 50.00 & 57.331\\ 50.00 & 57.331\\ 50.00 & 57.331\\ 50.00 & 57.331\\ 50.00 & 55.924\\ 50.00 & 57.53\\ 50.00 & 5$	100 100) \$) \$	750.00 55.204 750.00 176.144 800.00 78.988 800.00 223.664 800.00 215.572 800.00 135.592 800.00 135.592 800.00 135.592 800.00 133.632 800.00 133.632 800.00 133.480 800.00 13.348 800.00 13.348 800.00 229.324 750.00 91.980 750.00 15.28 950.00 152.240 950.00 156.420 950.00 13.696 950.00 13.696 950.00 13.696 950.00 13.696 950.00 13.696 950.00 13.696 950.00 68.096 950.00 7.588 950.00 7.588 950.00 7.588 950.00 164.564 950.00 164.564 950
Lamar Advertising Macon Macon BULLETIN BULLETIN Lamar Advertising Rome Dutfront Media Atlanta	174251 4915 30901 31752 32033 32952 34381 35001 35701 36701 36701 36701 36701 36701 37902 40151 82134 40151 82134 36701 36701 24672 30381 20711 24672 30381 33401 33401 33401 33401 33401 34450 3440 344	South Lumpkin road south of Walker Street North X-Way south of Armour Road Broadway @ Thomas Street Log Cabin Drive north of Chambers Road Vineville Avenue @ Brookdale Avenue Shurling Drive east of Knightsbridge Drive Highway 129.4 miles north of Rock Creek Highway 129.3 miles north of Rock Creek Righway 129.3 miles north of Rock Creek Righway 129.3 miles north of Rock Creek Riverside Drive 2 miles north of Rock Treek Riverside Market of 53 Spur US 411 West @ Hamilton Crossing Piedmont Road & Dan Lane New Reatmes Road north of Longnic Vay Avendale Road north of Market Cick Covington Highway 8 Lake Capri Drive Flat Shoals Avenue & Glenwood Avenue Thurman Drive South of Botherton Street Sylvan Road south of Rotherton Street Sylvan Road south of Southway Drive Tara Boulevard west of Chappel Road Highway 5 Connector north of Sandy Plains Road Bankhead Highway west of Conners Road	Colum Colum Macor Macor Macor Macor Macor Warne Byron Byron Warne Byron	bus 1015/5 bus 1015/ 1014/ 1016/ 1016/ 100/ 100/ 100/ 100/ 100/ 1	2019 Suill 2019 Suill </td <td>posted po</td> <td>\$ 77 \$ 77 \$ 77 \$ 80 \$ 90 \$ 90 \$ 90 \$ 95 \$ 95</td> <td>0.00 13,801 0.00 13,801 0.00 44,032 0.00 19,522 0.00 19,522 0.00 55,916 0.00 55,916 0.00 55,916 0.00 55,916 0.00 55,916 0.00 44,423 0.00 36,133 0.00 24,583 0.00 22,995 0.00 52,727 0.00 52,733 0.00 22,936 0.00 22,936 0.00 22,936 0.00 22,936 0.00 22,936 0.00 29,862 0.00 29,862 0.00 59,276 0.00 59,276 0.00 59,276 0.00 29,862 0.00 7,224 0.00 59,276 0.00 59,276 0.00 59,276 0.00</td> <td>100 100</td> <td>) \$)<td>750.00 55.204 750.00 176.144 800.00 78.088 800.00 223.664 800.00 216.572 800.00 145.556 800.00 136.332 800.00 133.632 800.00 133.632 800.00 133.632 800.00 133.480 800.00 133.432 800.00 123.252 800.00 223.324 750.00 91.980 750.00 223.324 950.00 3.949.116 950.00 252.040 950.00 13.648 950.00 263.112 950.00 13.448 950.00 68.096 950.00 7.588 950.00 7.588 950.00 144.564 950.00 145.564 950.00 145.564 950.00 145.564 950.00 144.564 950.00 144.564</td></td>	posted po	\$ 77 \$ 77 \$ 77 \$ 80 \$ 90 \$ 90 \$ 90 \$ 95 \$ 95	0.00 13,801 0.00 13,801 0.00 44,032 0.00 19,522 0.00 19,522 0.00 55,916 0.00 55,916 0.00 55,916 0.00 55,916 0.00 55,916 0.00 44,423 0.00 36,133 0.00 24,583 0.00 22,995 0.00 52,727 0.00 52,733 0.00 22,936 0.00 22,936 0.00 22,936 0.00 22,936 0.00 22,936 0.00 29,862 0.00 29,862 0.00 59,276 0.00 59,276 0.00 59,276 0.00 29,862 0.00 7,224 0.00 59,276 0.00 59,276 0.00 59,276 0.00	100 100) \$) <td>750.00 55.204 750.00 176.144 800.00 78.088 800.00 223.664 800.00 216.572 800.00 145.556 800.00 136.332 800.00 133.632 800.00 133.632 800.00 133.632 800.00 133.480 800.00 133.432 800.00 123.252 800.00 223.324 750.00 91.980 750.00 223.324 950.00 3.949.116 950.00 252.040 950.00 13.648 950.00 263.112 950.00 13.448 950.00 68.096 950.00 7.588 950.00 7.588 950.00 144.564 950.00 145.564 950.00 145.564 950.00 145.564 950.00 144.564 950.00 144.564</td>	750.00 55.204 750.00 176.144 800.00 78.088 800.00 223.664 800.00 216.572 800.00 145.556 800.00 136.332 800.00 133.632 800.00 133.632 800.00 133.632 800.00 133.480 800.00 133.432 800.00 123.252 800.00 223.324 750.00 91.980 750.00 223.324 950.00 3.949.116 950.00 252.040 950.00 13.648 950.00 263.112 950.00 13.448 950.00 68.096 950.00 7.588 950.00 7.588 950.00 144.564 950.00 145.564 950.00 145.564 950.00 145.564 950.00 144.564 950.00 144.564
Lamar Advertising Macon BULLETIN Lamar Advertising Rome Outfront Media Atlanta	174251 4915 30901 31752 32033 32952 34981 35001 36701 36701 36701 36701 36701 36701 36701 36701 37902 40151 36701 37902 40151 37902 40151 36701 34400 30381 30381 20711 24672 20711 24672 20711 24672 20711 24672 30381 30381 30381 30381 30381 30381 50501 40411 50502 503902 502952 503902 503902 503902 502952 5039555555 5039555555555555555555555555	South Lumpkin road south of Walker Street North X-Way south of Armour Road Broadway @ Thomas Street Log Cabin Drive north of Chambers Road Vineville Avenue @ Brookdale Avenue Shurling Drive east of Knightsbridge Drive Highway 129.4 miles north of Rock Creek Highway 129.3 miles north of Rock Creek Riverside Drive. 2 miles north of Rock Creek Riverside Drive. 2 miles north of Rock Creek Riverside Drive. 2 miles north of Rock Creek Highway 129.3 miles north of Rock Creek Highway 159.3 miles north of Rock Creek Highway 53 14 mile west of 53 Spur US 411 West @ Hamilton Crossing Piedmont Road & Dan Lane New Reature Read sorth of Longine Vay Avendak Read sort of Instreet Matrix Read sorth of Indexist Matrix Read sorth of Longine Vay Thurman Drive 500 feet south of Old Conley Road Ted Tumer Drive South of Conley Road Ted South of Old Rongel Drive Tara Boulevard & Huff Road Joseph E Boone Boulevard west of Chappel Road Highway 50 consector north of Southway Drive	Colum Colum Macor Macor Macor Macor Macor Warm Byron Warm Byron Warm Byron Warm Byron Warm Byron Warm Byron Warm Cayto Clayto Clayto Fultor Fultor Clayto Fultor Clayto	bus 1015 bus 1016 1014/1 1014/	2019 Suill 2019 Suill </td <td>posted po</td> <td>\$ 775 \$ 775 \$ 775 \$ 80 \$ 90 \$ 90 \$ 90 \$ 95 \$ 95</td> <td>$\begin{array}{c} 30.00 & 13.801\\ 50.00 & 44.036\\ 50.00 & 44.036\\ 50.00 & 19.522\\ 50.00 & 19.522\\ 50.00 & 55.916\\ 50.00 & 25.977\\ 50.00 & 23.313\\ 50.00 & 22.995\\ 50.00 & 57.331\\ 50.00 & 55.924\\ 50.00 & 57.53\\ 50.00 & 5$</td> <td>100 100</td> <td>) \$) \$</td> <td>750.00 55.204 750.00 176.144 800.00 78.988 800.00 223.664 800.00 215.572 800.00 135.592 800.00 135.592 800.00 135.592 800.00 133.632 800.00 133.632 800.00 133.480 800.00 13.348 800.00 13.348 800.00 229.324 750.00 91.980 750.00 15.28 950.00 152.240 950.00 156.420 950.00 13.696 950.00 13.696 950.00 13.696 950.00 13.696 950.00 13.696 950.00 13.696 950.00 68.096 950.00 7.588 950.00 7.588 950.00 7.588 950.00 164.564 950.00 164.564 950</td>	posted po	\$ 775 \$ 775 \$ 775 \$ 80 \$ 90 \$ 90 \$ 90 \$ 95 \$ 95	$\begin{array}{c} 30.00 & 13.801\\ 50.00 & 44.036\\ 50.00 & 44.036\\ 50.00 & 19.522\\ 50.00 & 19.522\\ 50.00 & 55.916\\ 50.00 & 55.916\\ 50.00 & 55.916\\ 50.00 & 55.916\\ 50.00 & 55.916\\ 50.00 & 55.916\\ 50.00 & 55.916\\ 50.00 & 55.916\\ 50.00 & 55.916\\ 50.00 & 25.977\\ 50.00 & 23.313\\ 50.00 & 22.995\\ 50.00 & 57.331\\ 50.00 & 57.331\\ 50.00 & 57.331\\ 50.00 & 57.331\\ 50.00 & 57.331\\ 50.00 & 57.331\\ 50.00 & 57.331\\ 50.00 & 57.331\\ 50.00 & 57.331\\ 50.00 & 57.331\\ 50.00 & 57.331\\ 50.00 & 57.331\\ 50.00 & 57.331\\ 50.00 & 57.331\\ 50.00 & 57.331\\ 50.00 & 57.331\\ 50.00 & 57.331\\ 50.00 & 55.924\\ 50.00 & 57.53\\ 50.00 & 5$	100 100) \$) \$	750.00 55.204 750.00 176.144 800.00 78.988 800.00 223.664 800.00 215.572 800.00 135.592 800.00 135.592 800.00 135.592 800.00 133.632 800.00 133.632 800.00 133.480 800.00 13.348 800.00 13.348 800.00 229.324 750.00 91.980 750.00 15.28 950.00 152.240 950.00 156.420 950.00 13.696 950.00 13.696 950.00 13.696 950.00 13.696 950.00 13.696 950.00 13.696 950.00 68.096 950.00 7.588 950.00 7.588 950.00 7.588 950.00 164.564 950.00 164.564 950
Lamar Advertising Macon BULLETIN Eamar Advertising Rome Dutfront Media Atlanta	174251 4915 30901 31752 32033 32952 34981 35701 36711 37902 40151 82134 36041 30147 55212 20711 24872 30381 33901 34403 34403 34404 40912 50101 50582 53902 61781 53952 76343 1016 4061	South Lumpkin road south of Walker Street North X-Way south of Armour Road Broadway @ Thomas Street Log Cabin Drive north of Chambers Road Vineville Avenue @ Brookdale Avenue Shurling Drive east of Knightsbridge Drive Highway 129.4 miles north of Rock Creek Highway 129.3 miles north of Rock Creek Riverside Drive.2 miles north of Symp GA 49 @ Keys Realty Russel Parkway east of 1-75 Mercer University Drive @ Bloomfield Road Highway 53 14 mile west of 53 Spur US 411 West @ Hamilton Crossing Piedmont Road & Dan Lane New Reatres Read sorth of Longnic Vay Avendek Read set of Pie Street Metreal Read set of Pie Street Metreal Read set of Pie Street Metreal Read set of Pie Street Thurman Drive 500 feet south of Did Conley Road Ted Turner Drive South of Brotherton Street Sylvan Road south of Dakleigh Drive Tara Boulevard Nett of Southway Drive Marietta Boulevard & Huff Road Joseph E Boone Boulevard west of Chappel Road Highway 5 Connector north of Sandy Plains Road Bankhead Highway west of Conners Road Wrightsboro Road west of Damascus Gordon Highway east of Barton Chappel Road	Colum Colum Macor Macor Macor Macor Macor Warm Byron Warm Byron Warm Byron Warm Macor Warm Byron Warm Macor Warm Macor Eguton Dekalt Dekalt Dekalt Dekalt Dekalt Dekalt Clayto Futtor Futtor Clayto Futtor Clayto Futtor Clayto Futtor Clayto	bus 1015 bus 1016 10144 10141 10144	2019 Suill 2019 Suill </td <td>posted po</td> <td>\$ 775 \$ 775 \$ 775 \$ 80 \$ 90 \$ 90</td> <td>30.00 13.801 30.00 14.032 30.00 19.522 30.00 19.522 30.00 15.936 30.00 55.916 30.00 55.916 30.00 55.916 30.00 55.916 30.00 54.143 30.00 36.133 30.00 25.870 30.00 22.872 30.00 22.995 30.00 22.995 30.00 22.935 30.00 22.935 30.00 22.935 30.00 25.924 30.00 25.924 30.00 25.924 30.00 25.924 30.00 16.8276 30.00 16.8275 30.00 26.025 30.00 17.924 30.00 13.772 30.00 13.772 30.00 66.431 30.00 52.124 </td> <td>100 100</td> <td>) \$)<td>750.00 55.204 750.00 176.144 800.00 78.988 800.00 223.664 800.00 215.572 800.00 135.532 800.00 135.552 800.00 133.632 800.00 133.632 800.00 133.632 800.00 133.332 800.00 133.332 800.00 123.252 800.00 23.333,728 750.00 91.980 750.00 223.324 950.00 13.696 950.00 152.040 950.00 13.696 950.00 13.696 950.00 13.696 950.00 13.696 950.00 13.696 950.00 7.588 950.00 7.588 950.00 164.564 950.00 164.564 950.00 155.988 800.00 265.964 800.00 265.964</td></td>	posted po	\$ 775 \$ 775 \$ 775 \$ 80 \$ 90 \$ 90	30.00 13.801 30.00 14.032 30.00 19.522 30.00 19.522 30.00 15.936 30.00 55.916 30.00 55.916 30.00 55.916 30.00 55.916 30.00 54.143 30.00 36.133 30.00 25.870 30.00 22.872 30.00 22.995 30.00 22.995 30.00 22.935 30.00 22.935 30.00 22.935 30.00 25.924 30.00 25.924 30.00 25.924 30.00 25.924 30.00 16.8276 30.00 16.8275 30.00 26.025 30.00 17.924 30.00 13.772 30.00 13.772 30.00 66.431 30.00 52.124	100 100) \$) <td>750.00 55.204 750.00 176.144 800.00 78.988 800.00 223.664 800.00 215.572 800.00 135.532 800.00 135.552 800.00 133.632 800.00 133.632 800.00 133.632 800.00 133.332 800.00 133.332 800.00 123.252 800.00 23.333,728 750.00 91.980 750.00 223.324 950.00 13.696 950.00 152.040 950.00 13.696 950.00 13.696 950.00 13.696 950.00 13.696 950.00 13.696 950.00 7.588 950.00 7.588 950.00 164.564 950.00 164.564 950.00 155.988 800.00 265.964 800.00 265.964</td>	750.00 55.204 750.00 176.144 800.00 78.988 800.00 223.664 800.00 215.572 800.00 135.532 800.00 135.552 800.00 133.632 800.00 133.632 800.00 133.632 800.00 133.332 800.00 133.332 800.00 123.252 800.00 23.333,728 750.00 91.980 750.00 223.324 950.00 13.696 950.00 152.040 950.00 13.696 950.00 13.696 950.00 13.696 950.00 13.696 950.00 13.696 950.00 7.588 950.00 7.588 950.00 164.564 950.00 164.564 950.00 155.988 800.00 265.964 800.00 265.964
Lamar Advertising Macon Macon BULLETIN Lamar Advertising Rome Dutfront Media Atlanta Cutfront Media Atlanta Lamar Advertising Augusta Clear Channel Dutdoor Atlanta BULLETIN	174251 4915 30901 31752 32033 32952 34981 35001 36701 36701 36701 36701 36701 36701 36701 36701 37902 40151 36701 37902 40151 37902 40151 36701 34400 30381 30381 20711 24672 20711 24672 20711 24672 20711 24672 30381 30381 30381 30381 30381 30381 50501 40411 50502 503902 502952 503902 503902 503902 502952 5039555555 5039555555555555555555555555	South Lumpkin road south of Walker Street North X-Way south of Armour Road Broadway @ Thomas Street Log Cabin Drive north of Chambers Road Vineville Avenue @ Brookdale Avenue Shurling Drive east of Knightsbridge Drive Highway 129.4 miles north of Rock Creek Highway 129.3 miles north of Rock Creek Riverside Drive. 2 miles north of Rock Creek Riverside Drive. 2 miles north of Rock Creek Riverside Drive. 2 miles north of Rock Creek Highway 129.3 miles north of Rock Creek Highway 159.4 miles north of Rock Creek Highway 53 14 mile west of 53 Spur US 411 West @ Hamilton Crossing Fiedmont Road & Dan Lane New Reathers Read north of Bustet Matroal Read north of Bustet Matroal Read north of Bustet Covington Highway & Lake Capri Drive Flat Shoals Avenue & Glenwood Avenue Thurman Drive 500 feet south of Old Conley Road Ted Turner Drive S00 feet south of Old Conley Road Ted Turner Drive S00 feet south of Old Conley Road Ted Turner Drive S00 feet south of Old Conley Road Highway Connector north of Southway Drive Marieta Boulevard & Huff Road Joseph E Boone Boulevard west of Chappel Road Highway Connector north of Southway Drive Marieta Boulevard & Huff Road Joseph E Boone Boulevard west of Chappel Road Highway west of Conners Road Bankhead Highway west of Conners Road	Colum Colum Macor Macor Macor Macor Macor Macor Warm Byron Warm Byron Warm Byron Warm Macor Warm Byron Warm Macor Dekall Dekall Dekall Dekall Clayto Fultor Clayto Cl	bus 1019 bus 1019 1014/ 1016/ 100/ 100	2019 Suill 2019 Suill </td <td>posted po</td> <td>\$ 775 \$ 775 \$ 775 \$ 80 \$ 90 \$ 90</td> <td>30.00 13.801 30.00 14.032 30.00 19.522 30.00 19.522 30.00 15.936 30.00 15.937 30.00 55.936 30.00 55.936 30.00 54.143 30.00 34.583 30.00 34.583 30.00 32.313 30.00 32.333 30.00 57.331 30.00 57.331 30.00 29.935 30.00 29.935 30.00 29.324 30.00 29.532 30.00 25.924 30.00 25.924 30.00 25.924 30.00 25.924 30.00 25.924 30.00 25.924 30.00 25.924 30.00 25.924 30.00 25.925 30.00 25.924 30.00 25.925 30.00 25.925 <td>100 100</td><td>) \$)<td>750.00 55.204 750.00 176.144 800.00 78.988 800.00 223.664 800.00 215.572 800.00 136.582 800.00 135.582 800.00 136.332 800.00 133.632 800.00 133.332 800.00 133.332 800.00 13.333,728 750.00 21.980 750.00 21.9324 750.00 21.980 750.00 119.800 750.00 15.28 950.00 13.696 950.00 13.696 950.00 13.696 950.00 13.696 950.00 13.696 950.00 13.696 950.00 68.096 950.00 7.588 950.00 7.588 950.00 7.588 950.00 7.588 950.00 7.588 950.00 23.3112 950</td></td></td>	posted po	\$ 775 \$ 775 \$ 775 \$ 80 \$ 90 \$ 90	30.00 13.801 30.00 14.032 30.00 19.522 30.00 19.522 30.00 15.936 30.00 15.937 30.00 55.936 30.00 55.936 30.00 54.143 30.00 34.583 30.00 34.583 30.00 32.313 30.00 32.333 30.00 57.331 30.00 57.331 30.00 29.935 30.00 29.935 30.00 29.324 30.00 29.532 30.00 25.924 30.00 25.924 30.00 25.924 30.00 25.924 30.00 25.924 30.00 25.924 30.00 25.924 30.00 25.924 30.00 25.925 30.00 25.924 30.00 25.925 30.00 25.925 <td>100 100</td> <td>) \$)<td>750.00 55.204 750.00 176.144 800.00 78.988 800.00 223.664 800.00 215.572 800.00 136.582 800.00 135.582 800.00 136.332 800.00 133.632 800.00 133.332 800.00 133.332 800.00 13.333,728 750.00 21.980 750.00 21.9324 750.00 21.980 750.00 119.800 750.00 15.28 950.00 13.696 950.00 13.696 950.00 13.696 950.00 13.696 950.00 13.696 950.00 13.696 950.00 68.096 950.00 7.588 950.00 7.588 950.00 7.588 950.00 7.588 950.00 7.588 950.00 23.3112 950</td></td>	100 100) \$) <td>750.00 55.204 750.00 176.144 800.00 78.988 800.00 223.664 800.00 215.572 800.00 136.582 800.00 135.582 800.00 136.332 800.00 133.632 800.00 133.332 800.00 133.332 800.00 13.333,728 750.00 21.980 750.00 21.9324 750.00 21.980 750.00 119.800 750.00 15.28 950.00 13.696 950.00 13.696 950.00 13.696 950.00 13.696 950.00 13.696 950.00 13.696 950.00 68.096 950.00 7.588 950.00 7.588 950.00 7.588 950.00 7.588 950.00 7.588 950.00 23.3112 950</td>	750.00 55.204 750.00 176.144 800.00 78.988 800.00 223.664 800.00 215.572 800.00 136.582 800.00 135.582 800.00 136.332 800.00 133.632 800.00 133.332 800.00 133.332 800.00 13.333,728 750.00 21.980 750.00 21.9324 750.00 21.980 750.00 119.800 750.00 15.28 950.00 13.696 950.00 13.696 950.00 13.696 950.00 13.696 950.00 13.696 950.00 13.696 950.00 68.096 950.00 7.588 950.00 7.588 950.00 7.588 950.00 7.588 950.00 7.588 950.00 23.3112 950
Lamar Advertising Macon BULLETIN Lamar Advertising Rome Outfront Media Atlanta Clear Channel Outdoor Atlanta Clear Channel Outdoor Atlanta BULLETIN Lamar Advertising Savannah	174251 4915 30301 31752 32033 32952 34981 35001 36711 36711 36711 36711 36711 36711 36711 36711 36711 36711 24672 24672 20711 24672 20711 24672 20711 24672 20711 24672 20711 20711 255212 20711 20711 26682 50302 61781 50682 50302 61781 50682 50302 61781 50682 50302 50682 50302 50762 50777 50762 50762 50762 50762 50762 50762 50762 50777 50762 50762 50777 50762 5077777777	South Lumpkin road south of Walker Street North X-Way south of Armour Road Broadway @ Thomas Street Log Cabin Drive north of Chambers Road Vineville Avenue @ Brookdale Avenue Shurling Drive east of Knightsbridge Drive Highway 129.3 miles north of Rock Creek Highway 129.3 miles north of Rock Creek Riverside Drive2 miles north of Rock Creek Riverside Drive2 miles north of Rock Creek Highway 129.3 miles north of Rock Treek Riverside Drive2 miles north of Rock Treek Highway 53 14 mile west of 53 Spur US 411 West @ Hamilton Crossing Piedmont Road & Dan Lane Ner Peatres Road sorth of Longmic Vay Avendals Road cast of Ine Street Did Covington Highway east of Redan Road Did Covington Highway & Balev Carlor Drive Flat Shoals Avenue & Glenwood Avenue Thurman Drive S00 feet south of Did Conley Road Ted Turne Drive South of Bakleigh Drive Tara Boulevard & Huff Road Joseph E Boone Boulevard west of Chappel Road Highway 55 south of Lees Mill Road Wrightsboro Road west of Damascus Gordon Highway west of Roatnet Highway South of Lees Mill Road	Colum Colum Macor Macor Macor Macor Macor Warne Byron Warne Byron Warne Byron Warne Byron Warne Byron Warne Byron Warne Byron Warne Colub Dekalt Dek Dekalt Dekalt	bus 1019 bus 1019 10144 101	2019 Suill 2019 Suill </td <td>posted po</td> <td>\$ 77 \$ 77 \$ 77 \$ 80 \$ 80 \$ 80 \$ 90 \$ 80 \$ 80 \$ 80 \$ 80 \$ 80 \$ 90 \$ 90</td> <td>0.00 13,801 0.00 13,801 0.00 19,522 0.00 19,522 0.00 55,916 0.00 55,916 0.00 55,916 0.00 55,916 0.00 55,916 0.00 55,916 0.00 24,433 0.00 24,433 0.00 24,533 0.00 22,939 0.00 52,723 0.00 52,733 0.00 29,032 0.00 29,032 0.00 29,032 0.00 29,032 0.00 28,662 0.00 72,924 0.00 28,625 0.00 72,917 0.00 29,632 0.00 72,917 0.00 29,632 0.00 72,917 0.00 28,626 0.00 72,917 0.00 26,133 0.00<td>100 100</td><td>1 \$ 1 \$ 2 \$ 3 \$ 3 \$ 3 \$ 3 \$ 3 \$ 3 \$ 3 \$ 3 \$ 3 \$ 3 \$ 3 \$ 4 \$ 5 \$ 6 \$ 7 \$ 7 \$ 9 \$ 10 \$ 10 \$ 10 \$ 11 \$ 12 \$ 13 \$ 14 \$ 15 \$ 16 \$ 17 \$ 18 \$ 19 \$ 10 \$ 10 \$ 10 \$ 10 \$ 10 \$ 10 \$ 10 \$ 10 \$ 10 \$ 10 \$ 10 \$ 10 \$ 10 \$</td><td>750.00 55.204 750.00 776.144 800.00 78.098 800.00 223.664 800.00 215.572 800.00 133.692 800.00 133.692 800.00 133.692 800.00 133.692 800.00 133.692 800.00 133.480 800.00 133.3728 900.00 3.333.728 950.00 3.949.116 950.00 3.949.116 950.00 13.684.20 950.00 136.892 950.00 136.892 950.00 136.892 950.00 136.892 950.00 136.892 950.00 144.48 950.00 144.564 950.00 145.64 950.00 145.64 950.00 145.64 950.00 145.64 950.00 145.64 950.00 145.63 950.00 145.64 <</td></td>	posted po	\$ 77 \$ 77 \$ 77 \$ 80 \$ 80 \$ 80 \$ 90 \$ 80 \$ 80 \$ 80 \$ 80 \$ 80 \$ 90 \$ 90	0.00 13,801 0.00 13,801 0.00 19,522 0.00 19,522 0.00 55,916 0.00 55,916 0.00 55,916 0.00 55,916 0.00 55,916 0.00 55,916 0.00 24,433 0.00 24,433 0.00 24,533 0.00 22,939 0.00 52,723 0.00 52,733 0.00 29,032 0.00 29,032 0.00 29,032 0.00 29,032 0.00 28,662 0.00 72,924 0.00 28,625 0.00 72,917 0.00 29,632 0.00 72,917 0.00 29,632 0.00 72,917 0.00 28,626 0.00 72,917 0.00 26,133 0.00 <td>100 100</td> <td>1 \$ 1 \$ 2 \$ 3 \$ 3 \$ 3 \$ 3 \$ 3 \$ 3 \$ 3 \$ 3 \$ 3 \$ 3 \$ 3 \$ 4 \$ 5 \$ 6 \$ 7 \$ 7 \$ 9 \$ 10 \$ 10 \$ 10 \$ 11 \$ 12 \$ 13 \$ 14 \$ 15 \$ 16 \$ 17 \$ 18 \$ 19 \$ 10 \$ 10 \$ 10 \$ 10 \$ 10 \$ 10 \$ 10 \$ 10 \$ 10 \$ 10 \$ 10 \$ 10 \$ 10 \$</td> <td>750.00 55.204 750.00 776.144 800.00 78.098 800.00 223.664 800.00 215.572 800.00 133.692 800.00 133.692 800.00 133.692 800.00 133.692 800.00 133.692 800.00 133.480 800.00 133.3728 900.00 3.333.728 950.00 3.949.116 950.00 3.949.116 950.00 13.684.20 950.00 136.892 950.00 136.892 950.00 136.892 950.00 136.892 950.00 136.892 950.00 144.48 950.00 144.564 950.00 145.64 950.00 145.64 950.00 145.64 950.00 145.64 950.00 145.64 950.00 145.63 950.00 145.64 <</td>	100 100	1 \$ 1 \$ 2 \$ 3 \$ 3 \$ 3 \$ 3 \$ 3 \$ 3 \$ 3 \$ 3 \$ 3 \$ 3 \$ 3 \$ 4 \$ 5 \$ 6 \$ 7 \$ 7 \$ 9 \$ 10 \$ 10 \$ 10 \$ 11 \$ 12 \$ 13 \$ 14 \$ 15 \$ 16 \$ 17 \$ 18 \$ 19 \$ 10 \$ 10 \$ 10 \$ 10 \$ 10 \$ 10 \$ 10 \$ 10 \$ 10 \$ 10 \$ 10 \$ 10 \$ 10 \$	750.00 55.204 750.00 776.144 800.00 78.098 800.00 223.664 800.00 215.572 800.00 133.692 800.00 133.692 800.00 133.692 800.00 133.692 800.00 133.692 800.00 133.480 800.00 133.3728 900.00 3.333.728 950.00 3.949.116 950.00 3.949.116 950.00 13.684.20 950.00 136.892 950.00 136.892 950.00 136.892 950.00 136.892 950.00 136.892 950.00 144.48 950.00 144.564 950.00 145.64 950.00 145.64 950.00 145.64 950.00 145.64 950.00 145.64 950.00 145.63 950.00 145.64 <
Lamar Advertising Macon BULLETIN Eamar Advertising Rome Dutfront Media Atlanta Lamar Advertising Clear Channel Outdoor Atlanta BULLETIN Lamar Advertising Savannah BULLETIN	174251 4915 30901 31752 32033 32952 34981 35701 36711 37902 40151 82134 36041 36711 37902 40151 82134 36041 20711 24672 30381 33901 34403 34403 34401 50101 50522 61781 53902 61781 63152 76343 1016 9700 9700 40031	South Lumpkin road south of Walker Street North X-Way south of Armour Road Broadway @ Thomas Street Log Cabin Drive north of Chambers Road Vineville Avenue @ Brookdale Avenue Shurling Drive east of Knightsbridge Drive Highway 129.4 miles north of Rock Creek Highway 129.3 miles north of Rock Creek Riverside Drive. 2 miles north of Southway GA 49 @ Keys Realty Russel Parkway east of 1-75 Mercer University Drive @ Bloomfield Road Highway 53 14 mile west of 53 Spur US 411 West @ Hamilton Crossing Piedmont Road & Dan Lane New Reatres Read sorth of Longnic Vay Avendale Read set of Pin Street Motoral Read set of Pin Street Motoral Read set of Pin Street Motoral Read set of Pin Street Did Covington Highway & Lake Capri Drive Fiat Shoals Avenue & Glenwood Avenue Thurman Drive 500 feet south of Drive Drive Narietta Boulevard & Huff Road Joseph E Boon Road west of Conners Road Highway Esone Boulevard west of Chappel Road Highway So contector north west of Chappel Road Highway 85 south of Lees Mill Road Wrightsboro Road west of Damascus Gordon Highway west of Conners Road Highway 85 south of Lees Mill Road Highway 85 south of Lees Mill Road Highway 80 west of Old Louisville Road	Colum Colum Macor Macor Macor Macor Macor Macor Warm Byron Warm Byron Warm Byron Warm Rome Rome Rome Rome Rome Rome Rome Rom	bus 1019 bus 1019 10144 10141 10144 10014 100141100000000	2019 Suill 2019 Suill </td <td>posted po</td> <td>\$ 775 \$ 775 \$ 775 \$ 80 \$ 90 \$ 90 \$ 95 \$ 95</td> <td>0.00 13.801 0.00 13.801 0.00 44.032 0.00 19.522 0.00 15.916 0.00 15.936 0.00 15.937 0.00 5.916 0.00 5.916 0.00 5.916 0.00 5.4130 0.00 34.583 0.00 32.313 0.00 25.977 0.00 104.175 0.00 27.331 0.00 27.331 0.00 25.924 0.00 25.924 0.00 25.924 0.00 25.924 0.00 25.924 0.00 26.037 0.00 26.037 0.00 26.037 0.00 26.042 0.00 26.141 0.00 26.141 0.00 25.124 0.00 25.124 0.00 25.124</td> <td>100 100</td> <td>) \$)<td>750.00 55.204 750.00 776.144 800.00 78.988 800.00 223.664 800.00 215.572 800.00 135.582 800.00 135.582 800.00 133.582 800.00 133.582 800.00 133.332 800.00 133.332 800.00 133.332 800.00 133.332 800.00 133.332 800.00 133.332 800.00 13.342 800.00 13.342 800.00 229.324 950.00 52.040 950.00 15.28 950.00 15.696 950.00 13.696 950.00 13.696 950.00 68.096 950.00 7.588 950.00 55.088 800.00 265.964 800.00 265.964 800.00 265.964 800.00 2.410.272</td></td>	posted po	\$ 775 \$ 775 \$ 775 \$ 80 \$ 90 \$ 90 \$ 95 \$ 95	0.00 13.801 0.00 13.801 0.00 44.032 0.00 19.522 0.00 15.916 0.00 15.936 0.00 15.937 0.00 5.916 0.00 5.916 0.00 5.916 0.00 5.4130 0.00 34.583 0.00 32.313 0.00 25.977 0.00 104.175 0.00 27.331 0.00 27.331 0.00 25.924 0.00 25.924 0.00 25.924 0.00 25.924 0.00 25.924 0.00 26.037 0.00 26.037 0.00 26.037 0.00 26.042 0.00 26.141 0.00 26.141 0.00 25.124 0.00 25.124 0.00 25.124	100 100) \$) <td>750.00 55.204 750.00 776.144 800.00 78.988 800.00 223.664 800.00 215.572 800.00 135.582 800.00 135.582 800.00 133.582 800.00 133.582 800.00 133.332 800.00 133.332 800.00 133.332 800.00 133.332 800.00 133.332 800.00 133.332 800.00 13.342 800.00 13.342 800.00 229.324 950.00 52.040 950.00 15.28 950.00 15.696 950.00 13.696 950.00 13.696 950.00 68.096 950.00 7.588 950.00 55.088 800.00 265.964 800.00 265.964 800.00 265.964 800.00 2.410.272</td>	750.00 55.204 750.00 776.144 800.00 78.988 800.00 223.664 800.00 215.572 800.00 135.582 800.00 135.582 800.00 133.582 800.00 133.582 800.00 133.332 800.00 133.332 800.00 133.332 800.00 133.332 800.00 133.332 800.00 133.332 800.00 13.342 800.00 13.342 800.00 229.324 950.00 52.040 950.00 15.28 950.00 15.696 950.00 13.696 950.00 13.696 950.00 68.096 950.00 7.588 950.00 55.088 800.00 265.964 800.00 265.964 800.00 265.964 800.00 2.410.272
Lamar Advertising Macon BULLETIN Lamar Advertising Rome Outfront Media Atlanta Clear Channel Outdoor Atlanta Clear Channel Outdoor Atlanta BULLETIN Lamar Advertising Savannah	174251 4915 30301 31752 32033 32952 34981 35001 36711 36711 36711 36711 36711 36711 36711 36711 36711 36711 24672 24672 20711 24672 20711 24672 20711 24672 20711 24672 20711 20711 255212 20711 20711 26682 50302 61781 50682 50302 61781 50682 50302 61781 50682 50302 50682 50302 50762 50777 50762 50762 50762 50762 50762 50762 50762 50777 50762 50762 50777 50762 5077777777	South Lumpkin road south of Walker Street North X-Way south of Armour Road Broadway @ Thomas Street Log Cabin Drive north of Chambers Road Vineville Avenue @ Brookdale Avenue Shurling Drive east of Knightsbridge Drive Highway 129.3 miles north of Rock Creek Highway 129.3 miles north of Rock Creek Riverside Drive2 miles north of Rock Creek Riverside Drive2 miles north of Rock Creek Highway 129.3 miles north of Rock Treek Riverside Drive2 miles north of Rock Treek Highway 53 14 mile west of 53 Spur US 411 West @ Hamilton Crossing Piedmont Road & Dan Lane Ner Peatres Road sorth of Longmic Vay Avendals Road cast of Ine Street Did Covington Highway east of Redan Road Did Covington Highway & Balev Carlor Drive Flat Shoals Avenue & Glenwood Avenue Thurman Drive S00 feet south of Did Conley Road Ted Turne Drive South of Bakleigh Drive Tara Boulevard & Huff Road Joseph E Boone Boulevard west of Chappel Road Highway 55 south of Lees Mill Road Wrightsboro Road west of Damascus Gordon Highway west of Roatnet Highway South of Lees Mill Road	Colum Colum Macor Macor Macor Macor Macor Warne Byron Warne Byron Warne Byron Warne Byron Warne Byron Warne Byron Warne Byron Warne Colub Dekalt Dek Dekalt Dekalt	bus 1019 bus 1019 10144 10141 10144 10014 100141100000000	2019 Suill 2019 Suill </td <td>posted po</td> <td>\$ 775 \$ 775 \$ 775 \$ 80 \$ 90 \$ 90 \$ 95 \$ 95</td> <td>0.00 13,801 0.00 13,801 0.00 19,522 0.00 19,522 0.00 55,916 0.00 55,916 0.00 55,916 0.00 55,916 0.00 55,916 0.00 55,916 0.00 24,433 0.00 24,433 0.00 24,533 0.00 22,939 0.00 52,723 0.00 52,733 0.00 29,032 0.00 29,032 0.00 29,032 0.00 29,032 0.00 28,662 0.00 72,924 0.00 28,625 0.00 72,917 0.00 29,632 0.00 72,917 0.00 29,632 0.00 72,917 0.00 28,626 0.00 72,917 0.00 26,133 0.00<td>100 100</td><td>) \$)<td>750.00 55.204 750.00 776.144 800.00 78.098 800.00 223.664 800.00 215.572 800.00 133.692 800.00 133.692 800.00 133.692 800.00 133.692 800.00 133.692 800.00 133.480 800.00 133.3728 900.00 3.333.728 950.00 3.949.116 950.00 3.949.116 950.00 13.684.20 950.00 136.892 950.00 136.892 950.00 136.892 950.00 136.892 950.00 136.892 950.00 144.48 950.00 144.564 950.00 145.64 950.00 145.64 950.00 145.64 950.00 145.64 950.00 145.64 950.00 145.63 950.00 145.64 <</td></td></td>	posted po	\$ 775 \$ 775 \$ 775 \$ 80 \$ 90 \$ 90 \$ 95 \$ 95	0.00 13,801 0.00 13,801 0.00 19,522 0.00 19,522 0.00 55,916 0.00 55,916 0.00 55,916 0.00 55,916 0.00 55,916 0.00 55,916 0.00 24,433 0.00 24,433 0.00 24,533 0.00 22,939 0.00 52,723 0.00 52,733 0.00 29,032 0.00 29,032 0.00 29,032 0.00 29,032 0.00 28,662 0.00 72,924 0.00 28,625 0.00 72,917 0.00 29,632 0.00 72,917 0.00 29,632 0.00 72,917 0.00 28,626 0.00 72,917 0.00 26,133 0.00 <td>100 100</td> <td>) \$)<td>750.00 55.204 750.00 776.144 800.00 78.098 800.00 223.664 800.00 215.572 800.00 133.692 800.00 133.692 800.00 133.692 800.00 133.692 800.00 133.692 800.00 133.480 800.00 133.3728 900.00 3.333.728 950.00 3.949.116 950.00 3.949.116 950.00 13.684.20 950.00 136.892 950.00 136.892 950.00 136.892 950.00 136.892 950.00 136.892 950.00 144.48 950.00 144.564 950.00 145.64 950.00 145.64 950.00 145.64 950.00 145.64 950.00 145.64 950.00 145.63 950.00 145.64 <</td></td>	100 100) \$) <td>750.00 55.204 750.00 776.144 800.00 78.098 800.00 223.664 800.00 215.572 800.00 133.692 800.00 133.692 800.00 133.692 800.00 133.692 800.00 133.692 800.00 133.480 800.00 133.3728 900.00 3.333.728 950.00 3.949.116 950.00 3.949.116 950.00 13.684.20 950.00 136.892 950.00 136.892 950.00 136.892 950.00 136.892 950.00 136.892 950.00 144.48 950.00 144.564 950.00 145.64 950.00 145.64 950.00 145.64 950.00 145.64 950.00 145.64 950.00 145.63 950.00 145.64 <</td>	750.00 55.204 750.00 776.144 800.00 78.098 800.00 223.664 800.00 215.572 800.00 133.692 800.00 133.692 800.00 133.692 800.00 133.692 800.00 133.692 800.00 133.480 800.00 133.3728 900.00 3.333.728 950.00 3.949.116 950.00 3.949.116 950.00 13.684.20 950.00 136.892 950.00 136.892 950.00 136.892 950.00 136.892 950.00 136.892 950.00 144.48 950.00 144.564 950.00 145.64 950.00 145.64 950.00 145.64 950.00 145.64 950.00 145.64 950.00 145.63 950.00 145.64 <

City of Sugar Hill (Newsletter)



Ready to Dig?

We'll help you do it safely! Call 811 at least a few days before you start any digging project. Whether you are planning to do it yourself or hire a professional, smart digging means calling 811 before each job.

OCTODED



Ready to Dig?

We'll help you do it safely! Call 811 at least a few days before you start any digging project. Whether you are planning to do it yourself or hire a professional, smart digging means calling 811 before each job.

Jan/Feb 2019 vol 17 issue 1 pg 2 Mar/Apr 2019 vol 17 issue 2 pg 4 May/June 2019 vol 17 issue 3 pg 3 July/August 2019 vol 17 issue 4, pg 2 Sept/Oct 2019 vol 17 issue 5 pg 4 Nov/Dec 2017 vol 17 issue 6 pg 4



CIRCULATION: 10,766

City of Sugar Hill Gas Bill (Newsletter/Insert)

ENGLISH

Natural gas, America's most popular home heating fuel, is increasingly popular for use by homeowners, schools, businesses, factories and electric power-generation plants because it is efficient, clean, reliable and a relative bargain compared to alternative energy sources.

In our community, *City of Sugar Hill* provides natural gas to more than 10,000 customers through a network of underground distribution lines. Main gas lines, typically 2-inch in diameter, branch into household service lines which are typically half-inch to three-quarter-inch in diameter and buried 12- to 18-inches below the surface. The service lines end at each customer's meter where gas is delivered.


To protect you and others in the community; federal and state government, along with your utility provider have made your safety a high priority. Any time you dig or move earth in any way, you are required to "Call Before You Dig 48 hours before beginning any digging. When you call 811, they will contact utility owners who will tocate all buried utility lines on your property, so you can safely dig and prevent a potentially hazardous condition. Failure to use the 811 system is a known cause of pipeline accidents. Calling before you dig can prevent a costly or even deadly mistake.

Natural gas is a colorless, odorless gas; however, a chemical that smells like rotten eggs is added to help detect a possible leak. Some of the signs of a gas leak include seeing bubbling water, hearing a hissing or blowing sound from a pipeline or appliance, dead or discolored vegetation in an otherwise green area, or dirt or dust blowing from the ground, or the smell of rotten eggs.

If you smell gas, or just think you might have a gas leak, <u>leave</u> the area immediately and call *City of Sugar Hill* at 770-271-2137 or 911 from a neighboring home or business. <u>Never</u> turn on or off switches, open or close garage doors, use a flashlight or phone/cellphone in the presence of the gas smell, as these devices may be a source of ignition, causing an explosion.

Do your part to familiarize yourself and your family with these natural gas safety tips and continue to enjoy the value, comfort and benefits of America's cleanest, most efficient energy source!

This message is brought to you by *City of Sugar Hill* as a public service. For additional information regarding this message, please call **770-271-2137**.



SPANISH

El gas natural es el combustible de calefacción de hogar más popular en América. El gas natural en cada vez es más popular con propietarios, escuelas, negocios, factorías y plantas eléctricas por que el gas natural es más eficiente, limpio, fiable y una ganga relativa en comparación con otras formas de energía alternativa.

En nuestra comunidad, City of Sugar Hill provee el gas natural a mas de 10,000 por una red de líneas de distribución subterráneo. Estas líneas principales, por lo general de 2 pulgadas de diámetro, están concetadas distintos servicio doméstico, mientras las líneas de servicio domestico son típicamente de media pulgada a tres cuartos de pulgada de diámetro, y están enterradas de 12 a 18 pulgadas debajo la tierra. Las líneas de servicio terminan en cada uno de los metros de las casas donde se distribuye el gas.

Para su protección y la de toda la comunidad, la seguridad es de alta prioridad para el Gobierno Federal y Estado, así como para el proveedor de su servicio. Cada vez que usted excave tierra de cualquier manera, tiene la obligación de Llamar Antes de Excavar 48 horas de comenzar el trabajo. Cuando usted llame al 811, ellos contactarán a la empresa de servicios públicos afectada, la cual localizará las líneas de servicio de su propiedad, para que usted pueda excavar con seguridad y prevenir una situación potencialmente peligrosa. Es sabido que muchos accidentes de tuberías suceden por no llamar al 811. Llamar antes de excavar puede prevenir un error costoso o inclusive la muerte.

El gas natural no tiene color ni olor; pero, para ayudar a detectar un posible escape, al gas se le agrega un químico que huele como a huevos podridos. Algunas de las señales de escape de gas pueden ser ver agua burbujeante, escuchar un silbido que viene del gasoducto, ver la vegetación descolorida o sin vida en donde debería haber un área verde, ver polvo que sopla del suelo o sentir el olor a huevos podridos.

• Si usted piensa que huele el olor de gas o cree que puede tener una fuga de gas: salga del área inmediatamente y llame de una casa o de un negocio vecino a *City of Sugar Hill al 770-271-2137* o al 911. <u>Nunca</u> encienda o apague interruptores, no abra ni cierre las puertas del garaje ni use una linterna, teléfono o celular si hay olor a gas pues esos aparatos pueden ser la fuente de contacto que puede ocasionar una explosión.

Haga su parte de familiarizarse usted y a su familia con estos consejos de seguridad acerca del gas natural y ¡continúe disfrutando de los beneficios, comodidad y costo de la fuente de energía más limpia de los Estados Unidos!

Este es un anuncio de servicio público de City of Sugar Hill. Para más información relacionada con este mensaje, por favor llame al 770-271-2137.



Full Page insert One side English/ Other side Spanish Circulation with Gas bill: 10, 766



City of Sugar Hill Gas Bill (Newsletter/Insert) February Bill, 2019

ENGLISH

Be Safe. Dig Smart. Call First.

Call_before you dig! When you plan to dig or move dirt with mechanical equipment, call 811 at least 48 hours before you dig. Your call to 811 will be directed to the local One Call Center who will then contact affected utilities to have the facilities in your area marked.

Failure to use **811** is a known cause of pipeline accidents. Calling before you dig is the law and can prevent a costly or even a deadly mistake. Striking an underground pipeline may result in fire, explosion and/or asphyxiation.

Here are some simple steps to damage prevention:

- ✓ Survey and Mark Survey proposed excavation areas and mark the dig sites in white paint
- ✓ Call Before You Dig 48 hours prior to digging, call 811 to have underground facilities located. It is the law in Georgia.
- ✓ Wait the Required Time Allow utility owners time to locate and mark the lines
- Respect the Marks Maintain visibility of the marks and safely follow them when digging
- Dig with Care Hand excavate within 24-inches of each side of the locate marks. If you plan to dig anywhere near a marked area, especially using mechanized equipment, use a shovel and carefully hand-dig to expose the lines.

Natural gas is a colorless, odorless gas; however, a chemical that smells like rotten eggs is added to help detect a possible leak. It's a bad smell. That's good! Some of the signs of a gas leak include seeing bubbling water, hearing a hissing or blowing sound from a pipeline or appliance, dead or discolored vegetation in an otherwise green area, or dirt or dust blowing from the ground, or the smell of rotten eggs. If **Your Equipment Contacts a Gas Line**:

- Leave equipment; jumping clear and shuffling away DO NOT turn off the engine.
- Warn others and leave the area quickly; DO NOT congregate around natural gas facilities
- Do not operate any gas pipeline valves or stop the flow of gas or try fold over plastic pipelines
- Leave the excavation open.
- If gas is escaping the pipeline, call 911 then City of Sugar Hill at
 770-271-2137
- If the line is nicked, scraped, gouged, dented or otherwise damaged but not leaking, call City of Sugar Hill at 770-271-2137; these may appear to be minor but can lead to future leaks if not properly repaired

Natural gas, America's most popular home heating fuel, is increasingly popular for use by homeowners, schools, businesses, factories and electric power-generation plants because it is efficient, clean, reliable and a relative bargain compared to alternative energy sources.

To protect yourself and this community, federal and state government, along with *City of Sugar Hill* has made reliability and safety high priorities. For additional information regarding this message, please call us at 770-271-2137.

SPANISH

Tenga Cuidado. Excave con Precaución.

Llame Primero.

¡Llame antes de excavar! Llame al 811 por lo menos 48 horas antes de comenzar a excavar la tierra con un equipo mecánico. Su llamada al 811 erá dirigida a Un Centro de Llamadas locales y este centro se contactará con las empresa de servicios públicos encargado de marcar la área.

Es sabido que muchos accidentes de tuberías suceden por no llamar al 811. Llamar antes de excavar es una ley que puede prevenir un error costoso o inclusive la muerte. Golpear una tubería que está bajo tierra puede ocasionar un incendio, una explosión y hasta la astixia.

Estos son algunos pasos sencillos para prevenir daños:

- Inspeccione y Marque: Inspeccione el área que planea excavar y marque con pintura blanca la área donde vas a trabajar.
- Llame Antes de Excavar: Llame 48 horas antes de excavar, a 811 para que le marquen las líneas subterráneas de servicios que están bajo tierra.
- Espere el Tiempo Requerido: Dele tiempo a los proveedores del servicio para localizar y marcar las líneas.
 Respete las Marcas: Mantenga visibles las marcas y sigalas con cuidado cuando empiezas al excavar
- Excave con Cuidado: Excave a mano unas 24 pulgadas a cada lado de las marcas localizadas. Si planea excavar cerca del área marcada, especialmente con un equipo mecánico, use una pala y cave con la mano cuidadosamente hasta que se vean las líneas de gas.

El gas natural no tiene color ni olor; sin embargo, a este se le agrega un químico que huele como a huevos podridos para detectar una posible fuga. ¡Es un mai olor que trae algo bueno!

Algunas de las señales de una fuga de gas pueden ser ver agua burbujeante, escuchar un silbido que viene del gasoducto o del electrodoméstico, ver la vegetación descolorida o sin vida en donde debería haber un área verde, ver polvo que sopla del suelo o sentir el olor a huevos podridos. Si la máquina que está usando hace contacto con una Línea de Gas:

- Aléjese de la máquina y del área, NO apague el motor.
- Adviértale a los demás y salga del área rápidamente. NO se quede cerca de las líneas de gas natural
- No haga funcionar las valvulas de gas o no detener el flujo de gas o tampoco trate de doblar los conductos de plastico.
- Deje abierto el lugar de excavación.
- Si hay una fuga de gas, llame al 911 luego a City of Sugar Hill al 770-271-2137.
 Si la línea de gas tiene algún corte o está raspada, arrancada, abolíada o tiene algún otro daño pe
- Si la linea de gas tiene algun corte o esta raspada, arrancada, aboliada o tiene algun otro da no hay una fuga, llame a City of Sugar Hill al 770-271-2137. Estos daños parecen menores pero pueden dar lugar a fugas en el futuro si no se reparan correctamente.

El gas natural es el combustible de calefacción de hogar más popular en América. El gas natural en cada vez es más popular con propietarios, escuelas, negocios, factorías y plantas eléctricas por que el gas natural es más eficiente, limpio, fiable y una ganga relativa en comparación con otras formas de energía alternativa.

Para protegerlo a usted y a su comunidad, la seguridad y confiabilidad son de alta prioridad para el Gobierno Federal y Estatal, así como para City of Sugar Hill. Para más información relacionada con este anuncio, por favor llame al 770-271-2137.

Full Page insert One side English/ Other side Spanish Circulation with Gas bill: 10, 766



GEORGIA 811 GEOFENCING HOME DEPOT AND LOWES AUGUST 2019

PERFORMANCE BY GEOFENCE				« < 7 of 7 > »
Garfance Name 🗢	Impressions 🗢	Ciicks 🗢	CTR 🗢	Conversion Zone Visits 🗢 🗢
Cartersville: 100 Gentilly Blvd Cartersville GA 30120	18356	23	0.125%	0
Augusta: 224 Bobby Jones Exp Augusta, GA 30907	12593	23	0.183%	0
Midtown: 650 Ponce De Leon Atlanta GA 30308	16859	24	0.142%	0
N Fulton: 5950 State Bridge Rd Duluth GA 30097	20562	25	0.122%	0
McDonough: 101 Willow Lane McDonough, GA 30253	11285	27	0.239%	0
Peachtree City: 2715 Hwy 54 W Peachtree City GA 30269	24210	29	0.120%	0
Wesley Chapel: 4325 New Snapfinger Wood Decatur GA 30035	16451	29	0.176%	0
Roswell: 1580 Halcomb Bridge Rd Roswell GA 30076	30820	31	0.101%	0
Rome: 103 Hicks Drive Rome GA 30161	45366	45	0.099%	0
Columbus North: 6750 Veterans Plwy Columbus, GA 31909	42684	47	0.110%	0
Dahlonega: 140 Maxwell Lane Dahlonega GA 30533	32589	51	0.156%	0
Buckhead: 2525 Piedmont Road Ne Atlanta GA 30324	69432	114	0.164%	0



View Additional Data

GOVENOR BRIAN KEMP PROCLAIMS APRIL 2019 AS GEORGIA SAFE DIGGING MONTH



Media Contact: Megan Estes 770-823-3936 MEstes@Georgia811.com

GOV. KEMP PROCLAIMS APRIL AS GEORGIA SAFE DIGGING MONTH

Georgia 811 reminds local residents to call 811 before all digging projects

[Duluth, GA] (April 29, 2019) — Today Georgia Gov. Brian Kemp issued a proclamation announcing April as Georgia Safe Digging Month. The proclamation reminds Georgia homeowners to call 811 before starting any outdoor digging projects.

April marks the start of spring digging season, so Georgia 811 and Gov. Kemp are encouraging homeowners to call 811 before they dig to prevent injuries, property damage and inconvenient outages. Every nine minutes an underground utility line is damaged because someone decided to dig without first calling 811.


When calling 811, homeowners are connected to Georgia 811, which notifies the appropriate utility companies of the intent to dig. Professional locators are then sent to the requested digging site to mark the approximate locations of underground lines with flags or spray paint. Once lines have been accurately marked, digging can begin around marked lines.

"We join the governor in strongly encouraging individuals and companies to call 811 before they begin digging," said Meghan Wade, Georgia 811's President & CEO. "By having underground lines marked, homeowners are making an important decision that can help keep them and their communities safe and connected."

Striking a single line can cause injury, repair costs, fines and inconvenient outages. Every digging project, no matter how large or small, necessitates a call to 811. Installing a mailbox, putting in a fence, building a deck and laying a patio are all examples of digging projects that need a call to 811 before starting.

Visit www.Georgia811.com for more information about 811 and the call-before-you-dig process.

BUILD EXPO E-Newsletter



Published

E-Newsletter 6-23-2019

GHCA E-Newsletter AUGUST HIGHLIGHTS (Georgia Hispanic Construction Association

GHCA August Highlights!



Georgia Hispanic Construction Association <info@ To Fiona Bowen

If there are problems with how this message is displayed, click here to view

Every interaction wa community, spe



Pictured above, Josh Chambers and Terry McLaurin, Liaison Managers for Georgia 811 manning the Georgia 811 Booth

Published

E-Newsletter Sept. 2019



Georgia Hispanic Construction Association E-Newsletter– Sept 10, 2019



Every interaction was meaningful and oriented to connect beyond the event! We are extremely proud of our community, sponsors, members, volunteers and partners! Thank you for believing in our mission!



September 10, 2019

E-Newsletter

Subscribers: 1850



Georgia Hispanic Contractors Association

"Safety in Construction Award"

We are proud to announce the awardees of the GHCA 8th Gala 2019 "SOAR"!

Congratulations to the following outstanding companies and individuals!

We can't wait to celebrate the accomplishments all of you have achieved in the Construction Industry in Georgia



November 15, 2019

E Newsletter

Subscribers: 1850



GEORGIA UTILITIES CONTRACTORS ASSOCIATION

E- Newsletter- Sent December 9, 2019



Safety / Education News December 9, 2019

You already know to Call Before You Dig (811), but do you know what to do if someone hits a natural gas line while digging or excavating?



Click here to find out what to look for and what to do:



Georgia 811 is pleased to announce the transition to Geocall, a new locate request software system, to be unveiled the first half of

2020.

Click here for more information

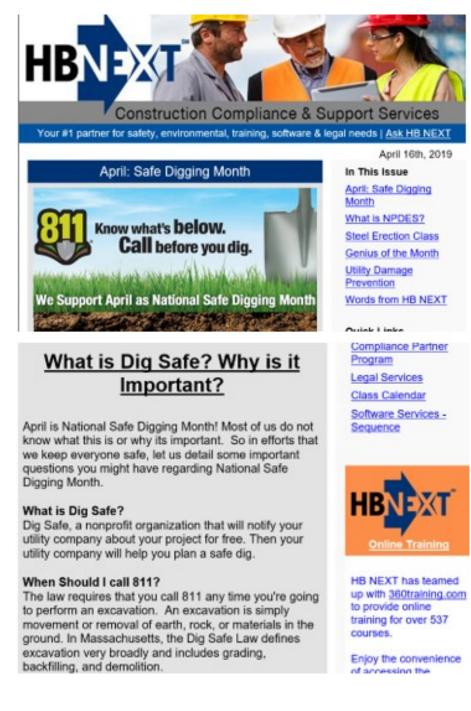
Published

E-Newsletter Dec. 9, 2019

Subscribers: 800



HBNEXT E-Newsletter APRIL 16, 2019



Published E-Newsletter April 16, 2019



133

P4 E-Newsletter

RUN (or walk) to Register for the GA811 Run/Walk 5k

View this email in your browser



Published

E-Newsletter 8-26-2019

STATE BY STATE GARDENING MAGAZINE JULY 2019– E NEWSLETTER





July 2019 eNewsletter **Šouthern Edition**



Creating a Re-purposed Garden

Raised beds are a great place to recycle By Kelly Bledsoe

Raised-bed gardens are wonderful for many different reasons. Raised garden beds keep pathway weeds out of your garden, provide good drainage, prevent soil compaction and serve as a barrier to pests such as slugs and snails. The sides of the beds keep your valuable garden soil from eroding or being washed away during heavy rains. In many regions, gardeners are able to plant earlier and harvest later in the season because the soil is warmer when it is above ground level.

There are also great advantages for you, the gardener, as well. Raised beds allow you to tend your garden from the comfort of the garden path or a stool - no more bending over to pull weeds or trim plants. They tend to bring more order and a pleasing geometry to your garden.

There are numerous "ready-to-go" raised-bed gardens that can


(e(o) Nin MA(e) i BEFORE

be purchased, but as my father is so fond of saying, "Why not

use something indigenous to the area?" In other words, recycle what you already have in your yard.

July 5, 2019 **E-Newsletter** Subscribers: 70,300

GABCON Sponsorship 2019



Georgia 811 Headshot Station Sponsor

- Logo on all event marketing materials
- Digital signage
- Recognition during events
- GABCON Program 1/2 page ad





P4 Golf Tournament Sponsorship August 2019



Pictured:

Keith Reese/Kinder Morgan Mike Bell/Georgia 811 Carlton McLaurin Terry McLaurin/Georgia 811



Tennis Valdosta Sponsorship 2019 USTA Georgia Mixed Doubles State Championships– August 2019

Consisted of 3 banners and back of T-shirt logo placements

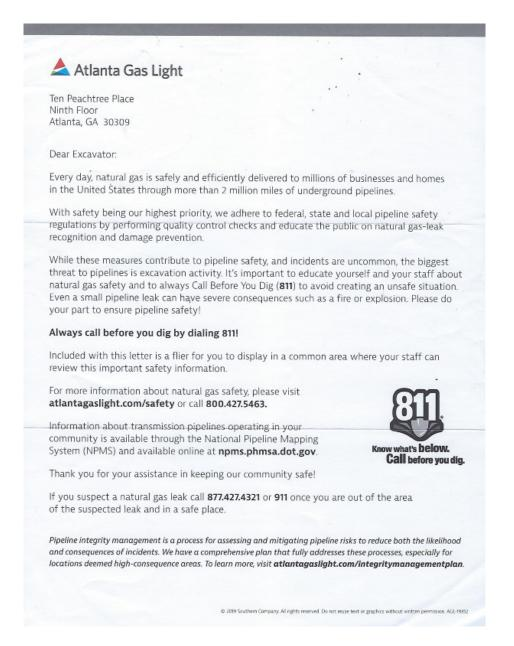








Atlanta Gas Light Mass Mailing to Excavators



2 page letter sent to excavators in Georgia



Continued next page

Atlanta Gas Light Mass Mailing to Excavators





Georgia Power Media Release August 9, 2019

NEWS RELEASE Aug. 9, 2019

Contact: Media Relations, Georgia Power, 404-506-7676, www.georgiapower.com

Georgia Power, Georgia 811 team up for National 811 Day

Efforts highlight importance of contacting 811 before you dig

ATLANTA - Aug. 9, 2019 - Georgia Power and Georgia 811 have teamed up once again to raise awareness for National 811 Day on August 11 ("8-11"). Employees at Georgia Power's Customer Care Center received a surprise visit today from Digger Dog, Georgia 811's mascot, to help them become more familiar with digging notification requirements. In addition, technicians from the company's underground location team demonstrated the tools and techniques used as they actually located and marked live underground lines onsite at Georgia Power's Customer Care Center.



"The safety of our employees and our communities is our top priority and having Georgia 811 and Digger Dog visit was a great reminder for our team of one way we can help our customers stay safe and prevent costly power outages from digging accidents," said Kevin Kastner, vice president of Customer Services. "This translates into our teammates being able to help customers understand the importance of contacting 811 to have underground power lines and other buried utilities marked before starting digging projects."

Georgia Power Cable Locator Joe Shannon marks underground power lines. Georgia Power works every day with Georgia 811, a nonprofit corporation dedicated to preventing damage to underground utilities and promoting public safety, to ensure that projects are safe and comply with the "Georgia Dig Law." The law requires contact with Georgia 811 before

mechanized digging to have buried power, communications, gas and water lines clearly marked, typically with flags, spray paint or both, to help prevent injuries, unintended service disruptions, repair costs and fines. In the first six months of 2019, Georgia Power has responded to approximately 440,000 requests for locating and marking of its underground power lines.

Georgia Power reminds customers of the importance of calling 811 or visitingGeorgia811.com, to enter a location request at least two days before they dig. There is no charge for 811 location requests and contacting 811 is also recommended for smaller, manual jobs, such as planting trees, installing fences or mailboxes or other digging activity. Once the request is received, Georgia 811 notifies affected member utility companies, who send a professional technician to identify and mark underground lines.

A Public Safety Announcement (PSA), produced in partnership with Georgia 811, demonstrates how quick and easy it is to have underground lines identified. The PSA, available here for hi-resolution media download in 15- and 30-second versions, can also be viewed on Georgia Power's YouTube page.

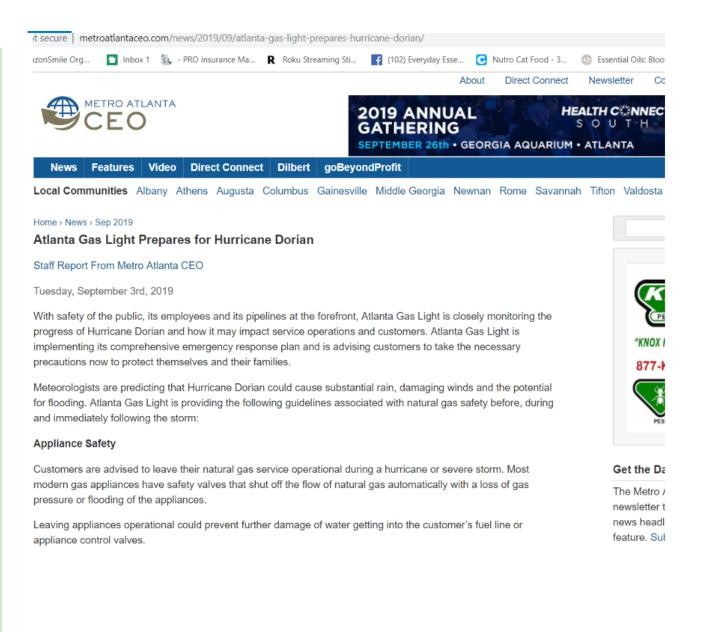
###

About Georgia Power:

Georgia Power is the largest electric subsidiary of Southern Company (NYSE: SO), America's premier energy company. Value, Reliability, Customer Service and Stewardship are the cornerstones of the company's promise to 2.6 million customers in all but four of Georgia's 159 counties. Committed to delivering clean, safe, reliable and affordable energy at rates below the national average, Georgia Power maintains a diverse, innovative generation mix that includes nuclear, coal and natural gas, as well as renewables such as solar,

hydroelectric and wind. Georgia Power focuses on delivering world-class service to its customers every day and the company is consistently recognized by J.D. Power and Associates as an industry leader in customer satisfaction. For more information, visit <u>www.GeorgiaPower.com</u> and connect with the company on Facebook (<u>Facebook.com/GeorgiaPower</u>), Twitter (<u>Twitter.com/GeorgiaPower</u>) and Instagram (<u>Instagram.com/ga_power</u>).

Metro Atlanta CEO



September 3, 2019

Web article

Www.metroatlantaceo.com

CONTINUED NEXT PAGE

Metro Atlanta CEO

ot secure metr	oatlantaceo.c	om/news/2019/09/atlant	a-gas-light-prepares-hu	rricane-dorian/	
azonSmile Org	🛅 Inbox 1	🐘 - PRO Insurance Ma	R Roku Streaming Sti	f (102) Everyday Esse	ONUTION Cat Food - 3

Electronic ignition appliances will not come on when the power source has been impacted.

Lowering the temperature on the central heat at the thermostat and turning the water heater to its lowest hot water setting is the best option.

If you are uncomfortable leaving your appliances operational, contact a trained professional (certified plumber or HVAC representative) to shut off your appliances at the cutoff valves. When it is safe to do so, have them return to turn the valves back on, leak test the line and turn on and test the appliance for safe operation.

If flooding occurs at a residence or business and the gas appliances are under water, customers are advised not to operate their appliances until a safety inspection is conducted by a certified plumber or HVAC representative.

Detecting Gas Leaks

If customers smell the distinctive rotten-egg odor associated with natural gas, they should leave the area immediately and move a safe distance away from the potential leak, while avoiding any action that may cause sparks.

Look for blowing dirt, discolored vegetation or continued bubbling in standing water.

Customers should never try to identify the source of a leak or stop the leak themselves.

Avoid using any sources of ignition, such as cell phones, cigarettes, matches, flashlights, electronic devices, motorized vehicles, light switches or landlines, as natural gas can ignite from a spark or open flame, possibly causing a fire or explosion.

Customers should call the Atlanta Gas Light 24-hour emergency response line at 1.877.427.4321 or 911 once they are in a safe place out of the area of the suspected leak. They should also stay away until Atlanta Gas Light or emergency personnel indicates it is safe to return.

Damage Prevention

Strong winds and saturated ground could cause trees to become uprooted. Before removing downed trees, customers should contact Georgia 811 by calling 811 to have the location of underground utility lines marked because downed trees could become tangled with the natural gas lines.

If a natural gas meter is damaged or natural gas line is exposed, customers should immediately leave the area and

September 3, 2019

Web article

Www.metroatlantaceo.com

CONTINUED NEXT PAGE

Metro Atlanta CEO

azonSmile Org... 💽 Inbox 1 🐘 - PRO Insurance Ma... R Roku Streaming Sti... 😭 (102) Everyday Esse... 💽 Nutro Cat Food -

If a natural gas meter is damaged or natural gas line is exposed, customers should immediately leave the area and call the Atlanta Gas Light 24-hour emergency response line at 1.877.427.4321 or 911 from a safe location.

Meter Safety

Customers are encouraged to know the location of their natural gas meter.

Following a weather emergency, customers should ensure the natural gas meter is visible, and the area surrounding the meter is free of trash and debris. Mechanical equipment used after the storm to clean up a location may damage the meter if it is hidden.

If a natural gas meter is damaged or an underground gas line is exposed, customers should immediately leave the area, and call the Atlanta Gas Light 24-hour emergency response line at 1-877-427-4321 or 911 from a safe location

Natural Gas Generators

During a power outage, natural gas generators provide continuous fuel supply from an existing natural gas line. Whi these units are available in a range of sizes to meet various energy needs, customers are encouraged to contact Atlanta Gas Light prior to the installation to determine whether their service line and meter meets load requirements for the generator's safe and efficient operation.

Carbon Monoxide Safety

To ensure the safe, proper operation of natural gas appliances, such as a furnace and water heater, and to prevent the potentially hazardous buildup of carbon monoxide within your home or business, ensure that outdoor vent openings and air intakes are not obstructed.

If customers smell natural gas or suspect carbon monoxide is present in their home or business, they should immediately leave the area and call the Atlanta Gas Light 24-hour emergency response line at 1-877-427-4321 or 911 from a safe location.

Residents are encouraged to seek medical attention immediately if anyone in their home or business experiences possible symptoms of carbon monoxide

September 3, 2019

Web article

www.metroatlantaceo.com


Mass Mailing for PHMSA

Requirement for Gas

Operators sent

by **Georgia 811**

2019



Pipeline operators adhere to federal, state and local pipeline safety regulations by performing quality control checks and educate the public on natural gas-leak recognition and damage prevention.

While these measures contribute to pipeline safety, and incidents are uncommon, the biggest threat to pipelines is excavation activity. It's important to educate yourself and your staff about natural gas safety and to always Call Before You Dig (811) to avoid creating an unsafe situation. Even a small pipeline leak can have severe consequences such as fire or explosion. Please do your part to ensure pipeline safety!

Remember

- CONTACT Georgia 811 before you dig by either dialing 811 or online at Georgia811.com.
- AWAIT the required amount of time before digging (Forty-eight hour notice beginning the next business day after such notice is provided, excluding hours during days other than business days.)
- RESPECT the marks

 EXCAVATE with care. Demolition is considered excavation. Check the Positive Response Information System (PRIS) to see how utilities have responded to your locate request – Call 88.670.2902, access it online at Georgia811.com or download the GA811 mobile app for Apple and Android devices.

For more information contact your local gas company (see list inside) and visit: georgia811.com | call811.com Information about transmission pipelines operating in your community is available through the National Pipeline Mapping System (NPMS) and available online at npms.phmsa.dot.gov. For more information regarding local One Call requirements, call 811 or visit Georgia81.com.

Thank you for your assistance in keeping our community safe!

a *información está disponible en español a:* p://georgia811.com/GA811/media/RP1162 Mailout Espanol.pc

Important Natural Gas Safety Information from Georgia's Pipeline Operators



Always call before you dig by dialing 811!

You already know to Call Before You Dig (811), but do you know what to do If you or someone you are working with hits a natural gas line while digging or excavating?

If you are aware that a natural gas line has been hit or you:

- SEE blowing dirt, discolored vegetation or continued bubbling in standing water.
- · HEAR the hissing or roaring noise of natural gas escaping.

 SMELL the distinctive, rotten-egg odor associated with natural gas. Natural gas is colorless and odorless, so we add a chemical odorant called mercaptan for easy detection. This odorant has

 a distinctive 'rotten egg' type odor. You should act any time you detect even a small amount of this odor in the air.



Should an emergency arise with or near a gas pipeline, please:

- DO NOT attempt to repair the damage yourself.
- LEAVE the area immediately and move a safe distance
- away from potential leak, while avoiding any action that may cause sparks.

 AVOID using any sources of ignition, such as cell phones, cigarettes, matches, welders, flashlights, electronic devices or motorized vehicles, as natural gas can ignite from spark or open flame, possibly causing a fire or explosion. Natural gas is non-toxic, lighter than air and displaces oxygen. In severe cases, if not used properly, natural gas can also lead to asphyxiation.

 CALL 911, your local gas company (see list inside) and Georgia 811 once you are out of the area of the suspected leak and in a safe place. Stay away until a representative from the pipeline operator or emergency personnel indicates it is safe to return.

Note Be aware that some individuals may not be able to detect the obscart because they have a diminished sense of smell, offactory fatigue or because the color is being masked by other ooks in the area. Certain constituous may cause the obscarts to diminish so that it, is not detectable. Some gas lines, due to their unique function, may not have

Continued next page

Mass Mailing for PHMSA Requirement for Gas **Operators sent** by Georgia 811 2019

Opera	1013	and the second second						
Albany Water, Ga Commission	is & Light	City of Colquitt 229.758.4116		- City of Hawkinsville 706.637.6648	City of 229 305	Quitman 7020	City of Vi 229.805.11	ienna 55
129.883.8330 Atlanta Gas Light		City of Commerce		City of Hogansville		Richland		arner Robins
014274321 Justell Natural G		City of Cordele 229.9479858		City of LaFayette		Royston		aynesboro
70.948.1841 optio	n 1	229.9479991 City of Covington		23595.0851 City of LaGrange		Shellman	City of W 706.518.36	est Point
78 409 6092 78 449 8488		City of Cuthbert		106.883.2130	229.894	7235	706.518.5e 706.518.67 706.501.80	31
70.769.8186 City of Adel		229732.2323 229732.7188		70.963.3332	770.464		City of W 770.86776	29
29.356.2788 Ity of Americus		City of Dawson 229.995.4414		City of Louisville 106.360.2332 106.299.3782	City of 706.444	5171	678.516.32	oodland
29.938.0542 ity of Andersom	ville	City of Doerun 229:891.0553		178.494.2474 Sity of Lumpkin	City of 912.764 912.764	Statesboro 6154 9911	706.975.36 City of W	
29.942.0073 ity of Ashburn		City of Donalsonville 229.524.2175		(29.838.4335) (29.321.9787	City of 770.527.	Sugar Hill	- 706.699,03 706.547.30	310
29.5671715 29.5677153		229.524.2117 City of Douglas		Dity of Madison 106.342.1200		Summerville	 Dalton Ut 706.27813 	
ity of Bainbridge 29.248.2014	e	912.384.3302 311	ĺ	Tity of Manchester 06.846.3155		Sylvania		hitfield SWA 45
ity of Blakely 29723.5150		City of Dublin 478 2775050		City of Millen 178.982 2750	City of	Sylvester	— Decatur C Industrial	Park
ity of Bowman 06.245.5432		City of Eatonton 706.485.3311	č	06.526.7866 Tity of Monroe		Tallapoosa	229,400,28	999
05498.0965 ity of Buford	i	City of Edison 229.308.4492		70.2673429 Tty of Monticello		Thomasville	Fitzgerald Bond Corr 229.426.54	
10 932 7986 ity of Cairo		City of Elberton 106 213 3278		06.819.0308 06.468.4930		Thomson	229.426.54	55
29.3771954	The second second	City of Fort Gaines		ity of Moultrie	706,595		Jointly Ov 478.654.60	wned Natural Gas 59
29.3287574		City of Fort Valley		City of Nashville	City of	T0000a	855.216.63	
ity of Cartersvil 70.3875642		478 825 5482 City of Grantville		229 316 3667 City of Ocilla	706.49	13305 0.2884	87742743	
ity of Claxton		770.5501440 City of Greensboro		2294245301 City of Pelham		Unadilla		
Sity of Cochran CRESS2 7869		706.453.7967 City of Hartwell		229 294 6000 City of Perry	478.24 478.24 478.25	4,6184	Tri-Count 706.743.8	ty Natural Gas 484
¢78.562.7910 ¢78.562.7912		706.376.4756		478.955.4910		Union Point		
Count Appling Atlanta Gas	Calhoun Edison	Cook Actel Coweta	Fannin Fayette Atlanta Gas	Haralson Aclanta Gas Light Taliapootsa	Laurens Atlanta Gas Light Dublin Dublin	Muscogee Liberty Utilities	Screven - Sylvania Slatesborn	Twiggs Atlanta Gas Light • Warner Robin
Appling Atlanta Gas Light	Calhoun Edison	Adel	Fayette Arlanta Gas		Laurens Aciaetta Gas Light Dualin Jointly Dwned	Newton Atlanta Gas	Sylvania Statesboro	Warner Robin
Appling Atlanta Gas Light Atkinson	Calhoun Edison Camden Atlanta Gas Light Candler	Adel Coweta Atlanta Gas	Rayette Atlanta Gas Light Floyd		1 State		Sylvania Statesboro Seminole Donalsonville	• Warner Robin Unlan
Appling Atianta Gas Light Atkinson Bacon Atlanta Gas Light	Calhoun Edison Camden Atlanta Gas Light Candler Statistoro Camel	Adel Coweta Atianta Gas Light Grange Southem Company	Fayette Atlanta Gas Light Atlanta Gas Light Adairsville Cartersville	Adapta Gas Light Tallapoosa Harris Liberty Utilities West Point Hart	Light Dunlin Jointly Dwned Liee Albany	Newton Atlanta Gas Light Covington Social Circle	Sylvania Statesborn Donalsonville Spakting Atlanta Gas Light	Union Union Useon Atlanta Gas Light
Appling Assista Gas Ight Atkinson Bacon Hianta Gas Jadwin Baker Baldwin	Calhoun Edison Allenta Gas Light Candler Statestoro Carolle Atlanta Gas Light	Adel Coweta Atlanta Gas Light Grantville LaGrange Southern	Feyette Aclanta Gas Light Atlanta Gas Light Adarsville Cartesville Dalton Summerville	Adapta Gas Light Tallapoosa Liberty Utilities West Point Hart Hartzeel Royston Toccoa Heard	Light Dunlin Jointly Dwned Liee Albany	Newton Atlanta Gas Left Govington Social Circle Connee Atlanta Gas Light Monroe Winder	Sylvania Statesboro Donalsonville Donalsonville Atlanta Gasi Light Stephens Toccoa	Union Union Useon Atlanta Gas Light Walker Atlanta Gas
Apoling Arisinta Gas Light Atkinson Bacon Bacon Baker Baker Baldwin Atlanta Gas Light Dictiin	Calhoun Edison Camden Atlanta Gas Light Candler Statistoro Camel	Acel Coweta Artianta Gas Light Grantwille LaGrange Southern Company Cawford Atlanta Gas	Fayette Atlanta Gas Light Atlanta Gas Light Adairsville Cartersville	Adaata Gas Light Tallapoosa Liberty Utilities Weet Point Hart of Rystein Rystein Roccia Heard Adaata Gas Light Southern Corr-	Light Dualin Jointly Dwned Lee Abany Liberty Atlanta Gas Light Light Lincoln	Newton Atlanta Gas Light Govington Social Circle Monroe Winder Oglethorpe Atlanta Gas	Sulvania Statesborn Donalsonville Spakting Atlanta Gas Light Stephens	Warner Robin Waner Robin Union Union Marta Gas Light Walker Adarta Gas Light Lafayette Thomas
Appling Artarta Gas Ight Atkinsan Bacon Atkanta Gas Ight Baker Baker Baker Baker Baker Baker Baker Baker Baker Baker Baker	Calhoun Eston Albura Gas Light Candler Statisticon Albura Gas Light Catoosa Albura Gas Light Catoosa Albura Gas	Adal Coweta Attanta Gas Light Grantulle LaGrange Southem Company Crangent Rom Vallay Crisp Corsele Corsele	Feyette Aclanta Gas Light Atlanta Gas Light Adairsville Cartesville Dalton Summerville Forsyth Atlanta Gas	Adiasta Gas Light Tallopoosa Liberty Utilities West Point Harts Royston Royston Toccoa Meand Adiasta Gas Light Southern Com- pany Hener	Light Dualin Joanty Dwned Lee Albany Light Light Light Lincoln Long Atanta Gas Long Atanta Gas Long Long	Newton Aelanta Gas Light Covingtor Social Cindle Ocoase Atlanta Gas Monroe Winder Oglethorpe Atlanta Gas Light Thr-Courty Packling	Sylvania Statesborn Seminole Donalsonville Spalding Atlanta Gas Light Stephens Tocosa Stewart Eumpkin Richand	Light Warner Robin Union Upson Attanta Gas Light Ught Thom Walton Atlanta Gas Light Thom Walton Atlanta Gas Light Dight Ught Ught Ught
Appling Astanta Gas Astanta Gas Hanta Gas Hanta Gas Lept Bakker Bakker Bakker Bakkar Banta Gas Lept Afaata Gas Lept Afaata Gas Lept Afaata Gas Lept	Calhoun Edison Canden Aleinta Gas Light Candler Statestoon Canol Alanta Gas Light Charlion Ananta Gas Light Charlion Ananta Gas Light	Add Coveta Atlanta Gas Liban Liban Liban Company Company Company Company Consel Con	Espette Arlanta Gas Light Arlanta Gas Light Arlanta Gas Light Cartersville Dation Sammerville Forsyth Atlanta Gas Light Atlanta Gas Light Atlanta Gas Light Atlanta Gas Light Atlanta Gas Light Cartersville Dation Sammerville Forsyth Atlanta Gas Light Cartersville Dation Sammerville Forsyth Royston Royston Cortersville Cartersvill	Adjanta Gas Light Tallacoosa Hartoo Harto West Pont Nearly Unities West Pont Hartowil Adjanta Gas Light Scottern Com- pany Adjanta Gas Light Gas	Legin Joseffy Durind Locality During Heat Abarty Legit Lincelis Light Lincelis Li	Newton Actianta Gass Light Goving Lorde Artisela Gass Light Monitor Windler Oglethorspe Actianta Gass Light Monitor Monitor Actianta Gass Light Related a solution Light Related a solution	Sylvania Statesborn Statesborn Ponalsonville Donalsonville Adanta Gas Light Stephens Tochaa Stewart Linghan Stewart Linghan Stewart Linghan Stewart Linghan Stewart Linghan Stewart Linghan Stewart Linghan Stewart Linghan Stewart	Light Warner Robin Union Asserta Gas Light Walker Adlanta Gas Light Light Thom Walker Adlanta Gas Light Light Thom Mainta Gas Light Upton Walker Adlanta Gas Light Statta Adlanta Gas Light Statta Adlanta Gas Light Statta Adlanta Gas Light Statta Adlanta Gas Light Statta Adlanta Gas Light Statta Adlanta Gas Light Statta Adlanta Gas Light Statta Adlanta Gas Light Statta Sta
Apoling Kanta Gao Katata Gao Katina Gao Jan Katina Gao Jan Katata Gao Jan Katata Gao Jan Katata Gao Jan Katata Gao	Calhoun Edison Adverta Gais Light Candier Statisticon Statisticon Adverta Gais Light Canona Adverta Gais Light Charling Adverta Gais Light Charlon Adverta Gais Light	Aoil Crowta Afright Gas Darthen Company Com	Fayette Arlanta Gas Light Hayd Atlanta Gas Light Cartersville Datter Sammerville Forsyth Atlanta Gas Light Franklin Royston Toccoa	Adjanta Gas Light Talapoosa Light Light Short West Pont Rest Rest Rest Rest Rest Rest Rest Res	Light Dualin Joanty Dwned Lee Albany Light Light Light Lincoln Long Atanta Gas Long Atanta Gas Long Long	Newton Actanta Gaia University Social Circle Actanta Gaia University Winder Actanta Gaia University Minder Actanta Gaia University Actanta Gaia University Peach Actanta Gaia University	Sylvania Statestorn Statestorn Donalizer Contra Stephens Tocina Stephens Tocina Stephens Tocina Stephens Tocina Stephens Richland Stephens	Union Warner Robin Union Upgon Ablerta Gas Light Ught Buftord Covragion Lawrenceville Madison Social Cardie Winder
Apaling Cast Cast Cast Cast Cast Cast Cast Cast	Calhoun Edison Adata Las Light Candler Statisticon Candler Statisticon Candler Statisticon Candler Statisticon Candler Manta Gas Light Charlon Adata Gas Light Charlon Adata Gas Light Canton Adata Gas Light	Add Covets Covet	Espette Atlanta Gas Light Atlanta Gas Light Atlanta Gas Light Sammerville Esammerville Esammerville Esamta Gas Light Royston Toccoa	Adata Gas Light Talipoots Elefty Utilities West Poulties West Poulties West Acad Repair Com- pany Heard Gas Light Hearts Gas Light Heart He	Legin Joseffy Durind Locality During Heat Abarty Legit Lincelis Light Lincelis Li	Nexton Besters assisters Covergent Covergent Assisters Assisters Assisters Assisters Assisters Assisters Assisters Assisters Upft Assisters Assisters Upft Assisters Assisters Upft Assisters Assist	Sykamia Skazebon Stazebon Donisornulle Donisornulle Data Anter Stewart Lumpkin Stewart Lumpkin Stewart Adjanta Gas Light Amencia Amenc	Light Warner Robin Union Union Adapta Gas Light Union Materia Gas Light Union Materia Gas Light Bufyot Govingtowith Matison Monroe Social Cintle Minder
Apoling Kanta Gao Katata Gao Katina Gao Jan Katina Gao Jan Katata Gao Jan Katata Gao Jan Katata Gao Jan Katata Gao	Calhoun Edison Adata Las Light Candler Statisticon Candler Statisticon Candler Statisticon Candler Statisticon Candler Manta Gas Light Charlon Adata Gas Light Charlon Adata Gas Light Canton Adata Gas Light	Aoil Crowta Afright Gas Darthen Company Com	Reyette Adamta Gas Light Reyet Adamta Gas Light Adamta Gas Light Adamta Gas Light Resytto Rocca Reyeta Gas Light Company Reyeta Gas Light Southern Company Glarock	Adata Gas Light Talaboosa Elenty Utilities West Points West Points West Points West Points Research Research Research Southern Com- pany Heavy Heavy Light Heaving Gas Light Heaving	Alerta Gas Light Anany Alerty Adams Light Light Light Light Light Light Light Light Light Light Atlanta Gas Light Atlanta Gas Light Mexendes Atlanta Gas Light Mexen Mexen Atlanta Gas	Networks Coverage Coverage Attachts Gas Attachts Gas Winder Coccess Attachts Gas Winder Coccess Attachts Gas Winder Coccess Attachts Gas Technore Attacht Gas Attacht Attacht Attacht Gas Attacht Attacht Atta	Sykamia Skazebon Stazebon Donisornulle Donisornulle Data Anter Stewart Lumpkin Stewart Lumpkin Stewart Adjanta Gas Light Amencia Amenc	Light Warner Robin Union Union Adapta Gas Light Union Materia Gas Light Union Materia Gas Light Bufyot Govingtowith Matison Monroe Social Cintle Minder
Appling Appling Astronomous	Calhoen Edison Carden Alexa Calo Light Cardier Statisticon Cardier Statisticon Cardier Actanta Gas Light Cations Actanta Gas Light Cations Cat	Add Covers Light Construction Light Construction Company Co	Repette Adams Gas Light Repet Adams Gas Adams Gas Light Sammeville Data Data Sammeville Repet Adams Gas Light Repet Repet Repet Sammeville Contexno Gimer Contexno Gimer Cherestics Contexno Con	Adjanta Gar Light Light Light Light Light Netry Utilies West Not Hart Netry Netro Adjant Adjant Social Mart Mart Mart Netro Netry Netry Light Adjant Social Social Social Mart Mart Mart Mart Mart Netry Netry Light Adjant Social Social Mart Mart Mart Mart Mart Mart Mart Mart	Asianty Durinde Lee Abanty Abanty Abanty Abanty Abanty Abanta Light Ligh	Networks Anarota Saki Lenth Covingtor Social Lindle Covingtor Social Lindle Atlanta Casa Mindle Consec Atlanta Casa Mindle Consec Atlanta Casa Lindle Atlanta Casa Lindle Packlarg Atlanta Casa Lindle Packlarg Atlanta Casa Lindle Consec Atlanta Casa Lindle Consec Atlanta Casa Lindle Atlanta Casa Atlanta Casa Lindle Atlanta Casa Atlanta Casa Atlanta Casa Atlanta Casa Atlanta Casa Atlanta Casa	Sylvania Stateston Donaloonville Donaloonville Allona Gas Light Stewart Stewart Bochan Stewart Stewa	Light Washer Robin Union
Apoling Apoling Apoling Aktinsan Aktinsan Asace	Calhoon Edison Activata Gas Light Stanstoon Condier Stanstoon Condier Stanstoon Condier Stanstoon Condier Activata Gas Light Chartan Gas Light Chartan Gas Light Chartan Gas Light Chartan Gas Supplit	Add Covers Light Caraban Company Company Company Company Company Company Company Construction Co	Reyette Adamta Gas Light Reyet Adamta Gas Light Adamta Gas Light Adamta Gas Light Reyeton Royaton Royaton Royaton Royaton Royaton Royaton Royaton Royaton Royaton Royaton Royaton Royaton Royaton Company Glarock	Addata Gas Light Balapoosa Light Hattpoosa Herty Utilies West Notel Hatt Addata Addata Addata Addata Gas Light Addata Gas Light Addata Gas Light Company Herty Herty Company Herty Company Herty Company Herty Company Herty Herty Herty Company Herty Herty Company Herty Herty Company H	Advanta Joseffy Downed Lee Advany Advanta Gas Light Light Light Light Light Light Light Covendes Advanta Gas Light Light Covendes Advanta Gas Light Matcon Coventy Matcon Coventy Matcon Coventy Matcon Coventy	Networks Construction Constr	Sylvania Sylvania Seatonole Donaloonville Seatonole Donaloonville Seatonole	Light Washer Robin Union
Appling Appling Abints can light Abints can Abints can Abints can Abints can Abints Abints can Abints Abint	Calhoon Edison Activata Gas Light Staansboon Condier Staansboon Condier Staansboon Condier Staansboon Condier Activata Gas Light Charlan Gas Light Charlan Gas Light Charlan Gas Supht Gas	Add Covers Light Control Case Light Control File Company Co	Repette Adams Gas Light Peret Adams Gas Adams Gas Data Data Data Data Data Data Data Da	Addata Gas Light Talapoosa Light Light Netry Utilies West Pont Rest Rest Rest Rest Rest Rest Rest Res	Asianty Durinde Lee Ahany Abanty Abanty Abanty Abanty Abanty Abanty Light Light Light Light Light Lownies Atlanta Gas Light Atlanta Gas Light Macine Atlanta Gas Light Macine Macin	Newton Resto Covingion Social Cardie Covingion Covingion Activity Ight Ministe Winde Restores Restores Restores Restores Restores Light Restores Restores Restores Light Restores Resto	Sykamia Sykamia Sikamia Donaborwile Statistica Statisti	Light Maker Robin View Robinson Ro
Appling Appling Appling Applications Applications Applications Baker Baker Baker Baker Baker Baker Baker Applications Appl	Calhoun Edison Addien Staanstoon Carolie Staanstoon Digit Caroli Adapta Gas Light Charlon Adapta Gas Light Charlon Adapta Gas Light Charlon Adapta Gas Light Charlon Adapta Gas Light Charlon Adapta Gas Light Charlon Adapta Gas Light Charlon Adapta Gas Light Charlon Adapta Gas Light Charlon Char	Add Covets Light Grantwile Light Grantwile Light Company Cranter Regent Fort Valley Craftele Corrilelee Corrilelee Corrilelee Corrilelee Corrilelee	Repette Light Light Repet Adapt Adapt Souther Southers Southers Repet Re	Addata Gas Light Talapoosa Light Hartoosa West Notel Hart Addata Addata Addata Gas Light Addata Gas Light Addata Gas Light Content Comp Paray Addata Gas Light Content Comp Paray Addata Gas Light Content Comp Paray Addata Gas Light Content Comp Paray Addata Gas Light Content Comp Paray Content Comp Paray Content Comp Paray Content Comp Paray Content Comp Paray Content Comp Paray Content C	Alama Jostity Dunned Lee Abany Alama Light Light Light Light Light Light Light Light Light Coundes Atlanta Gas Light Macon Atlanta Gas Light Macon Mattion Atlanta Gas Light Macon Mattion Atlanta Gas Light Macon Mattion Atlanta Gas Light Macon Mattion Mattion Mattion	Networks Construction Construction Construction Advanta Gass Advanta Gass Advanta Gass Winder Construction Construction Advanta Gass Light Packing Advanta Gass Light Packing Construction Packing Construction Packing Construction Packing Construction Packing Construction Packing Construction Packing Construction Packing Construction Construction Packing Construction Packing Construction Construction Construction Packing Construction Co	Sylvania Sylvania Seatono Donaloonvalle Donaloonvalle Algorita Seatona Seatona Seatona Seatona Seatona Seatona Seatona Seatona Andenoonvalle Tablect Algorita Cas Light Cas Light Cas Li	Light Washer Robin Union
Appling Appling Abints can light Abints can Abints Can	Calhoon Edison Cardina Statustication Light Cardina Statustication Cardina Atlanta Gas Light Cardina C	Add Context Context Light Context	Repette Adams Gas Light Flegd Adams Gas Adams Gas Light Data Data Data Data Data Data Data Da	Adjanta Gas Light Harriso Light Harriso Harriso Henry Utilies West Annet Heart Heart Adjanta Gas Light Adjanta Gas Light Henry Adjanta Gas Light Henry Adjanta Gas Light Henry Adjanta Gas Light Henry Adjanta Gas Light Henry Adjanta Gas Light Douglas Otto Barrorero Southern Com- pany Adjanta Gas Light Douglas Otto Southern Com- pany Adjanta Gas Light Barrorero Southern Com- pany Adjanta Gas Light Com Southern Com- Southern	Alerta Gas Light Light Light Light Light Light Light Light Light Light Condes Atlanta Gas Light Machine Atlanta Gas Light Machine Atlanta Gas Light Machine Atlanta Gas Light Machine Atlanta Gas Light Machine Atlanta Gas Light Machine Atlanta Gas Light Machine Atlanta Gas Light Machine Atlanta Gas Light Machine Machin	Networks Analysis Lenth Coving Correle Coving Coving Coving Coving Coving Coving Analysis	Sykamia Sykamia Seatonole Donaloonvalle Spaking Albana Laa Ingrit Stocha Sumpto Inchand Inchand Inc	Definition of the second
Appling Appling Skints aas light Skints aas skints aas skints Saker Sak	Calhoun Edison Addien Staanstoon Carolie Staanstoon Caroli Adapta Uath Charlon Adapta das Laft Charlon Adapta das Laft Charlon Adapta das Laft Charlon Adapta das Laft Charlon Adapta das Laft Charlon Adapta das Laft Charlon Adapta das Laft Charlon Adapta das Laft Charlon Adapta das Laft Charlon Adapta das Laft Charlon	Add Coversor Light Grantwise Light Grantwise Light Company	Repette Light Fleget Samtewile Cortea Cortea Samtewile Co	Adjanta Gas Light Harriso Hari	Solarity Dunned Solarity Dunned Lee Abany Adams Gas Light Light Light Connects Connects Adams Gas Light Adams Gas Light Adams Gas Light Macon Light Macon Light Adams Connects Connects Macon Light Adams Connects Macon Light Adams Connects Macon Light Adams Connects Light Adams Connects Light Light Adams Connects Light Adams Connects Light Adams Connects Light Adams Connects Light Adams Connects Light	Nexton Reserved Social Lende Covergion Activity of the Activity of the Market Market Covergion Activity of the Activity of the	Sylvania Sylvania Seatonole Donaloonvalle Seatonole Donaloonvalle Seatonole	 Union * Union *
spaling spaling statuts as spatial statuts as sales statuts as sales sales statuts as sales statuts as sales	Calhoun Edison Cardina Statisticas Light Cardina Statisticas Light Cardina Car	Add Constantial Gase Light Grantinal Gase Light Company Comp	Repette Adusto Gas Light Repet Adusto Adusto Data Data Data Data Data Data Data Da	Adjanta Gas Light Light Light Light Light Light Social Social Harts Hart	Alerta Gas Light Light Light Light Light Light Light Light Light Light Condes Atlanta Gas Light Machine Atlanta Gas Light Machine Atlanta Gas Light Machine Atlanta Gas Light Machine Atlanta Gas Light Machine Atlanta Gas Light Machine Atlanta Gas Light Machine Atlanta Gas Light Machine Atlanta Gas Light Machine Machin	Networks Networks Least Coving for Social Circle Coving for Social Circle Association As	Sylvania Sylvania Searchore Donaloonvalle Donaloonvalle Searchore Richard Stochard S	 Union
spaling spaling statuts (as spatial statuts) statuts s	Calhour Edison Agenter Staanstoon Carnel Staanstoon Carnel Adants Gas Laft Carling Car	Add Covers Covers Light Grantwise Light Company Co	Repette Adulta Gas Light Adulta Gas Adulta Gas Adulta Gas Data Data Data Data Data Data Data Da	Addenta Gas Light Addenty Utilities West Note Harts West Note Harts Method Harts Har	Alerta Gas Light Lengt Alerty Alerty Alerta Gas Light Lengt Alerta Gas Light Alerta Gas Light Motion Alerta Gas Light Mation Mati	Necessary Sector Sector Sector Attanta Gas Covered Attanta Gas Covered Attanta Gas Unit Packing Attanta Gas Unit Attanta Gas Unit Packing Attanta Gas Unit Packing Attanta Gas Unit Packing Attanta Gas Unit Attanta Gas Unit Packing Attanta Gas Unit Attanta Gas Unit Attanta Gas Unit Attanta Gas Unit Attanta Gas Unit Attanta Gas Unit Attanta Gas Unit Attanta Gas Unit Attanta Gas Hankin Attanta Attanta Gas Hankin Attanta Attanta Gas Hankin Attantanta Attanta Attanta Attanta Attanta Attant	Sylvamia Sylvamia Selvamia Donabornulle Scolution Stocha S	 Union
spaling spaling statuts (as spatial statuts) statuts s	Calhoun Edison Canden Stanston Stanston Cardier Stanston Light Cardier Stanston Light Cardier Stanston Cardier Stanston Cardier Stanston Cardier Stanston Cardier Card	Add Covers Covers Light Grantwise Light Company Converse Light Converse Conv	Repette Light Fleget Sammerville Certexille Sammerville Repet Sammerville Repet Sammerville Repet Sammerville Certexille Sammerville Certexille Sammerville Certexille Sammerville Certexille Sammerville Certexille Sammerville Categorie Contains Co	Addenta Gas Light Addenty Utilities West Note Harts West Note Harts Method Harts Har	Advanta Joseffy Deened Lee Advanty Advanta Gas Light Lincelle Lingt Lincelle Lingt Lincelle Lingt Lincelle Lingt Light Advanta Gas Light Light Advanta Gas Light Advanta Gas Light Machine Cas Light Machine Cas Light Machine Machine Cas Machine Cas Machin	Networking Construction Cons	Sylvamia Sylvamia Selvamia Donabornulle Statestoon Selvamia Selvamia Selvamia Selvamia Selvamia Selvamia Selvamia Selvamia Selvamia Selvamia Selvamia Andenconville Selvamia Andenconvi	 Johanner Rabur Union Address Gase Composition Address Composition <l< td=""></l<>
poling spoling spoling spoling teknological salet sale	Calhoon Caso	Add Covers Covers Construction Construct	Repette Light Fleget Sammerville Certexille Sammerville Repet Sammerville Repet Sammerville Repet Sammerville Certexille Sammerville Certexille Sammerville Certexille Sammerville Certexille Sammerville Certexille Sammerville Categorie Contains Co	Addenta Gas Light Hangboosa Herry Utilities West Note Harts Network Harts Network Harts Network Harts Network Harts Network Harts Network Harts Network Harts Network Harts Hart	Alerta Gas Light Control Powned Light Light Light Light Light Light Control Atlanta Gas Light Matterna Gas L	Nexton Research Scientific Covingion Covingion Activitic Market Market Covingion Covin	Sylvania Sylvania Seatonole Donaloonvalle Seatonole Donaloonvalle Seatonole Seatonole Seatonole Seatonole Seatonole Seatonole Seatonole Adapta Gas Light Andrenouville Adapta Gas Light Tablot Adapta Gas Light Tablot Cas Light Tablot Adapta Gas Light Tablot Adapta Gas Light Tablot Adapta Gas Light Tablot Adapta Gas Light Tablot Adapta Gas Light Tablot Adapta Gas Light Tablot Cas Light Tablot Cas Light Cas	 Johanner Rabur Johanner Rabur Union Adapted Ad
poling poling sight skinsan kkinsan kkinsan kkinsan kake skinsan skins	Calhoun Edison Cander Stanston Statisticas Light Candier Statisticas Light Candie Statisticas Light Candie Statisticas Light Candie Statisticas Light Candie Statisticas Light Candie Statisticas Light Candie Statisticas Light Candie	Add Constantion Constantion Company Company Company Company Constantion Con	Repette Adams Gas Lipit Person Adams Gas Adams Gas Sennierwille Adams Gas Jeff Roscoa Giller Canco Gas Lipit Canco Cas Lipit Canco Cas Cas Cas Cas Cas Cas Cas Cas Cas Cas	Addata Gas Light Addata Gas Light Addata Gas Metry Utilities West Note Rest	Advanta Joseffy Deened Lee Advanty Advanta Gas Light Lincelle Lingt Lincelle Lingt Lincelle Lingt Lingt Advanta Gas Light Advanta Gas Light Advanta Gas Light Advanta Gas Light Machine Cas Advanta Gas Light Machine Cas Medica Cas Light Machine Cas Light Machine Machine Cas Light Machine Cas Light Machine Machine Cas Light Machine	Networks Least Least Least Least Least Least Activities Ac	Sylvania Sylvania Seattone Donabornelle Statestone Statestone Statestone Statestone Statestone Statestone Statestone Statestone Statestone Adaption Statestone Adaption Statestone Adaption Statestone Adaption Adaption Statestone Adaption	 Johanner Rabur Union Address Gase Composition Address Composition <l< td=""></l<>
poling spoling spoling spoling teknological salet sale	Calhoon Caso	Add Constantial Case Light Constantial Case Constantial Case Constantial Case Constantial Case Constantial Case Light Constantial Case Light Decease Constantial Case Light Decease Constantial Case Light Decease Constantial Case Light Decease Constantial Case Light Decease Constantial Case Light Decease Constantial Const Constantial Constantial Const Const Constantial Const Constantial Const Constantial Const Co	Repette Adams Gas Lipit Person Adams Gas Adams Gas Sennierwille Adams Gas Jeff Roscoa Giller Canco Gas Lipit Canco Cas Lipit Canco Cas Cas Cas Cas Cas Cas Cas Cas Cas Cas	Addata Gas Light Addata Gas Light Addata Gas Metry Utilities West Note Rest	Alerta Gas Light Control Powned Light Light Light Light Light Light Control Atlanta Gas Light Matterna Gas L	Networks Construction Constr	Sylvamia Sylvamia Searchore Donabornelle Scaling Algen Stantikow Stantikow Stantikow Stantikow Stantikow Stantikow Stantikow Stantikow Anderbornelle Algen Algen Algen Stantikow	 Junion * Junion *<
speling speling sight ktkinson ktkinson bilden bild	Calhoen Edition Addien Statistico	Add Covers C	Repette Light Fleget Sammerville Sammerville Sammerville Repet Light Cetta sile Sammerville Repet Light Cetta sile Sammerville Cetta sile Sammerville Cetta sile Sammerville Cetta sile Sammerville Cetta sile Sammerville Cetta sile Sammerville Cetta sile Sammerville Cetta sile Sammerville Cetta sile Sammerville Cetta sile Cetta sile C	Addata Gas Light Addata Gas Light Addata Gas Metry Utilities West Note Rest	Stanty Dunned Stanty Dunned Ee Abany Actions Gas Light Light Constant Actions Light Actions Constant Actions Light Actions Actions Constant Actions Light Actions Actions Light Actions Constant Actions Light Actions Actions Hold Actions Light Actions Action	Necessary Constraints Attached Sast Constraints Attached Sast Attached Sast	Sylvania Sylvania Seattone Donabornelle Statestone Statestone Statestone Statestone Statestone Statestone Statestone Statestone Statestone Adaption Statestone Adaption Statestone Adaption Statestone Adaption Adaption Statestone Adaption	Jumps Rabinstore

Circulation: 24,162

PROCLAMATIONS-2019

Georgia 811 awarded these UCC's with **sponsored lunches**. They either proclaimed April - SAFE DIGGING MONTH or Proclaimed AUGUST 11th SAFE DIGGING DAY– **37 TOTAL and 10 FREE LUNCHES**

BARROW - COWETA- CHEROKEE - DOUGLAS - FULTON- FAYETTE- JACK-SON -MORGAN/JASPER-GREENE - NEWTON -PAULDING- WALTON



GEORGIA FORESTRY COMMISSION



CHEROKEE COUNTY FIRE DEPARTMENT



CITY OF SOUTH FULTON